ROTARIANS AGAINST MALARIA



LONG LASTING INSECTICIDAL NET DISTRIBUTION REPORT

EAST SEPIK PROVINCE Angoram, Maprik, Wewak and Yanogoro Saussi Districts

Carried Out In Conjunction With The Provincial And District Government Health Services And The Church Health Services Of East Sepik Province

With Support From Against Malaria Foundation and Global Fund





Table of Contents

Executive Su	mmary	3
Background .		4
Schedule		6
Methodology		7
Results		11
Conclusions		13
Acknowledge	ments	14
Appendix On	e – History Of LLIN Distribution In PNG	16
Appendix Tw	o – Malaria In East Sepik Compared With Other Provinces	19
Appendix Th	ee - Malaria By Altitude	21
Appendix Fo	ur – Other Photographs	22
Appendix Fiv	e - Map Of East Sepik Showing Census Points Of 2000 Census	3 24
Annex One Annex Two Annex Three Annex Four	Detailed Distribution Data For Angoram District Detailed Distribution Data For Maprik District Detailed Distribution Data For Wewak District Detailed Distribution Data For Yangoru Saussi District	

Executive Summary

East Sepik is a province situated on the north coast of the mainland of PNG. Most of the province lies within the river basin of the Sepik River. The northern part of the province in mainly accessible by road, but the southern part is generally only accessible by boat (See Appendix Three and Four). Most of the province is at low altitude with high mountains on the southern border with Enga Province and low-lying hills along the coast.

A survey and distribution of Long Lasting Insecticidal Nets (LLINs) to family level was carried out in East Sepik Province between 5 November 2017 and 7 March 2018 in the four districts of Angoram, Maprik, Wewak and Yangoru Saussi. Maprik, Wewak and Yangoru Saussi are mainly accessible by road while most of Angoram District can only be reached by boat.

Table One shows the estimated population and actual population found in each district together with the number of LLINs distributed in each district. In total, 201,853 LLINs were distributed to a population of 410,558 people. This resulted in distribution of 49.2 nets for every 100 people in the province.

TABLE ONE – Population And Nets Distributed In 2017

District	Census Population 2000	Population Surveyed 2014	Population Surveyed 2017	House Holds Surveyed 2017	Nets Issued 2017
Angoram	68,796	119,600	133,238	21,830	64,921
Maprik	57,806	83,303	91,170	18,269	45,015
Wewak	63,965	97,298	112,395	19,164	54,968
Yangoru	47,809	67,943	73,755	14,945	36,949
Totals	238,376	368,144	410,558	74,208	201,853

A further 456 LLINs were donated to health centres as nets were surplus to requirement and in most cases could not be easily returned to a central location. These nets would be used by pregnant mothers and for hospital beds where needed.

The overall operational cost of the programme was 770,427.46 Kina (Approximately US\$237,054) resulting in a cost of about 3.82 Kina or US\$1.18 per net delivered which was about 19% over the anticipated overall budget. There were overspends in all categories but one aspect caused the greatest cost which is unbudgeted that it was necessary to get full security on the containers of nets as it was estimated that there was a big security risk and good chance that the containers would have been broken into if they had not been protected by a Security company. This cost alone added another 9% to the budget.

The distribution went very well in East Sepik except that the rivers were dry in Angoram in December which made access to remote villages very difficult. This was one of the reasons why operations in Angoram were delayed until after the New Year. Otherwise the distribution programme was carried out without any real difficulties apart from the usual poor infrastructure and bad weather.

Feedback from partners and communities suggest they were happy with the methodology used as the process appeared transparent to all concerned. However, as always, there were a few families who complained that they did not receive enough nets but for the most part it is believed that this was a result of families not fully understanding the allocation system used.

This distribution of LLINs was kindly funded through a donation of nets from the Against Malaria Foundation (AMF) with all delivery costs of distribution were covered by Global Fund (GF). Without these two donors, the delivery of nets into East Sepik would not have been possible.

The history of LLIN distribution in PNG and East Sepik Province is discussed in Appendix One and the malaria situation and stratification of malaria in East Sepik is discussed in Appendix Two and Appendix Three.



Fig.1 – Initial Meetings With Provincial Malaria Supervisor In Wewak

Background

Rotarians Against Malaria (RAM) is a nationally based organisation which was formed in 1997 by the Port Moresby Rotary Club in recognition of the tremendous burden that malaria imposes on the people of PNG.

RAM has an organizational mandate to work in malaria control and the distribution of LLINs in Papua New Guinea and has been working for many years with the National Department of Health (NDOH) and other partners including multilateral and bilateral agencies such as UNICEF and WHO (World Health Organisation), NGOs and church groups. (See Appendix One for full history of LLIN Distribution)



Fig.2 Training in Kabuku

Since 2010, RAM has been coordinating the distribution of nets to all districts and provinces on a three-year recurrent cycle. This effectively means that RAM visits every village in PNG every three years. RAM is funded by the Global Fund and since 2017 also from Against Malaria Foundation which supplied PNG with all its nets. The Global Fund resources are used for LLIN distribution costs and other relevant administration costs.

Generally, LLINs have been distributed to household level throughout the country but when shortage of funds occurred, different strategies of distribution have been used.

PNG can be roughly divided into five epidemiological zones.

- a) Areas which lie above 2000m in altitude will no longer receive LLINs as malaria transmission is not considered possible at these altitudes.
- b) Low lying areas of the country up to 1200m which have stable malaria endemicity and often have poor access to health will continue to have household distributions.
- c) Areas from 1200 to 1600m which are generally considered to be of low transmission potential but may be epidemic at times due to poor immunity and changing weather conditions. LLIN distribution will continue in these settings.
- d) Highlands regions between 1600 to 2000m in altitude such as Mount Hagen which have low malaria endemicity and generally has easy access to health services. These are low priority areas during funding constraints. However, RAM is trying to find additional funds to cover these areas
- e) In urban and peri-urban areas such as Port Moresby which are low lying areas with easy access to health, nets will not be distributed when funds are not sufficient. Nets will be supplied to these areas through the private sector.

As a result of this stratification and when funds had been reduced such as the end of 2014, areas above 2000m no longer received nets and areas from 1600 to 2000m only received under five campaigns in 2015 and 2016. However, due to the LLIN donation of Against Malaria Foundation (AMF) in 2017, all areas are now receiving household distribution of nets again except those areas above 2000m, and some urban areas such as NCD, Goroka, Mount Hagen and Mendi.

Only a few scattered villages of East Sepik lie above 2000m, therefore in 2017, for practical reasons, all areas in all districts were included for LLIN household distribution at a rate of approximately one nets for every two people.

One of the conditions of the AMF donation is that RAM would strengthen the way in which surveys are carried out. These new innovative processes are described in the Methodology Section. These methodologies now being carried out since the beginning of 2017. The major change to the survey methodology suggested by AMF is that previously a village meeting was called after a survey was carried out where names of family members were read out to ensure that all households had been surveyed. Instead of this process, a summary of every village surveyed is posted for 24 hours in a public place so that villages can ensure that all their family members have been included in the survey. As a further verification, RAM and local health staff team members carry out random house surveys of 6% of households in every village to ensure that the survey process has been carried out correctly.



Fig.3 - Training of Volunteers in Jangit

For household LLIN distributions, regardless of where they are carried out, must include a survey and a distribution phase though implementation methods may vary considerably depending on specific circumstances. RAM's approach has been to concentrate on quality distribution and continue to develop methodologies that ensure all recipients in an area actually receive nets and that this can be reported accurately.

The other major change to the original PNG programme of 2004 to 2009 carried out by the NDOH is that nets are allocated to families on a needs basis rather than simply the number of people in the family. Analysis of National Capital District (NCD) LLIN distribution data has shown that this gives a ratio of nets needed to be about 47 for every 100 people. In the previous LLINs distribution of Round Three in 2006 to 2010, nets were allocated at a rate of one net to every 2.5 people. With the programme only receiving 80% of national needs, and most provinces distributing for example two nets to families of three, in practically every province, nets ran out before the end of the distribution. The RAM programme makes all attempts to assure that this does not happen by collecting all population information first and then allocating the nets based on needs as well as availability of nets to ensure that all families receive nets throughout any given province. The only scenario where survey and net distribution may be simultaneous is in very remote locations where it is not practical to return a second time. This is particularly the case in remote villages which can only be reached by boat and it is costly and impractical to return to the villages for a second time.

In terms of coordination, RAM officers are allocated to specific LLGs or health centres where they coordinate the programme together with local health staff. In this capacity, RAM officers act as facilitators in terms of technical guidance to district health teams in each LLG as well as acting as financial officers and assuring quality control of activities taking place.

Schedule

This distribution took place in the eighth year in which RAM has been involved in the distribution of nets with Provincial Health Authorities in PNG. Survey and distributions were carried out as per the table below. The programme started in Mapril and Yangoru Saussi which are mostly accessible by road and then expanded into Wewak at the beginning of December. However, it was not possible to complete Wewak before the end of the year so operations in Wewak and then Angoram were completed after the New Year break. Most of Angoram is only accessible by boat.

<u>TABLE TWO</u> **General Timetable Of Activities In East Sepik**

	Surv	еу	Distril	oution
District	Start	Finish	Start	Finish
Angoram	03.02.18	01.03.18	12.02.18	07.03.18
Maprik	07.11.17	29.11.17	01.12.17	08.12.17
Wewak	01.12.17	31.01.18	01.12.17	03.03.18
Yangoru Saussi	05.11.17	27.11.18	13.11.17	09.12.17

Methodology

Prior to planning and implementation, a master list of all villages of East Sepik was drawn up using data from the 2000 Census and the last RAM survey of 2014. Villages in the list were organised by LLG and Ward. In this master list, the estimated population for 2017 for each village is recorded in two ways, first estimated population figures from the 2000 Census and the estimated annual growth rate for East Sepik and then by taking the population surveyed in 2014 and applying the annual growth rate to each village.

In all areas, Health Centres form the hub from which distribution takes place to the respective villages in each health centre's catchment area. Therefore, with the planning data at hand, the project manager of RAM works together with the Provincial Health Office to allocate every village to its nearest health centre (government or Church Based) and outlines how each village is reached from each health centre. From this it is possible to create a budget, estimate how many nets are needed to be sent to each health centre and work out any other logistic considerations such as use of airplanes or boats to deliver nets to some remote areas.

Once all logistical needs are calculated and nets delivered to the province or district, a RAM team will travel to the province. Once there in the province, RAM officers are allocated to work with each health centre which becomes the centre of operations for that area.

With the arrival of RAM officers, each health facility identifies health staff members or non-health volunteers to be involved with the programme. If local health staff are selected then they are referred as District Health Team (DHT) but if a non-health staff is selected then s/he is termed as a Team Leader. Both DHTs and Team Leaders are responsible for the survey and distribution of nets. Each DHT and Team Leader work only in the area in which the health facility is based.

Before any activities take place, RAM officers are expected to work with health staff and other team leaders to make detailed plans (micro-planning) of their activities for training, survey, verification and distribution of nets. This process involves- making maps of the area, deciding how many teams are needed, and then making detailed work plans for each of the team members. This process also involves verifying that no villages have been left out of the census list and that the whole area is covered.

Also prior to field activities in any given LLG or health centre, a social awareness campaign is carried out in all villages informing villagers of the upcoming survey and distribution. This is also used as an opportunity for RAM officers to become familiar with each area. During this process, key malaria messages are also discussed with villagers such as the need to use LLINs every night.

During the social awareness campaign, a one-day training meeting is normally held at each health facility for all DHT members in that area who jointly carry out the micro-planning

exercise. These training and micro-planning sessions as well as all other activities associated with the programme are coordinated by RAM project officers together with health counterparts at provincial and district levels. RAM officers also have the responsibility to ensure the LLINs operation kept in line with the original budget.

Survey

The survey was carried out in the following way.

- 1) When arriving at a village and before starting the census process, a meeting is held with village elders explaining the process.
- 2) If village elders have an up to date list of all village occupants, the team would use this list to compile a census.
- 3) Where a village is small, e.g. less than 30 families, team members may carry out the census by themselves.
- 4) Where villages were large, village volunteers were identified with the assistance of the village chiefs, elders, health staff and councillors. One volunteer was chosen for each group of about 50 families with volunteers chosen by natural divisions in the village e.g. clans where one volunteer would make a list of only one clan. These volunteers were trained to carry out the survey by actually surveying houses with the team leaders supervising and assessing the recording. Once the team leader was confident that the volunteers knew the survey methodology, they were left to continue with the household survey with survey teams returning within an agreed period to verify the work of the survey volunteers, collect survey books and also to pay the survey volunteer if the work has been carried out correctly. The training of volunteers may occur in groups or individually depending on access to the village and its proximity to other villages.
- 5) For each household surveyed, all family members who normally reside at the household for a minimum of nine months were recorded by Name, Age, Sex and Relationship to head of household. All names and other information was recorded in the survey book with one survey form being used for each household.
- 6) After surveying a household, a white copy of the census form was given to the head of household or most senior person present in the household.
- 7) Where a whole household was absent, information was taken from the neighbours and the white survey form left with them.
- 8) In all cases, after the census/list was finished, all the information about the households and number of household members is entered into a summary sheet. This list is then hung in a public place where all villages can verify that the right number of family members for each household has been recorded and that all families have been included in the survey. After the list has been in a public place for 24 hours, then the volunteer requests for the RAM officer and or DHT to visit the village.
- 9) RAM officers and DHTs must visit three households randomly from each survey book (6%) and verify that the survey has been carried out correctly. Only when this has been done, then the volunteer can be paid.
- 10) If a village was surveyed by more than one volunteer, then volunteers were asked to work together so that lists can be hung together and the village volunteers can be verified at the same time. This process also ensures that households do not appear on more than one list. After this process, both the volunteers and the village elders sign a form to verify that this was done.
- 11) All village volunteers received a standard payment of 20 kina a day. Experience has shown that volunteers can usually only survey about 30 families a day, so for the most part, they would receive up to two days allowance to complete a survey book.
- 12) All volunteers were also given a small training manual. Contained in this training manual are key health education messages about malaria which volunteers are expected to discuss with households. This perhaps is the only project in PNG that is able to reach down to potentially every household in the country.



Fig.4 Distributions In Kambuku

To aid with the survey, the master plan with names of all census units in all the wards in the district had been printed out and given to all the DHTs and team leaders. This document also provides the projected population per census unit as well as other information which might be useful to the area concerned.

After collecting survey data from each village, the information is immediately compared with the data on the master sheet. Where the surveyed population is very different from the projected population, the project staff make enquiries into the reasons for these discrepancies.

Following the survey, all data was entered into a computer where possible or entered into a master sheet of the area concerned. For each village, nets were allocated to each family on a needs basis and this is also entered into the computer or master sheet. This process ensured that all villages received nets and that there would be no shortfalls.

The needs basis in PNG is based on the assumption that children under the age of six sleep with their parents, after which boys and girls are grouped separately from their parents. Nets are also allocated based on the number of children in the house their ages, and whether there are other dependents living in the households such as grandparents. A full description of the allocation system can be obtained from RAM officers but suffice to say a family of four could receive between one to four nets depending on the sex and age of family members.

Nets are allocated to each LLG based on assumed populations of each LLG and it was important prior to the distribution to ensure that when allocations had been carried out to families and villages that there were enough nets available to cover each and every family.

Distribution

There was no official launch for the LLINs distribution. However, prior to distribution there was a social awareness phase where the project teams informed communities about the arrival of the distribution teams, especially those accessible by road.

The LLINs were then distributed to teams depending on the needs of each village. The LLINs were then distributed by village or wards depending on whether villages were close together.

In this latter case, a central location was identified in the ward and distribution of nets was carried out. In terms of distribution sites, villages were organised in different ways to make the flow of nets easy and effective. However, the actual organisation depended on each team and the structure of the various groups receiving nets.

All net packaging was opened at distribution site with a district code printed on each net e.g. ES17 for East Sepik 2017. This code is added to identify nets to assist in future monitoring exercises as well as discouraging householders from selling the nets on the open market.

Some examples of the process used to control the crowd includes;

- Arranging the people according to the serial numbers in the survey books e.g. 72001 -72050 and then calling the names and the serial numbers.
- Call the names of the owners of the households, collect the white copy and give the nets.
- Wait for everyone to come to the distribution site, collect all the white copies and sort the copies with the pink copies. Call the names on the white copies and give the nets.

Some of the following control methods were used.

- Everyone who presented with a white copy was given LLINs at the distribution site with LLINs only given to the owner of the house or a member of the house whose name is written on the back of the survey form.
- Those people who lost the white receipts were left to the end of each distribution, with nets
 only being issued if the name of the person collecting the nets was on the back of the pink
 copies.
- For those families who were absent at the time of distribution, their names were written in a form – MOSQUITO NETS HELD IN TRUST BY VILLAGE CHIEFS FORM and the nets allocated to missing families were given to chiefs or any person entrusted by the community with the forms for these families to collect their LLINs later.
- Householders are now being asked to make a thumb print as proof of delivery of nets to a
 household. The Global Fund had formally asked that householders should sign for delivery
 of nets. This was considered problematic as many householders are illiterate and even
 where householders can write, this process takes a long time in what is often a very chaotic
 and charged environment where speed is of the essence.

It should also be noted, that due to the very remote locations found in some LLGs of the province, surveys and distributions took place at more or less the same time.. This is particularly true for mountainous villages or small islands which might take several hours or days to reach. In these instances, estimations based on the 2000 Census data and local knowledge to pre-allocate nets to these areas. Teams were then dispatched to these areas with nets. On arrival in these remote places, surveys took place followed by immediate distribution of nets based on the survey results.

Other details

In the case of East Sepik Province, all LLINs were delivered to Lae by ship from Vietnam (via Singapore) in eleven containers where they were custom cleared. These containers were temporarily stored in Lae before being transported by road to Wewak where they were stored at the Provincial Malaria Office and the Provincial Administrators Office. Normally these containers would be stored in the Wewak Hospital which is secure, but as RAM was forced to store the containers elsewhere in less secure locations, it was necessary to employ a security company.

Results

The programme surveyed a total of 410,558 people in the four districts to which were distributed 201,853 LLINs. This resulted in distribution of 49.2 nets for every 100 people in the province. Table Three shows the distribution by district while Table Four shows the distribution by LLG.

<u>TABLE THREE</u>
<u>Nets Distributed At District Level In East Sepik</u>

District	Census Population 2000	Population Surveyed 2014	Population Surveyed 2017	House Holds Surveyed 2017	Nets Issued 2017	Growth Rate Against 2014 Survey	Growth Rate Against 2000 Survey	Nets Distributed Per 100 People
Angoram	68,796	119,600	133,238	21,830	64,921	3.67	3.96	48.7
Maprik	57,806	83,303	91,170	18,269	45,015	3.05	2.72	49.4
Wewak	63,965	97,298	112,395	19,164	54,968	4.93	3.37	48.9
Yangoru Saussi	47,809	67,943	73,755	14,945	36,949	2.77	2.58	50.1
Totals	238,376	368,144	410,558	74,208	201,853	3.70	3.25	49.2

TABLE FOUR
Nets Distributed At LLG Level In East Sepik

LLG	District	Population Surveyed 2014	Population Surveyed 2017	House Holds Surveyed	Nets Issued	Growth Rate Against 2014 Survey	Nets Per 100 People
Angoram Middle Sepik	Angoram	32,411	37,551	6,170	17,932	5.03	47.8
Kwarawari Rural	Angoram	16,238	17,965	2,623	8,805	3.43	49.0
Keram Rural	Angoram	29,121	33,485	5,222	16,314	4.76	48.7
Marienburg Rural	Angoram	27,709	29,392	4,970	14,324	1.98	48.7
Yuat Rural	Angoram	14,121	14,845	2,845	7,546	1.68	50.8
Albiges/Mablep Rural	Maprik	15,595	17,338	3,757	8,035	3.59	46.3
Mumbita/Muhian Rural	Maprik	20,718	22,453	4,369	11,274	2.72	50.2
Maprik/Wora Rural	Maprik	27,524	30,243	5,298	14,953	3.19	49.4
Yamil/Tamaui Rural	Maprik	19,466	21,136	4,845	10,753	2.78	50.9
Boikin/Dagua Rural	Wewak	22,511	23,241	4,583	11,462	1.07	49.3
Turubu Rural	Wewak	13,197	15,423	2,650	7,463	5.33	48.4
Wewak Island Rural	Wewak	12,345	13,257	2,315	6,483	2.40	48.9
Wewak Rural	Wewak	19,809	25,445	4,615	12,436	8.70	48.9
Wewak Urban	Wewak	29,436	35,029	5,001	17,124	5.97	48.9
East Yangoru Rural	Yangoru Saussi	20,703	22,464	4,223	10,839	2.76	48.3
Numbor Rural	Yangoru Saussi	16,480	17,235	3,700	8,963	1.50	52.0
Sausso Rural	Yangoru Saussi	13,159	14,353	3,011	7,109	2.94	49.5
West Yangoru Rural	Yangoru Saussi	17,601	19,703	4,011	10,038	3.83	50.9
Final		368,144	410,558	74,208	201,853	3.70	49.2

Both Table Three and Table Four show a great increase in the population. From 2011 to 2014, a growth rate of only 2.31 against the 3.7 recorded during this programme. The data also suggests an urban drift with very high growth rates recorded in and around Wewak. However,

growth rates for Wewak also suggest that perhaps there is also a population drift into the province from other provinces as well.

Referring to Table Five, it can be seen that a further 456 LLINs were donated to health centres as nets were surplus to requirement and in most cases could not be easily returned to a central location, particularly from health centres which could only be reached by boat. These nets would be used by pregnant mothers and for hospital beds, where needed.

TABLE FIVE
Nets Donated To Health Centres

District	LLG	НС	Donated
Angoram	Keram Rural	Kambot SHC	31
Angoram	Keram Rural	Kambuku HC	34
Angoram	Marienburg Rural	Marienburg HC	16
Angoram	Keram Rural	Jangit SHC	10
Maprik	Mumbita/Muhian Rural	Albinama SHC	36
Maprik	Mumbita/Muhian Rural	Brugam HC	50
Maprik	Mumbita/Muhian Rural	Ilahita SHC	40
Maprik	Yamil/Tamaui Rural	Kombikum HC	12
Maprik	Yamil/Tamaui Rural	Ulupu SHC	35
Wewak	Turubu Rural	Tumurau HC	75
Wewak	Turubu Rural	Koil HC	64
Wewak	Wewak Island Rural	Kairiru SHC	53
Final			456

TABLE SIX
Cost Of Programme In East Sepik

Cost Category	Budget	Actual	Variances	% Variance
Human Resources	K182,478.00	K213,597.51	-31,119.51	-17.0538
Fuel Cost	K74,594.00	K90,283.29	-15,689.29	-21.0329
Car Hire Cost	K239,400.00	K255,068.92	-15,668.92	-6.54508
Boat Hire Cost	K115,500.00	K122,960.00	-7,460.00	-6.45887
Stationeries/Supplies	K3,000.00	K2,572.71	427.29	85.757
5% Contingency	K32,011.95	K85,945.03	-53,933.08	-168.478
Total	K646,983.95	K770,427.46	-K123,443.51	-19.0798

Referring to Table Six, it can be seen that the overall operational cost of the programme was 770,427.46 Kina (Approximately US\$237,054) resulting in a cost of about 3.82 Kina or US\$1.18 per net delivered which was about 19% over the anticipated overall budget. There were overspends in all cost categories but additional security cost required in East Sepik was not anticipated thereby remained unbudgeted. y There was a big security risk and good chance that the containers would have been broken into if they had not been protected by a Security company. This cost alone added another 9% to the budget.

The project also looked at radio or cell telephone coverage in the different parts of East Sepik. Referring to Table Seven, the data suggests that in East Sepik, there is reasonable coverage of cell networks and radio networks throughout the province even in the remote parts of Angoram.

TABLE SEVEN Cell and Radio Coverage In East Sepik

District	House Holds Surveyed	Villages	Digicel	Bmobile	Houses with Radios	Villages with Radio Network
Angoram	21,830	287	120	27	3,590	231
Maprik	18,269	179	174	0	8,275	174
Wewak	19,164	316	227	78	7,706	256
Yangoru	14,945	183	182	0	2,758	181
Total	74,208	965	703	105	22,329	842





Fig.5 - Distributions In Marienburg

Conclusions

Overall it can be said that the East Sepik distribution was a success both in terms of results and joint coordination of the project by RAM field staff members together with provincial and district health staff and Catholics, Seventh Day Adventist (SDA) and South Sea Evangelical Church Health Services who have a presence in the province. Through this collaboration, the data suggests that all villages and practically all families in those villages received nets except those people who were having a tribal fight at the time of distribution.

The major achievement of the programme was also demonstrating that the new verification process introduced by RAM was practical and was generally accepted by health staff, communities and volunteers as the survey system is now more transparent. One result of this is that RAM officers generally received far less complaints at the time of this distribution than the previous distributions.

As with other provinces in the country where RAM has operated in over the last seven years, the methodologies used this time appeared practical and were openly welcomed by both villagers and implementers, particularly the practice of hanging up the list of names in the middle of the village following a survey: this allowed communities to feel that they were part of a transparent process. This is not to say that perhaps some extra people managed to slip into the books, but in general, it was felt that the system was fair and included practically everyone concerned. The use of the master lists also ensured that all villages were reached and accounted for.

The only issue that created some problems was there were volcanic of eruptions on the islands of Kadovar and Biem in early January 2018 before the teams returned to Wewak. There were

emergency responses and one possible consequence of this was that Wewak ran out of fuel which delayed operations in Wewak when the team arrive two weeks later.

The review of the data prior to the distribution was also important. This ensured that all villages and families received the correct numbers of nets. The 2000 Census Lists were very important to ensure that survey teams reached all villages: without the complete list of villages, it would be very difficult to make a detailed report.

The greatest complaint still received by communities was the number of nets they received. Even though the team explain the logic of how the allocation of nets is calculated, some families were expecting one net per person, others expected it to be based on a fixed allocation based on the number of people in the family, and yet others thought they would be given nets based on the number of nets they stated they already had. This highlights that a better system of explaining the allocation system needs to be developed. In general, unlike some previous districts covered by RAM, DHTs of East Sepik assisted in the allocation of the nets which meant they were in a better position to explain the distribution system on the ground. Nevertheless, despite all the difficulties involved, it would appear that the vast majority of community members accepted the outcome and there were no real problems encountered.



Fig.10 - Distributions In Bunam

Acknowledgements

On behalf of the Rotarians Against Malaria household distribution team who worked in Wewak, Maprik, Yanguru Saussia and Angoram Districts, we would like to sincerely acknowledge and thank the East Sepik Provincial Health Authority and all District Health Staff of the four districts for the excellent help and cooperation during the LLIN distribution programme.

In particular, we would like to thank at provincial level, Mr Albert Bunat (Former Provincial Health Advisor), Mr Brown Kum (Acting Director of Public Health), Mr Mark Mauludu (Chief Executive Officer), Mr Conrad Kambi (Provincial Disease Control Officer), Ms Appolonia Parihuasi (Provincial Malaria Officer), Mr Able Sumbuk (Provincial Health Promotion Officer), Mr John Mark (Provincial Admin Officer) and Mr Daniel Balingi (Health Inspector).

For the district staff, we would like to thank all those who tirelessly took part in the programme, but in particular we would like to mention the following people who were instrumental in the planning and implementation of the programme namely:

Wewak District

Name	Occupation/Position Title	Institution
Ms Winnie Sagiu	Environment Officer	Wewak LLG
Mr Allan Boyep	CHW	Koil Health Centre
Mr Melchior Wureng	Officer in Charge	Kairuru Health Centre
Mr Kelvin Jack	Officer In Charge	Passam Health Centre
Sr Philomina Mungu	Officer In Charge	Dagua Health Centre
Mr Hendry Takombo	Provincial Technical Officer	Wewak Urban Clinic
Sr Theresia Mugowen	Officer In Charge	Boiken Health Centre

Maprik district

Name	Occupation	Institution
Mr Raymond Pohonoum	District Health Manager	East Sepik Provincial Health
Mrs Josephine Bangi	Officer In charge	Albinama Health Centre
Mr Daniel Palaos	Officer In charge	Brugam Health Centre
Mr Matthew Wahabel	Officer In charge	Ihalita Health Centre
Mrs Matilda Isio	a/Officer In Charge	Kombikum Health Centre
Mr Peter Maku	Officer In charge	Roma Health Centre
Mr Eddie Yehrewani	Officer In charge	Ulupu Health Centre

Yanguru Saussia district

Name	Occupation	Institution
Mrs Glennis Wopmi	District Health Manager	East Sepik Provincial Health
Mr Anton Maniwo	Officer In charge	Yanguru Health Centre
Sr Miriam	Officer In charge	Sassoya Health Centre
Sr Zita	Officer In charge	Marinumbo Health Centre
Sr Margaret Sause	a/Officer In charge	Nasimingel Health Centre

Angoram district

Name	Occupation	Institution
Mr Godfrey Karum	District Health Manager	East Sepik Provincial Health
Mr Jeffery Kandu	Officer In charge	Angoram Health Centre
Mr Micheal	Officer In charge	Timbunke Health Centre
Mrs Brunhilda Tamara	Officer In charge	Kambot Health Centree
Mr Rapheal Banga	Officer In charge	Kambuku Health Centre
Mr Matthew Akimin	Officer In charge	Brunam Health Centre
Mrs Lynette Nawak	Officer In charge	Marienberg Health Centre
Mrs Marianne Okim	Officer In charge	Jangit Health Centre
Mr Monford Mambare	Officer In charge	Biwat Health Centre

RAM would like to acknowledge the support received from service providers like Puma Energy for supplying fuel for the operation, Hertz rent a car, Fly Hire cars and Riverest Hire cars for providing transport and sincere appreciation to the church run facilities under, Catholic, Seventh Day Adventist (SDA) and the South Sea Evangelical Health Services for allowing their staff to work with the RAM team.

Last but not the least, RAM would also like to extend our acknowledgement and appreciation to all the hard-working volunteers who also played a very important role in ensuring the distribution progressed well without any interferences from the general public.

Appendix One – History Of LLIN Distribution In PNG

The use of Insecticide Treated Nets (ITNs) started in PNG in 1985. The PNG Institute of Medical Research (IMR) conducted one of the first trials demonstrating the health impact of treating mosquito nets with insecticide. The study, done near East Sepik, showed a reduction of *P.falciparum* incidence and prevalence in children below five years of age sleeping under permethrin-treated nets. The protective effect of insecticide-treated nets (ITNs) was also confirmed in many other trials around the world. As a consequence of such findings, the national malaria control program in PNG started emphasizing the use of ITNs in 1989. However, no regular or large-scale distribution of ITNs was carried out at that time.

In the following years, coverage with mosquito nets and other control interventions remained patchy and low in many parts of PNG. It was during this period that Rotarians Against Malaria (RAM) was created from the Port Moresby Rotary Club in 1997. Using a donation of 150,000 treated nets given to them from the National Department of Health (originally from AusAid), RAM successfully ran a revolving fund of nets in which nets were sold at a price which allowed the proceeds to buy more nets. This they did successfully for many years distributing about 45,000 treated nets a year from 2000 to 2004.

Prior to 2004, most treated nets had to be re-treated every six months or a year which requires a lot of work and organisation. In early 2004 everything changed with the introduction of Long Lasting Insecticidal Nets (LLINs) which would last for 20 heavy duty washes and effectively no longer required to be treated again. This change in nets also coincided with the introduction of the Global Fund into PMG known as the Global Fund Round 3.

From 2005 to 2009 the malaria programme in PNG received and delivered about 2.3 million nets throughout the country at a rate of one net for every 2.5 people. The delivery of nets to village level was under the provincial health authorities and reached most parts of the country with Rotarians Against Malaria (RAM) being responsible in delivering the containers of nets to the provinces from Port Moresby and Lae where the nets arrived from overseas suppliers.

While the programme was very successful in some areas while it was not so successful in others. Problems included slow release of funds from central to provincial level, some provinces not following laid out technical guidelines resulting in some areas not been covered, and technical and financial reporting leaving a lot to be desired in many of the provinces. When further funds became available from the Global Fund Round Eight, it was decided that Rotarians Against Malaria (RAM) would take over the coordination of the LLIN distribution programme in PNG.

This change has resulted in RAM being responsible for the overall coordination of the LLIN distribution in the country particularly in the areas of quantification, procurement, r delivery and reporting.. However, the actual delivery of nets to village level is a collaboration between RAM, provincial health authorities and district health and health centre staff.

Fig.1 shows the distribution of nets to districts and provinces from 2006 to 2009 while Fig.2 shows the distribution of nets from 2010 to 2014 and Fig.3 shows the distribution from 2015 to 2017 which includes under five distributions in 2016 and 2017. Due to lack of funds Under Five distributions had been carried out only in areas above 1600m and in Port Moresby and Lae. This situation changed when support from Against Malaria Foundation was received.

Up until June 2017, a total of 8,223, 853 LLINs had been distributed under the coordination of RAM. Therefore, with the 2.5 million nets distributed from 2006 to 2009, this means that about 10.5 million nets have been delivered to household level in PNG since 2006. This is more than one net per every person in PNG. RAM has also distributed about another 1.2 million nets to health centres for distribution to pregnant women and for prisons and boarding schools.

It should also be noted that alongside developments related to treated mosquito nets, the first cases of chloroquine-resistant malaria were reported in 1976 (20). This progressed rapidly to widespread resistance of *P.falciparum*, and to a slightly lesser extent *P.vivax*, to chloroquine, amodiaquine and sulphadoxine-pyrimethamine (SP). In studies conducted between 2003 and 2005, even combination regimens of these drugs faced up to 29% resistance of *P. falciparum*². This situation together with Global Fund Round 8 *also* saw the introduction of arthemeter lumfantrine branded as Malawan and IPT (Intermittent Preventative Treatment) for antenatal women.

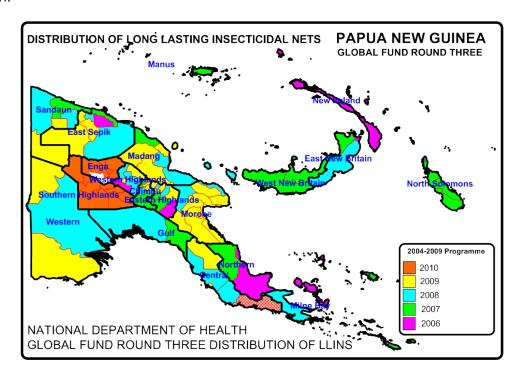


Fig. 1 Distribution Of Nets Under National Department Of Health From 2006 To 2010

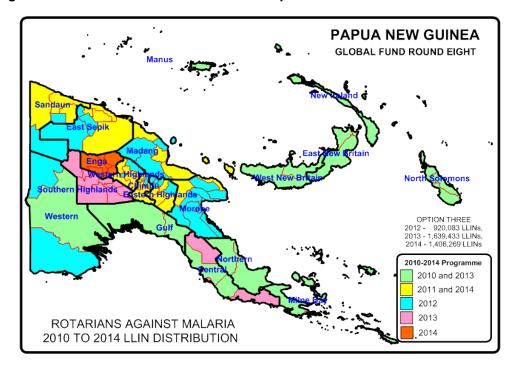


Fig.2 Distribution of LLIN Programme 2010 to 2014

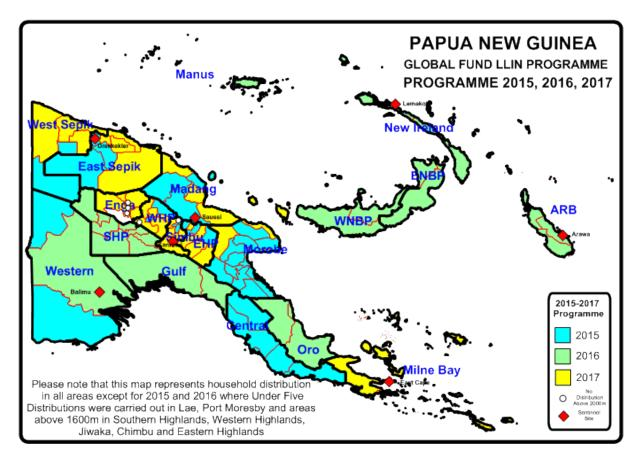


Fig.3 LLIN Distribution Programme 2015 to 2017

TABLE ONE - LLINs Delivered In PNG Under Coordination Of RAM From 2010

Period	Dates	Districts	Provinces	Nets Delivered
Phase One (2010-2011)	Nov 09 - Oct 11	50 Districts	18 Provinces	1,890,448
Year 3 (2012)	Nov 11 - Sep 12	27 Districts	10 Provinces	832,671
Year 4 (2013)	Oct 12 - Sep 13	28 Districts	12 Provinces	1,210,391
Year 5 (2014)	Oct 13 - Sep 14	23 Districts	11 Provinces	1,374,791
Year 5 (2014) No Cost Extension	Oct 14 - Dec 14	Okapa, Lufa, Madang, Angoram, Maprik, Yangoru Saussi, Wew ak, Aitape Lumi, Nuku and Vanimo Green	EHP, Madang, East Sepik and Sandaun	454,806
Year 6 (2015)		29 Districts	11 Provinces	932,822
Year 7 (2016)		27 Districts	13 Provinces	805,597
Year 8 (2017)	Jan - Mar 2017	Kokopo, Rabaul, Gazelle, Kimbe, Alotau, Samarai Nurua , Esa'ala, Kiriw ina Goodenough	East New Britain, West New Britain, Milne Bay	335,330
	Apr - Jun 2017	Kompiam, Wabag, Wapenamanda, Lagaip Porgera, Tambul Nebliya, Mul Bayer, Dei, Anglimp South Waghi and North Waghi	Enga, Western Highlands and Jiwaka	396,997
	Jul - Sep 2017	Chuave, Kerow agi, Karumui, Goroka, Okapa, Lufa, Henganofi and Obura Wonenara	Chimbu and Eastern Highlands	298,983
New Funding M	lodel			2,769,729
Round Eight				5,763,107
Overall Total Pl	hase One and Phase	Two And NFM		8,532,836

Appendix Two – Malaria In East Sepik Compared With Other Provinces

• Fig.1 shows the decrease of malaria from 2007 to 2015 in all provinces, Fig. 2 shows the actual malaria incidence in East Sepik compared with other provinces and Fig.3 shows annual malaria trends from 2012 to 2016. In East Sepik, it can be seen from Fig.1 that malaria decreased from 2007 to 2015 by 67% which is a similar reduction to other northern coastal areas of PNG. This is also reflected in Fig.2 which shows that the incidence of malaria in East Sepik is 108 per 1000 people which is similar to its coastal neighbour Madang but much lower than Sandaun. Fig. 3 shows that the trend of incidence of malaria in East Sepik since 2012 as compared with other provinces while Fig.4 shows the malaria incidence reported since 2000 against LLIN distributions. Both Fig.3 and Fig.4 show that malaria has generally reduced following LLIN distribution but there was a sharp rise of malaria in 2014 after which malaria started to reduce again following the distribution in 2015.

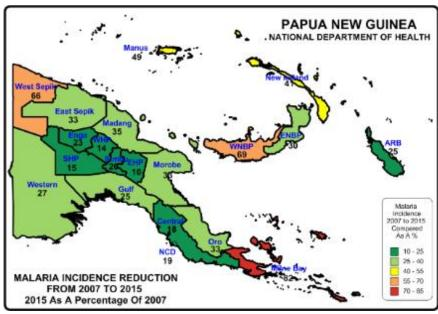


Fig.1 - Relative Reduction Of Malaria In Provinces Of PNG

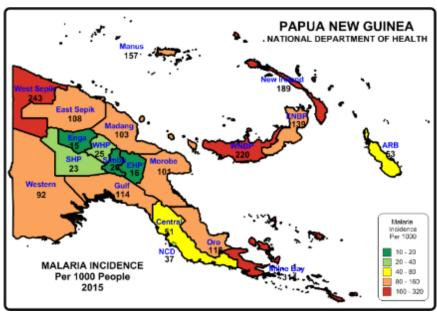


Fig.2 - Reported Malaria Incidence In 2015

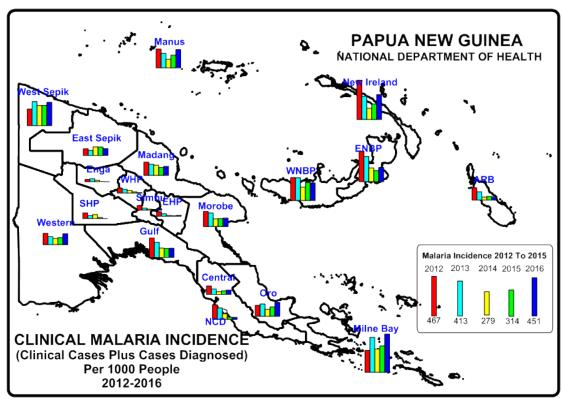


Fig. 3 - Reported Malaria Incidence In PNG From 2012 To 2016

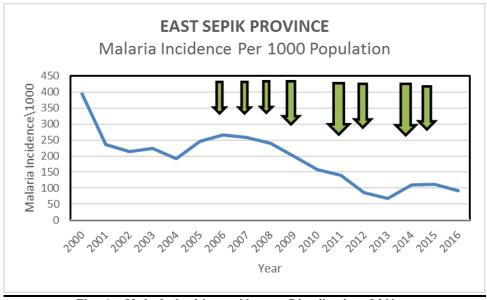


Fig. 4 - Malaria Incidence Versus Distribution Of Nets

(Green Arrows represent years of Household Distribution – Small Arrows show distributions in Yangoru Saussi in 2006, Wewak in 2007, Angoran 2008 and Ambunti Drekkier and Woser Gawi in 2009, 2012 and 2015. Large arrows show distributions in Angoram, Maprik, Wewak and Yangoru Saussi in 2011 and 2014).

Appendix Three - Malaria By Altitude

From Fig. 1 and data bases of village populations, it can also be calculated that about 95% of the population live below 400m and 99.8% of the population of East Sepik live below 1200m altitude where malaria can be considered highly endemic and stable. A further 0.2% in the zone between 1200-1600m which is considered malaria epidemic in nature. From the map below, it can be seen that the only people living at high altitude are those living in the mountains on the border with Enga Province.

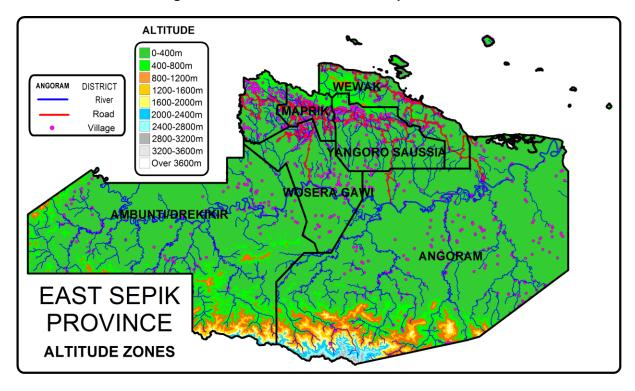


Fig.1 - Altitude Zones Of And East Sepik Province

Appendix Four – Other Photographs



Distribution In Jangit (Left) and Trekking In Kaningara (Right)



Canoes taking staff and nets to Bunam (Left) And Dinghy In Unloading Boat in Jangit (Right)



Difficulty With Navigating River Channels

OTHER PICTURES



Happy Customers In Bunam (Left) And Jangit (Right)

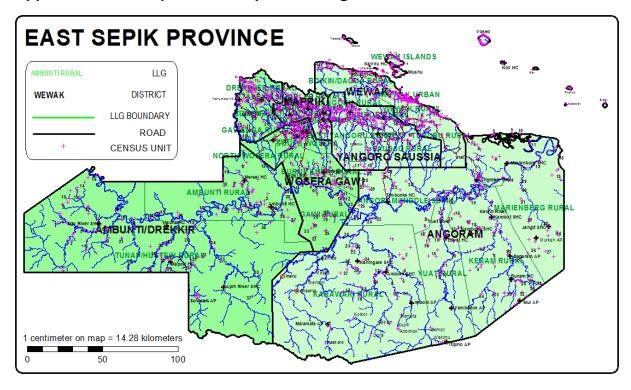


More Happy Customers In Jangit



Happy Customers In Kaningara

Appendix Five - Map Of East Sepik Showing Census Points Of 2000 Census



EAST SEPIK PROVINCE ANGORAM DISTRICT POPULATION 2017 LLIN REPORT SUMMARY SHEET

		PORT SUMMARY SHEET														
LLG	WARD) VILLAGE	Estimated 2017 Data Based On 2000 Census	Estimated 2017 Data Based On 2014 Data	Health Centre	Population Surveyed	House Holds Surveyed	Nets Issued	Date Of Distribution	Village	Digicel	Bmobile	Citifon	Houses With Radios	Radio Networks	Comment
	ORAM	MIDDLE SEPIK	132,214	132,214		133,238	21,830	64,921		287	120	27	0	3,590	231	
		IGRIWA	36,286 1,322	35,831 1,383		37,551 1,332	6,170 241	17,932 668		56 1	41 0	13 0	0	1,388 81	33	
	0117414	Changriwa	1,322	1,383	Timbunke HC	1,332	241	668	18.02.18	1	0	0	0	81	ast Sepik NI	Boat
2	MARA		1,607	1,426		1,353	319	675		1	0	0	0	40		
2	KAND	Maramba UANAM	1,607 1,119	1,426 1,146	Timbunke HC	1,353	319 227	675 603	19.02.18	1 2	0 2	0 0	0	40 66	ast Sepik NI	Boat
3	KAND	Kanduanum 1	494	569	Timbunke HC	1,306 525	77	233	25.02.18	1	1	0	0	19	ast Sepik NE	Boat
		Kanduanum 2	625	577	Timbunke HC	781	150	370	25.02.18	1	1	0	0	47	ast Sepik Ni	Boat
4	KRINJ	IAMBIN	521	612	· · · · · · · · · · · · · · · · · ·	694	85	337		1	1	0	0	45		
5	TAMB	Krinjambin	521 663	612 747	Timbunke HC	694 710	85 111	337 325	25.02.18	1	1 0	0 0	0 0	45 0	ast Sepik NI	Boat
	TAIVID	Tambari	663	747	Angoram Hos	710	111	325	27.02.18	1	0	0	0	0		Boat
6	AGRU		653	643		502	100	254		1	0	0	0	0		
7	YUAR	Agrumara MA	653 484	643 531	Angoram Hos	502 677	100 94	254 322	27.02.18	1	0	0	0	0		Boat
	TUAK	Yuarma	484	531	Angoram Hos	677	94	322	27.02.18	1	0	0	0	0		Boat
8	MUND	OOMUNDO	1,497	1,436	J	1,594	283	732		1	1	0	0	227		
		Mundomundo	1,497	1,436	Timbunke HC	1,594	283	732	21.02.18	1	1	0	0	227	ast Sepik NI	Boat
9	KAMB	Kambrindo	842 842	840 840	Angoram Hos	951 951	129 129	446 446	27.02.18	1	0	0	0	0		Boat
10	MOIM		1,695	1,596	Angoram nos	1,387	197	676	27.02.10	1	0	0	0	0		Doat
		Moim	1,695	1,596	Angoram Hos	1,387	197	676	26.02.18	1	0	0	0	0		Boat
11	PINAN		1,019	884	A · · ·	1,090	150	521	00.00.10	1	0	0	0	0		5
12	MAGE	Pinang ENDO 1	1,019 855	884 695	Angoram Hos	1,090 801	150 100	521 374	26.02.18	1 2	0	0 0	0	0 0		Boat
- 12	,	Magendo 1	463	695	Angoram Hos	385	50	180	26.02.18	1	0	0	0	0		Boat
		Magendo 2	392	0	Angoram Hos	416	50	194	26.02.18	1	0	0	0	0		Boat
13	MAGE	NDO 2	544 544	633	Angerem II-	669	117 117	330	26.02.18	1	0	0	0	0		Post
14	FX SF	Magendo 3/4 ERVICE CAMP	1,543	633 1,400	Angoram Hos	669 1,328	214	330 628	26.02.18	2	0 2	0 2	0	0 0		Boat
- 1-	LX OL	Ex Service Camp	630	430	Angoram Hos	361	55	168	24.02.18	1	1	1	0	0		Boat
		Langa Sait Sett	913	970	Angoram Hos	967	159	460	25.02.18	1	1	1	0	0		Boat
15	ANGO	DRAM VILAGE	1,022 575	1,258	A 1	1,322	168	612 309	05.00.40	2	2	2 1	0	0		Deed
		Angarom Village Kambrok	448	601 657	Angoram Hos Angoram Hos	695 627	83 85	309	25.02.18 24.02.18	1	1	1	0	0		Road Road
16	GAVIA	AN RESETT 1	1,758	1,953	g	1,905	288	886		1	1	1	0	0		
		Division One	1,758	1,953	Angoram Hos	1,905	288	886	21.02.18	1	1	1	0	0		Road
17	GAVIA	AN RESETT 2 Division Two	1,149 1,149	1,406 1,406	Angoram Hos	1,294 1,294	207 207	591 591	21.02.18	1	1	1	0	0		Road
18	GAVIA	AN RESETT 3	972	922	Angoraminos	968	150	456	21.02.10	1	1	1	0	0		Noau
		Division Three	972	922	Angoram Hos	968	150	456	23.02.18	1	1	1	0	0		Road
19	GAVIA	AN RESETT 4	669	931		1,074	186	514		1	1	1	0	0		
20	TAMB	Division 4 UNUM	669 1,697	931 2,098	Angoram Hos	1,074 2,146	186 339	514 1,018	23.02.18	1	1	0	0	0 63		Road
20	TAIVID	Tambunum	1,697	2,098	Timbunke HC	2,146	339	1,018	20.02.18	1	1	0	0	63	ast Sepik Ni	Boat
21	WOME		738	610		602	119	281		1	1	0	0	15		
00	TIME	Wombun	738	610	Timbunke HC	602	119	281	20.02.18	1	1	0	0	15	ast Sepik NE	Boat
22	TIMBU	Timbunke	2,239 2,239	1,814 1,814	Timbunke HC	1,805 1,805	324 324	850 850	24.02.18	1	1	0	0	201 201	ast Sepik NI	Boat
23	ANGR		527	475	Timbunic no	434	79	205	24.02.10	1	1	0	0	34	иот обристи	Doar
		Angriman	527	475	Timbunke HC	434	79	205	21.02.18	1	1	0	0	34	ast Sepik NI	Boat
24	MINDI	MBIT Mindimbit	767 767	720 720	Timbunke HC	671 671	133 133	323 323	21.02.18	1	1	0	0	40 40	ast Sepik NI	Boat
25	KAMIN		857	720 751	Timbunke no	698	145	339	21.02.10	1	1	0	0	48	ist sepik ivi	DUAL
		Kaminimbit	857	751	Timbunke HC	698	145	339	21.02.18	1	1	0	0	48	ast Sepik Ni	Boat
26	KARAI		730	638		601	129	329		1	1	0	0	27		
27	TIMBO	Kararau	730 594	638 590	Timbunke HC	601 566	129 109	329 294	22.02.18	1 2	1 2	0 0	0	27 69	ast Sepik NI	Boat
21	TIIVIDO	Timboli	367	376	Timbunke HC	374	75	196	21.02.18	1	1	0	0	45	ast Sepik Ni	Boat
		Mangijambut	227	214	Timbunke HC	192	34	98	21.02.18	1	1	0	0	24	st Sepik N	Boat
28	NINDII		500	367	Timbunka 110	352	50	164	21.02.18	1	1	0	0	16	act Conil. No	Doot
29	CHIKII	Nindikum NUMBU	500 440	367 420	Timbunke HC	352 329	50 68	164 159	∠1.U∠.18	1 2	1 2	0 0	0	16 7	ast Sepik NI	Boat
		Chikinumbu	244	290	Timbunke HC	217	42	107	21.02.18	1	1	0	0	4	st Sepik Ni	Road
	O	Marimbo	196	130	Timbunke HC	112	26	52	21.02.18	1	1	0	0	3	st Sepik N	Road
30	CHIME	BIAN Chimbian	719 382	681 344	Timbunke HC	622 335	98 48	305 158	23 02 40	2	1	0	0	19	act Sonik Ni	Road
		Warikum	336	344	Timbunke HC	335 287	50	158 147	23.02.18 23.02.18	1	1	0	0		ast Sepik NI ast Sepik NI	Road
31	SAUI		578	483		535	104	264		3	3	0	0	27		
		Saui	86	56	Timbunke HC	88	18	44	23.02.18	1	1	0	0	8	ast Sepik NI	Road
		Suimbo Namuk	286 206	275 151	Timbunke HC Timbunke HC	216 231	36 50	103 117	24.02.18 23.02.18	1	1	0	0	8 11	ast Sepik NE ast Sepik NE	Road Road
32	KINGA		317	271	TITIDUTING FIC	419	82	208	20.02.10	3	0	0	0	12	or Oobik M	Noau
		Kingaui	217	185	Timbunke HC	169	38	89	21.02.18	1	0	0	0	7	ast Sepik NI	Road
		Simange	100	86 NEW	Timbunke HC	101	18	45	21.02.18	1	0	0	0	2	st Sepik N	Road
33	KOIWI	Juwinimbu UT	1,193	NEW 1,768	Timbunke HC	149 2,561	26 333	74 1,1 75	21.02.18	1 5	0 5	0 0	0	3 219	ast Sepik NE	DO
		Kamangaui	346	404	Timbunke HC	419	79	211	21.02.18	1	1	0	0	36	st Sepik Ni	Road
		Koiwut	277	323	Timbunke HC	423	50	183	21.02.18	1	1	0	0	20	st Sepik NI	Road
		Korep Wenio	284 113	517 151	Timbunke HC Timbunke HC	1,015 297	107 47	451 143	21.02.18 21.02.18	1	1	0	0	80 33	ast Sepik NE ast Sepik NE	Road Road
		Mara	173	373	Timbunke HC	407	50	187	21.02.18	1	1	0	0	50	ist Sepik Ni ist Sepik Ni	Road
34	PAIME		475	792		1,020	166	455		2	2	0	0	132	Jopin M	
		Paimbit	321	419	Timbunke HC	529	87	240	21.02.18	1	1	0	0	57	st Sepik N	Road
	1	Sarapa	154 3,980	373 2,907	Timbunke HC	491	79 536	215	21.02.18	1	1	0	0	75	st Sepik Ni	Road
25	ANICO			7.907	•	3,233	526	1,613		6	5	5	0	0		
35	ANGO	DRAM URBAN Angarom			Angoram Hos	599	79	282	24.02 18	1	1	1	0	0		Road
35	ANGO	Angarom Angarom	1,230 1,532	375 1,438	Angoram Hos Angoram Hos	599 669	79 110	282 325	24.02.18 24.02.18	1	1	1	0	0		Road Road

LLG	WARD	VILLAGE	Estimated 2017 Data Based On 2000 Census	Estimated 2017 Data Based On 2014 Data	Health Centre	Population Surveyed	House Holds Surveyed	Nets Issued	Date Of Distribution	Village	Digicel	Bmobile	Citifon	Houses With Radios	Radio Networks	Comment
		Angartom Angoram Daka Compound / Yar	761 NEW	273 419	Angoram Hos Angoram Hos	1,280	206	673	24.02.18	1	1	1	0	0		Road Road
		Point Kunai	NEW	NEW	Angoram Hos	384	65	180	24.02.18	1	1	1	0	0		Road
		RI RURAL	19,088 227	17,951 255		17,965 198	2,623 36	8, 805 96		56	42 0	0	0	401 16	57	
		Masadanai	227	255	Amboin SHC	198	36	96		1	0	0	0	16	R. ESP	Boat
	KAIWAI	Kaiwaria	1,295 475	1,351 461	Amboin SHC	1,434 450	227 74	701 220	25.02.18	4 1	4	0	0	0	C, R. ESP.	Boat
		Kungriabun Maikrobi	452 315	549 305	Amboin SHC Amboin SHC	617 299	96 44	300 148	25.02.18 25.02.18	1	1	0	0	0	C, R. ESP. C, R. ESP.	Boat Boat
		Kasiet	54	35	Amboin SHC	68	13	33	25.02.18	1	1	0	0	0	C, R. ESP.	Boat
		Manjamai	359 359	453 453	Amboin SHC	458 458	50	229 229	22.02.18	1	1	0	0	0	. ESP/ FM 9	Boat
4	KONME	El Konmei	523 523	451 451	Amboin SHC	503	50	244 244	22.02.18	1	1	0	0	0	. ESP/ FM 9	Boat
5	AMBON		974 974	751 751	Amboin SHC	927 927	81 81	449	22.02.18	1	1	0	0	0	C, R. ESP.	Boat
6	IMANM	ERI	1,257	1,082		995	69	487		1	0	0	0	16		
7	KANJIN	Imanmeri ⁄IEI	1,257 386	1,082 407	Amboin SHC	995 431	69 50	487 207	22.02.18	1	0 1	0	0	16 19	ESP / FM.	Boat
	KUNDIN	Kanjimei	386 921	407 731	Amboin SHC	431 848	50 116	207 422	22.02.18	1 2	1 2	0	0	19 36	C, R. ESP.	Boat
	KUNDII	Kundiman	676	583	Amboin SHC	720	96	360	23.02.18	1	1	0	0	29	. ESP/ FM 9	Boat
9	YIMAS	Amboin Stn	244 675	148 693	Amboin SHC	128 660	20 101	62 327	23.02.18	1 2	1 2	0 0	0	7 17	R.ESP/FM 9	Boat
		Yimas 1 Yimas 2	242 432	227 467	Amboin SHC Amboin SHC	230 430	37 64	115 212	22.02.18 24.02.18	1	1	0	0	0 17	ESP / FM.	Boat Boat
10	AWIM		400	429		389	47	191		2	1	0	0	1		
		Awim Wambrumas	273 127	304 125	Amboin SHC Amboin SHC	276 113	31 16	134 57	21.02.18 21.02.18	1	0	0	0	0	ESP/ FM S	Boat Boat
11	YAMAN	IDIM Yamandim	217 217	392 392	Amboin SHC	419 419	55	206 206	21.02.18	1	1	0	0	0	0	Boat
12	IMBOIN		744	692		499	108	274		6	0	0	0	0		
		Andimbit Namata	98 181	85 156	Imboin AP Imboin AP	66 109	14 25	36 59	03.03.18 04.03.18	1	0	0	0	0	C Wewak, C Wewak,	Boat/2 Day Trek Boat/1 Day Trek
		Imboin Kupin	177 196	179 154	Imboin AP Imboin AP	171 66	27 14	82 33	05.03.18 06.03.18	1	0	0	0	0	C Wewak, C Wewak,	Boat Boat/2 Day Trek
		Kaiyam	92	118	Imboin AP	27	14	36	07.03.18	1	0	0	0	0	C Wewak,	Boat/2 Day Trek
13	AMONO	Meakambut GABI	1,230	NEW 1,265	Imboin AP	60 858	14 136	28 447	03.03.18	2	0 2	0	0	0 0	NBC, FM	Boat/ 1day Trek
		Ambongabi Tangambit	1,040 190	1,059 206	Imboin AP Imboin AP	727 131	109 27	385 62	04.03.18 04.03.18	1	1	0	0	0	C Wewak, C Wewak,	Boat Boat
14	CHIMB	UT	742	794		890	142	429		3	3	0	0	8		
		Chimbut Maramba	407 169	427 208	Imboin AP Imboin AP	403 280	62 48	193 128	04.03.18 04.03.18	1	1	0	0	7	C Wewak, C Wewak,	Boat Boat
15	SIKAIUI	Marouk N	165 432	159 373	Imboin AP	207 430	32 76	108 213	04.03.18	1 2	1 0	0 0	0	0 7	C Wewak,	Boat
13		Barapisim	173	252	Imboin AP	163	30	86	04.03.18	1	0	0	0	3	C Wewak,	Boat
16	YANITA	Sikauin ABAK	259 215	121 258	Imboin AP	267 115	46 23	127 55	04.03.18	1 1	0 0	0	0	4 0	C Wewak,	Boat
17	LATOM	Yanitabak A	215 315	258 210	Imboin AP	115 345	23 61	55 158	04.03.18	1 2	0	0	0	0 2	C Wewak,	Boat
		Danig	71	0		132	24	52	04.03.18	1	0	0	0	0	C Wewak,	Boat
18	MALAM		244 774	210 0		213	37	106	04.03.18	1	0	0	0	2	C Wewak,	Boat
		Malamata London	248 108	0		/ Done Unde										Air/Trek Air/Trek
		Kaskare	363	0	ENGA	/ Done Unde	er Enga									Air/Trek
19	котко	Sagare T	56 311	0 0		/ Done Unde										Air/Trek
		Kotkot Iniai	148 104	0	ENGA ENGA	/ Done Unde										Trek Trek
20	NAANAAT	Lybia	60	0 356		/ Done Unde	er Enga	102		2	2	•	0	10		Trek
20		Mamari	436 329	276	Kaningara SHC	283	65 45	192 138	14.02.18	1	1	0	0	19 13	FM, NBC	Boat
21	SANGR	Baliwei RIMAN	108 719	691	Kaningara SHC	111 594	20 97	54 291	14.02.18	1	1	0 0	0 0	6 2	FM, NBC	Boat
		Sangriman	719 534		Kaningara SHC	594 371	97 68	291 188	13.02.18	1 2	1	0	0	2 53	FM, NBC	Boat
		Tungimbit	283	189	Kaningara SHC	184	33	90	13.02.18	1	1	0	0	26	FM, NBC	Boat
23	KAMBR		252 392	226	Kaningara SHC	187 379	35 56	98 187	13.02.18	1 1	1	0 0	0 0	27 0	FM, NBC	Boat
24	KRAIM	Kambraman BIT	392 794	226 699	Kaningara SHC	379 692	56 94	187 323	12.02.18	1	1	0 0	0	0 8	FM, NBC	Boat
		Kraimbit	794	699	Kaningara SHC	692	94	323	12.02.18	1	1	0	0	8	FM, NBC	Boat
25		Kaningara	1,136 753		Kaningara SHC	1,028 552	172 88	499 270	13.02.18	3	3	0	0	28 20	NBC, FM	Boat
		Yamondanai Naprman	382	405 NEW	Kaningara SHC Kaningara SHC	361 115	63 21	174 55	13.02.18 13.02.18	1	1	0	0	6	NBC, FM	Boat
26	GOVER	RNMAS	582	662		743	96	330	0	1	1	0	0	2		Deed
27	ANGAN		582 586	621	Kaningara SHC	647	96	330 318	13.02.18	2	1 2	0 0	0 0	3	NBC, FM	Boat
		Anganamei Marianmei	319 267		Kaningara SHC Kaningara SHC	271 376	46 50	133 185	13.02.18 13.02.18	1	1	0	0	0	NBC, FM NBC, FM	Boat Boat
28	TARAK		452 221	609	Kaningara SHC	641 271	108 47	317 132	13.02.18	3	3	0	0	32	NBC, FM	Boat
		Tarakai	196	304	Kaningara SHC	285	47	143	13.02.18	1	1	0	0	0	NBC, FM	Boat
29	MESKA	Maribon	35 851	45 996	Kaningara SHC	85 1, 005	14 153	42 498	13.02.18	3	3	0	0	14 88	NBC, FM	Boat
		Bugumute Meska	127 406	172	Kaningara SHC Kaningara SHC	197 533	28 79	96 263	14.02.18 14.02.18	1	1	0	0	28	FM, NBC	Boat Boat
		Wenium	319	269	Kaningara SHC	275	46	139	14.02.18	1	1	0	0	51	FM, NBC	Boat
30	BISORI	O Bisorio	607 390		Kaningara SHC	1, 072 257	190 42	527 126	15.02.18	1	1	0	0	44 8	FM, NBC	Boat
		Inaru	217		Kaningara SHC		39	90	16.02.18	1	1	0	0	0	FM, NBC	

Particular Par	LLG	WARD	VILLAGE	Estimated 2017 Data Based On 2000 Census	Estimated 2017 Data Based On 2014 Data	Health Centre	Population Surveyed	House Holds Surveyed	Nets Issued	Date Of Distribution	Village	Digicel	Bmobile	Citifon	Houses With Radios	Radio Networks	Comment
March Marc			Yembiyembi		531	Kaningara SHC	516	95	256	16.02.18	1	1	0	0	36	FM, NBC	ward 24. Airfield here
Company Comp			Mali (Mari)		81	Kaningara SHC	89	14	55	16.02.18	1	1	0	0	0	FM, NBC	
Company	KER/															66	
Chances Codes	1	CHIMU				Kambot SHC				22.02.18						FM Wewak	Boat
Common			Chimundo C/Sch	48	251					22.02.10	1					i iii iromai	
Content	2					1/b4 OLIO				20.00.40						ΓN4 \Δ/	Deat
2 CONFORM 1982 158					0		532	89	261	20.02.18		U	U	0	0	FIVI Wewar	
Company Comp	3	KAMBC															
Campage 1,000 1,		KVMDC				Kambot SHC				20.02.18						FM Wewak	Boat
College Coll	-					Kambot SHC				20.02.18						FM Wewak	Boat
Company Comp	5					14 - 1 - 1 0110				04.00.40						EN410/	P. d
Company Comp																	
Company Comp	6			1,555	1,133			186	626						89		Dout
Carpeter 100 Carp																	
No Sen					0		437	00	210	17.02.10		U	U	U	23	rivi vvewar	
Progress Sept					115		190	27	92	20.02.18		0	0	0	4	FM Wewak	
Placeter 10 Placeter 1	7				712	Kambot SHC	689	122	332			0	0	0	4		Included under Yip Station
Design						Kambot SHC				19.02.18						FM Wewak	Boat
Pounce	8					Kambat CLIC				10.02.10						EM Wern	Post
Bullet 1969 955 Kented SPIC 705 110 951 170.016 1 0 0 0 0 0 0 2 22 M Week Boot	9					Kambot SHC				19.02.18						FIVI Wewak	Boat
No. No.			Buten	598	693		765		351								
10 YAMPH 931 3,584 1466 20 666 22 0 0 0 8 1 1 1 1 1 1 1 1 1																	
Yesten 2	10					reambot of ic				17.02.10						I W Wewar	Doar
Tell MANU 790 502 795 740 760 777 780																	
Martu 1881 415 Named SPC 413 74 197 190 190 1 0 0 0 0 2 2 75 M Change to Kampdus H 190	11		Yamen 2			Kambot SHC				18.02.18						FM Wewak	Boat
12 MARDEWAL 1986 1987 Martiplat 1981 1982			Manu	381				74	197							FM Wewak	Boat
Sarranda	40					Kambuku HC				19.02.18						93 FM	Cloose to Kambuku
Seminands	12	KAWBU				Kambuku HC				20.02.18						93 FM	Boat
10				196							1						
Pamben	13					- Tambana 110	757	116	378			0	0	0	30	00 1 111	Kambuku
Bobaten	13					Kambuku HC				18.02.18						93 FM	Boat
To Langam	14	_				1/	_			10.00.10						00 514	D. I
Langerm 815 756 Kambuku HC 883 142 438 18.02.19 1 0 0 0 21 93.FM Boat	15					Kambuku HC				18.02.18						93 FM	Boat
Nambal			Langam	815	756	Kambuku HC	883	142	438	18.02.18		0	0	0	21	93 FM	Boat
Morgol	16					Kambulu HC				10.00.10	2		0			02 EM	Post
17 WOM 1,756 1,576 1,576 1,744 227 853 3 0 0 0 15											1						
Wom 2	17																_
Bandal																	
Raten 1					0		1,004	100	402	10.02.10		0			U		
Raten 2	18					Karabului IIO				10.00.10						00 FM	Deat
Tell RETRO 284 245 Kambuku HC 190 27 93 71,02.18 1 0 0 0 6 6 6 6 7 7 7 7 7 7																	
20 SANIAMTA	19																
Bariamenta	20					Kambuku HC				17.02.18						93 FM	Boat
Name			Baniamata	455	349	Kambuku HC	392	55	195	17.02.18	1	0	0	0	26	93 FM	Boat
Sangambun	21					Kambuku ⊔C				17 02 10						03 EM	Roat
MARUA																	
23 YANBOE	22					Kambulu IIC				04.00.40							Do-4
Yanboe	23					Nambuku HC				U1.U3.18							Boat
Nanten			Yanboe	934	891	Kambuku HC	1,015	129	481	01.03.18	1	0	0	0	0		Boat
25 YAR	24					Kambuku HC				01.03 18							Boat
Yaut	25	YAR		780	907		1,125	184	511		3	0	0	0	31		
Momunep																	
Bagaram			Momunep		0		300	04	212	£1.U£.10		U		U	13	i w vvewak	
Lembun S46 646 Kambot SHC 570 119 262 21.02.18 1 0 0 0 1 FM Wewak Boat	26					Vombet 0110				04.00.10						EM M	
1,405																	
Bomenga 273 366 Bunam HC 416 65 229 18.02.18 1 0 0 0 4 FM,AM Boat	27	KIVIM		1,405	1,372		1,412	225	751		3	0	0	0	26		
Bunam 505 381 Bunam HC 364 57 201 18.02.18 1 0 0 0 13 FM,AM Boat																	
Longwuk Set																	
Longwuk 2 83 132 Bunam HC 171 28 90 19.02.18 1 0 0 0 8 FM,AM Boat	28		VUK	561	608		541	84	290		3	0	0	0	9		
Wusetak 17 193 Bunam HC 137 24 76 19.02.18 1 0 0 0 0 0 FM,AM Boat																	
29 MUNGUM 455 524 541 97 278 2 0 0 0 23 Komting NEW Bunam HC 275 44 139 19.02.18 1 0 0 0 FM,AM Boat MUNGUM 455 524 Bunam HC 266 53 139 19.02.18 1 0 0 0 23 FM,AM Boat 30 MINIAS 655 699 703 121 355 2 0 0 0 9 FM,AM Boat Kongrum/Minias 346 400 Bunam HC 382 71 188 19.02.18 1 0 0 0 9 FM,AM Boat Minias 309 298 Bunam HC 321 50 167 19.02.18 1 0 0 0 FM,AM Boat 31 TOGO 527 559 609 92 303 1 0 0			Wusetak	17	193		137	24	76		1	0	0	0	0		
Mungum 455 524 Bunam HC 266 53 139 19.02.18 1 0 0 0 23 FM,AM Boat	29			455		Dimo 110				10.00.40						EM ANA	Do-t
Note				455													
Minias 309 298 Bunam HC 321 50 167 19.02.18 1 0 0 0 0 FM,AM Boat 31 TOGO 527 559 609 92 303 1 0 0 0 0 0	30	MINIAS		655	699		703	121	355		2	0	0	0	9		
31 TOGO 527 559 609 92 303 1 0 0 0 0																	
	31					DariamiTiO				10.02.10						i ivi,/Aivi	Doai
			Togo			Bunam HC	609	92	303	19.02.18	1	0	0	0	0	FM,AM	Boat

			Estimated 2017 Data	Estimated			House							Houses		
LLG	WARD	VILLAGE	Based On	2017 Data Based On	Health Centre	Population Surveyed	Holds	Nets Issued	Date Of Distribution	Village	Digicel	Bmobile	Citifon	With	Radio Networks	Comment
			2000 Census	2014 Data		Ourveyed	Surveyed	133000	Distribution					Radios	IVELWOIKS	
20	NONJIT			770		020	420	200		_		0	0			
32	NONJI	Nito	776 148	779 133	Bunam HC	830 185	139 31	398 88	25,02.18	3	0	0	0	53	FM,AM	Boat
		Nonjito	338	346	Bunam HC	359	58	173	25.02.18	1	0	0	0	17	FM,AM	Boat
33	LIKAN	Tovini	290 523	301 438	Bunam HC	286 534	50 87	137 274	25.02.18	1	0	0 0	0 0	22 0	FM,AM	Boat
		Likan	523	438	Bunam HC	534	87	274	21.02.18	1	0	0	0	0	FM,AM	Boat
34	KLORC	WOM Klorowom	421 421	789 789	Bunam HC	716 716	115 115	366 366	21.02.18	1	0	0	0	8	FM,AM	Boat
35	SORI	Notoworn	619	838	Dunamino	795	157	393	21.02.10	5	0	0	0	15	i ivi,/Aivi	Doar
		Moli	156	189	Bunam HC	141	27	73	23.02.18	1	0	0	0	1	FM,AM	Boat
-		Sori 1 Sori 2	202 161	167 154	Bunam HC Bunam HC	243 90	50 20	120 43	23.02.18 23.02.18	1	0	0	0	5 0	FM,AM FM,AM	Boat Boat
		Dumfu	100	118	Bunam HC	120	24	58	23.02.18	1	0	0	0	0	FM,AM	Boat
36	PANITE	Anjo	NEW 771	210 888	Bunam HC	201 823	36 112	99 403	23.02.18	1	0	0 0	0	9 23	FM,AM	Boat
- 30		Paniten	771	888	Kambuku HC	823	112	403	19.02.18	1	0	0	0	23	93 FM	Boat
37	PATAK.		788	1,122	14 - 1 1 110	1,087	168	532	10.00.10	2	0	0	0	44	00 514	D
-		Lol Pataka	317 471	310 813	Kambuku HC Kambuku HC	355 732	68 100	174 358	19.02.18 19.02.18	1	0	0	0	3 41	93 FM 93 FM	Boat Boat
38	MUI		682	933		986	144	442		4	0	0	0	1		
-		Tobido Nomare	113 256	142 235	Bunam HC Bunam HC	146 281	24 48	69 125	25.02.18 25.02.18	1	0	0	0	0	FM,AM FM,AM	Boat/Trek Boat/Trek
		Mui	313	277	Bunam HC	312	40	146	25.02.18	1	0	0	0	0	FM,AM	Boat/Trek
		Pella Kamal	NEW	279	Bunam HC	247	32	102	25.02.18	1	0	0	0	0	FM,AM	Boat/Trek
MAR	ENBUR	G RURAL	27,348	30,633		29,392	4,970	14,324		72	37	14	0	528	46	
	KASMII	N 2	1,630	3,167		3,094	483	1,445		5	5	5	0	0		
		Kamavilla Salaki	NEW NEW	876 572	Angoram Hos2 Angoram Hos2	319 653	50 100	149 299	20.02.18	1	1	1	0	0		Road Road
		Balbal	NEW	729	Angoram Hos2	918	150	438	20.02.18	1	1	1	0	0		Road
		Kasmin 2	1,630	212	Angoram Hos2	903	133	413	20.02.18	1	1	1	0	0		Road
2	KASMI	Villavilla N 1	NEW 1,722	779 2,899	Angoram Hos2	301 2,201	50 407	146 1,058	20.02.18	7	6	1 6	0	0		Road
		Kasmin 1	454	483	Angoram Hos2	573	97	265	22.02.18	1	1	1	0	0		Road
		Gavieng Sett. Mansep Sett.	398 534	981 551	Angoram Hos2 Angoram Hos2	270 285	63 50	138 139	22.02.18 22.02.18	1	1	1	0	0		Road Road
		Dagua Camp	150	216	Angoram Hos2	353	81	174	22.02.18	1	1	1	0	0		Road
		Kerosin/Calter	186	575	Angoram Hos2	298	50	144	22.02.18	1	1	1	0	0		Road
		Kamavilla Prince Kunai Heights	NEW	94 NEW	Angoram Hos2 Angoram Hos2	422	66	198	22.02.18	1	1	1	0	0		Non Existant Road
3	MANSE		855	1,185	7 angoram 11032	1,352	264	739	22.02.10	3	3	3	0	0		rtoad
		Gavieng	215	329	Angoram Hos2	457	89	227	23.02.18	1	1	1	0	0		Road
		Mansep Mosan	344 296	497 358	Angoram Hos2 Angoram Hos2	648 247	95 80	303 209	23.02.18	1	1	1	0	0		Road Road
4	ARIAPA		1,291	2,098		1,472	268	728		4	0	0	0	0		
-		Ariapan Karanas	186 211	505 294	Angoram Hos2 Angoram Hos2	362 271	70 49	183 127	25.02.18 25.02.18	1	0	0	0	0		Road Road
		Waskurin	582	609	Angoram Hos2	592	100	288	25.02.18	1	0	0	0	0		Road
	DO!!!	Ariapan R/Sett.	311	690	Angoram Hos2	247	49	130	25.02.18	1	0	0	0	0		Road
- 5	BOIK	Boik	561 283	708 383	Angoram Hos2	563 285	100 50	265 134	26.02.18	2	0	0	0	0		Road
		Kasmin 3 (Nub)	279	325	Angoram Hos2	278	50	131	26.02.18	1	0	0	0	0		Road
6	KIS	Kis	874 874	922 922	Angoram Hos2	903 903	129 129	429 429	26.02.18	1	0	0	0	0		Boat
7	KAUP	NIS	1,878	1,473	Angoram Hosz	1,062	199	511	20.02.10	4	0	0	0	0		DUAL
		kaup	1,174	1,121	Angoram Hos2	507	99	247	27.02.18	1	0	0	0	0		Road
		kaup Logging Kaup Com. Sch	283 46	352	Angoram Hos2 Angoram Hos2					1						Road Road
		Kaup Sett.	375	0	Angoram Hos2	555	100	264	27.02.18	1	0	0	0	0		Road
8	MURIK	Aramut	1,145 480	754	Marienburg HC	751 298	102 41	375 144	25.02.18	3	3 1	0	0	41 10	NBC	Boat
		Aramut Jangaimot	284		Marienburg HC	298	31	113	25.02.18	1	1	0	0	24	NBC	Boat
		Wagamut	381	256	Marienburg HC	232	30	118	25.02.18	1	1	0	0	7	NBC	Boat
9	DARAP	PAP Darapap	832 832	684	Marienburg HC	575 575	89 89	278 278	25.02.18	1	1	0	0	21 21	NBC	Boat
10	KARAU		550	328		338	68	172		1	1	0	0	17		
11	MENDA	Karau M	550 744	328 455	Marienburg HC	338 412	68 73	172 206	25.02.18	1	1	0	0	17 28	NBC	Boat
	WEINDE	Mendam	744		Marienburg HC	412	73	206	25.02.18	1	1	0	0	28	NBC	Boat
12	BIN	D:-	1,438	1,364	Mania di 117	1,349	258	655	00.00.10	1	1	0	0	28	NDC	Book
13	SUK	Bin	1,438 1,436	1,364 1,494	Marienburg HC	1,349 1,332	258 262	655 669	23.02.18	1 5	1 5	0 0	0	28 85	NBC	Boat
		Yawa		NEW	Marienburg HC	221	34	106	27.02.18	1	1	0	0	19	NBC	
-		Bonam Mangan	163 669		Marienburg HC Marienburg HC	153 355	41 68	79 176	27.02.18 27.02.18	1	1	0	0	12 28	NBC NBC	Road Road
		Suk	423		Marienburg HC	415	90	212	27.02.18	1	1	0	0	24	NBC	Road
		Mariengberg	181	86	Marienburg HC	188	29	96	27.02.18	1	1	0	0	2	NBC	Road
14	IMBANI	DO Imbando	947 667	803 590	Marienburg HC	856 341	153 68	432 170	28.02.18	1	1	0	0	36 12	NBC	Boat
		Tawai	281	212	Marienburg HC	515	85	262	28.02.18	1	1	0	0	24	NBC	Boat
15	MAMBE	R Mamber	438	615 615	Marienhura LO	566	112 112	282	28 02 40	1	1	0	0	13	NPC	Post
16	WATAN		438 492	615 420	Marienburg HC	566 457	112 71	282 220	28.02.18	1	1	0 0	0 0	13 12	NBC	Boat
		Watam	492	420	Marienburg HC	457	71	220	24.02.18	1	1	0	0	12	NBC	Boat
17	KOPAR	Kopar	438 438	363	Marienburg HC	577 577	82 82	277 277	24.02.18	1	1	0	0	1	NBC	Boat
18	MABUK	(688	766		755	130	365	۲۳.۵۲.10	2	2	0	0	10		
		Mabuk	406		Marienburg HC	490	92	235	23.02.18	1	1	0	0	2	NBC	Boat
19	GAPUN	Singarin I	283 1,240	268 1,403	Marienburg HC	265 1, 759	38 293	130 838	23.02.18	4	4	0 0	0 0	8 80	NBC	Boat
		Gapun	390	336	Marienburg HC	422	89	209	24.02.18	1	1	0	0	47	NBC	Boat
-		Sinai/Mangum Wogan	532 271		Marienburg HC Marienburg HC	818 494	116 83	390 227	28.02.18 24.02.18	1	1	0	0	0 28	NBC NBC	Boat/4 Hr Trek Boat
		Wogan Com.Sch	46		Marienburg HC	25	5	12	24.02.18	1	1	0	0	5	NBC	Boat
20	ARANG	GO	492	612		619	81	293		1	0	0	0	5	NDC	
<u> </u>		Arango	492	612	Jangit SHC	619	81	293	23.02.18	1	0	0	0	5	NBC	Boat

LLG	WARD	VILLAGE	Estimated 2017 Data Based On 2000	Estimated 2017 Data Based On	Health Centre	Population Surveyed	House Holds Surveyed	Nets Issued	Date Of Distribution	Village	Digicel	Bmobile	Citifon	Houses With Radios	Radio Networks	Comment
			Census	2014 Data			Ourveyed							rtaaloo		
21	OMBOS	<u> </u>	788	827		898	145	429		2	0	0	0	5		
		Akaian	175	252	Jangit SHC	304	38	146	22.02.18	1	0	0	0	3	NBC	Boat 4-5 Hrs
		Ombos	613	575	Jangit SHC	594	107	283	22.02.18	1	0	0	0	2	NBC	Boat 4-5 Hrs
22	ORAMA	Agurant	1,011 555	1,033 581	Jangit SHC	1,134 621	184 102	546 298	21.02.18	2 1	0	0	0	67	NBC	Boat 4-5 Hrs
		Oramai	455	451	Jangit SHC	513	82	248	20.02.18	1	0	0	0	0	NBC	Boat 4-5 Hrs
23	JANGIT		790	651	3	606	92	320		3	0	0	0	21		
		Adjora	342	222	Jangit SHC	208	34	105	16.02.18	1	0	0	0	3	NBC	Boat
		Jangit	225 223	206 223	Jangit SHC	201 197	28 30	109 106	16.02.18	1	0	0	0	9	NBC NBC	Boat Boat
24	MANIM	kirop ONG	828	905	Jangit SHC	957	155	466	16.02.18	3	0	0	0	21	INDC	DOAL
		Eronen	227	296	Jangit SHC	350	62	174	17.02.18	1	0	0	0	5	NBC	3 Hr Trek
		Manimong	409	392	Jangit SHC	413	65	199	16.02.18	1	0	0	0	15	NBC	3 Hr Trek
- 05	MUDICE	Asaken	192 1,284	217	Jangit SHC	194 1,229	28	93 592	16.02.18	1	0	0	0	1	NBC	3 Hr Trek
25	MURKE	Murken	1,284 467	1,225 413	Jangit SHC	423	194 61	204	16.02.18	1	0	0	0	8	NBC	Boat
		Niaruk	221	219	Jangit SHC	214	30	103	17.02.18	1	0	0	0	0	NBC	Boat/3 Hr Trek
		Orgamania	392	391	Jangit SHC	378	68	182	17.02.18	1	0	0	0	4	NBC	Boat/3 Hr Trek
		Aramda	204	201	Jangit SHC	214	35	103	16.02.18	1	0	0	0	0	NBC	Boat/3 Hr Trek
26	POKRA	Kinjiken	498 127	771 343	Jangit SHC	710 257	124 51	358 123	18.02.18	2	0	0	0	5	NBC	Boat/4 Hr Trek
		Pokran	371	428	Jangit SHC	453	73	235	18.02.18	1	0	0	0	3	NBC	Boat/4 Hr Trek
27	JETA		1,094	1,303	-	1,319	201	633		3	0	0	0	5		
		Jeta	834	912	Jangit SHC	803	122	385	18.02.18	1	0	0	0	3	NBC	Boat/6 Hr Trek
<u> </u>		Jamong Wama	259	391 NEW	Jangit SHC Jangit SHC	391 125	61 18	188 60	18.02.18 18.02.18	1	0	0	0	2	NBC NBC	Boat/6 Hr Trek New Village
28	BINAM	rraina	750	NEVV 694	Janyll SHU	676	115	324	10.02.10	2	0	0	0	6	INDC	rvew village
		Duor	227	188	Jangit SHC	157	29	76	16.02.18	1	0	0	0	0	NBC	Boat
		Binam	523	506	Jangit SHC	519	86	248	16.02.18	1	0	0	0	6	NBC	Boat
29	PANGI	N Pangin	615 615	711 711	Jangit SHC	870 870	136 136	419 419	23.02.18	1	0	0	0	13	NBC	Boat
		i dilgiii	010	0	ourigit or to	010	100	410	20.02.10					10	INDO	Boat
YUA	RURA		18,715			14,845	2,845	7,546		29	0	0	0	561	29	
1	KUNDII		1,024	1,124	Discret LIC	1,098	245	571	00.00.40	2	0	0	0	105	ENA KADAI	Do est
		Kundima Kundima Com. Sch	1,020	1,078 46	Biwat HC Biwat HC	878 220	195 50	460 111	22.02.18 22.02.18	1	0	0	0	72 33	FM, KARAI FM, KARAI	Boat Boat
2	ARANG		532	560	Dinacrio	512	99	245	22.02.10	1	0	0	0	22	,	Boat
		Arangunum	532	560	Biwat HC	512	99	245	22.02.18	1	0	0	0	22	FM, KARAI	Boat
3	SAPAR		1,126	1,071	Discret LIC	1,019	213	507	00.00.40	3	0	0	0	70	EM KADAI	Doort
		Anduar Kausimbi	596 142	514 146	Biwat HC Biwat HC	499 175	93 41	246 86	22.02.18 22.02.18	1	0	0	0	30 11	FM, KARAI FM, KARAI	Boat Boat
		Saparu	388	411	Biwat HC	345	79	175	22.02.18	1	0	0	0	29	FM, KARAI	Boat
4	KINAKA		1,247	1,086		965	165	468		1	0	0	0	34		
	AKURA	Kinakatem	1,247 857	1,086 755	Biwat HC	965 606	165 137	468 317	23.02.18	1 1	0	0 0	0	34 37	FM, KARAI	Boat
		Akuran	857	755	Biwat HC	606	137	317	23.02.18	1	0	0	0		FM, KARAI	Boat
6	BRAND		982	672		591	135	319		2	0	0	0	40	·	
		Branda	869	626	Biwat HC	483	105	256	23.02.18	1	0	0	0	30	FM, KARAI	Boat
7	BIWAT	Biwat Mission Stn	113 1,557	46 1,224	Biwat HC	108 1,177	30 272	63 628	23.02.18	1	0	0 0	0	10 37	FM, KARAI	Boat
		Biwat	1,557	1,224	Biwat HC	1,177	272	628	23.02.18	1	0	0	0		FM, KARAI	Boat
8	MARAL		657	562		591	91	280		1	0	0	0	10		
0	DIMIRI	Maraut	657 1,288	562 1,092	Biwat HC	591 1,184	91 226	280 561	19.02.18	1 2	0	0	0	10 21	FM, KARAI	Boat/3 Hr Trek
	DIMIN	Dimiri	663	603	Biwat HC	678	125	319	19.02.18	1	0	0	0		FM, KARAI	Boat/1 Hr Trek
		Yaul	625	490	Biwat HC	506	101	242	19.02.18	1	0	0	0	0	Nil	Boat/1 Hr Trek
10	BUN	Pun	924	960	Div4110	911	149	458	10.00.10	1	0	0	0	41	EM KADA	D4
11	SIPISIP	Bun	924 757	960 745	Biwat HC	911 698	149 145	458 356	19.02.18	1 2	0	0 0	0	41 34	FM, KARAI	Boat
		Avangumba	279	315	Biwat HC	390	81	198	19.02.18	1	0	0	0		FM, KARAI	Boat
<u> </u>	012:::	Sipisipi	479	430	Biwat HC	308	64	158	19.02.18	1	0	0	0		FM, KARAI	Boat
12	GIRIN	Girin	767 417	738 418	Biwat HC	710 298	116 50	360 165	19.02.18	2 1	0	0	0	0	Nil	Boat
		Mundamba	350	321	Biwat HC	412	66	195	19.02.18	1	0	0	0	0	Nil	Boat
13	ASANG		884	989		948	167	519		1	0	0	0	7		
4.	MENSL	Asangamut	884	989 692	Biwat HC	948 646	167 114	519 334	19.02.18	1 2	0	0 0	0	7 17	FM, KARAI	Boat
14		Araning	669 123	99	Biwat HC	122	114 19	61	21.02.18	1	0	0	0		FM, KARAI	4 Hr Trek
		Mensuat	546	593	Biwat HC	524	95	273	21.02.18	1	0	0	0	14	FM, KARAI	4 Hr Trek
15	YAMBU	JIMBOT	826	904	B:	777	125	390	04.00.:-	3	0	0	0	5	EM 177	
-		Karaning Fundukuan	119 492	170 380	Biwat HC Biwat HC	166 425	32 63	84 212	21.02.18 21.02.18	1	0	0	0		FM, KARAI FM, KARAI	4 Hr Trek 4 Hr Trek
		Yambuimot	215	354	Biwat HC	186	30	94	21.02.18	1	0	0	0		FM, KARAI	4 Hr Trek
16	KAMBA		723	763		734	135	364		1	0	0	0	9		
4-	NATY /A	Karambit	723	763	Biwat HC	734	135	364	21.02.18	1	0	0	0		FM, KARAI	4 Hr Trek
17	NATVA	Natvari	457 457	404 404	Biwat HC	450 450	93 93	226 226	21.02.18	1	0	0	0	13 13	FM, KARAI	4 Hr Trek
18	ANDEF	UKUAN	1,316	1,269		1,228	218	643		2	0	0	0	59	,	
		Andefukuan	830	766	Biwat HC	742	146	393	21.02.18	1	0	0	0		FM, KARAI	4 Hr Trek
40	YAMBA	Dowaning	486 557	503 0	Biwat HC	486	72	250	21.02.18	1	0	0	0	0	Nil	4 Hr Trek
19	IAIVIBA	Yambaitok	557 557	0		/ Done Unde	er Enga									Boat
20	OLIMO	LO	815	0	-											
		Olimolo	271	0		/ Done Unde										Trek
		Wakimu Kurump	140 77	0	ENGA ENGA	/ Done Unde / Done Unde										Trek Trek
-		Kurump Kainam	327	0	ENGA	/ Done Unde / Done Unde										Trek
21	ITIPINC)	748	0												
		Itipino	748	0	ENGA	/ Done Unde	er Enga									Air

EAST SEPIK PROVINCE MAPRIK DISTRICT POPULATION 2017 LLIN REPORT SUMMARY SHEET

	•	ORT SUMMARY SHEET														
LLG	WARD	VILLAGE	Estimated 2017 Data Based On 2000 Census	Estimated 2017 Data Based On 2014 Data	Health Centre	Population Surveyed	House Holds Surveyed	Nets Issued	Date Of Distribution	Village	Digicel	Bmobile	Citifon	Houses With Radios	Radio Networks	Comment
MAP			92,092	92,092		91,170	18,269	45,015		179	174	0	0	8,275	174	
		ABLEP RURAL	17,620	17,240		17,338	3,757	8,035		43	43	0	0	1,624	43	
1	IWAM	A P	1,367	1,466	M	1,220	228	558	04.44.47	3	3	0	0	104	E14/014	Dood
		Aunyalim	435 430	413	Maprik Hos	230	50	105	21.11.17	1	1	0	0	22	FM/AM	Road Road
		Supa Iwam	502	489 564	Maprik Hos Maprik Hos	469 521	79 99	215 238	21.11.17 21.11.17	1	1	0	0	35 47	FM/AM FM/AM	Road
2	KUKWA		1,340	1,502	Maprik 1105	1,362	302	624	21.11.17	2	2	0	0	120	I IVI/AIVI	Road
_		Jikinumbu	741	1,081	Maprik Hos	775	156	354	22.11.17	1	1	0	0	91	FM/AM	Road
		Kukwal	599	421	Maprik Hos	587	146	270	22.11.17	1	1	0	0	29	FM/AM	Road
3	KULUN	GE	1,619	1,773		1,154	309	634		3	3	0	0	172		
		Kulunge	578	608	Maprik Hos	385	96	181	22.11.17	1	1	0	0	44	FM/AM	Road
		Matpapmu	452	658	Maprik Hos	551	135	235	25.11.17	1	1	0	0	88	FM/AM	Road
1	BONGI	Saulik	588 1,028	507 929	Maprik Hos	218 1,026	78 262	218 502	22.11.17	1 2	1 2	0	0	40 130	FM/AM	Road
-	_	Bongiora	564	527	Maprik Hos	582	162	296	22.11.17	1	1	0	0	61	FM/AM	Road
		Wambak	464	401	Maprik Hos	444	100	206	23.11.17	1	1	0	0	69	FM/AM	Road
5	APANG	Al	2,003	1,404	·	2,407	575	1,065		5	5	0	0	184		
		Apangai 1	734	405	Maprik Hos	743	200	341	22.11.17	1	1	0	0	35	FM/AM	Road
		Apangai 2	510	405	Maprik Hos	730	164	322	22.11.17	1	1	0	0	65	FM/AM	Road
		Apangai 3	252	197	Maprik Hos	241	48	97	22.11.17	1	1	0	0	11	FM/AM	Road
		Yamelikum Brigiti com.Sch	430 76	277 121	Maprik Hos Maprik Hos	399 294	100 63	168 137	22.11.17 22.11.17	1	1	0	0	24 49	FM/AM FM/AM	Road Road
6	AMI	ungili com.ocH	906	895	iviaprik MOS	899	197	403	22.11.1/	3	3	0	0	49 85	r IVI/AIVI	Nuau
		Ami 1	480	450	Maprik Hos	444	100	193	24.11.17	1	1	0	0	48	FM/AM	Road
		Ami 2	427	401	Maprik Hos	415	86	191	23.11.17	1	1	0	0	33	FM/AM	Road
		Ami Pri/School	NEW	44	Maprik Hos	40	11	19	23.11.17	1	1	0	0	4	FM/AM	Road
7	AMAHU		1,294	1,394		1,286	273	552		2	2	0	0	100		
		Amahup 1	696	881	Maprik Hos	906	185	392	22.11.17	1	1	0	0	67	FM/AM	Road
_	WAMSO	Amahup 2	597 2,004	513 1,709	Maprik Hos	380 1,876	88 404	160 862	22.11.17	4	4	0 0	0	33 157	FM/AM	Road
8		Amom	451	316	Maprik Hos	393	74	182	25.11.17	1	1	0	0	28	FM/AM	Road/6 Hr Trek
		Wamsok 4	577	418	Maprik Hos	419	92	186	25.11.17	1	1	0	0	28	FM/AM	Road
		Wamsok 1	435	437	Maprik Hos	454	113	213	25.11.17	1	1	0	0	39	FM/AM	Road
		Wamsok 2	542	538	Maprik Hos	610	125	281	25.11.17	1	1	0	0	62	FM/AM	Road
9	SUPAR		1,190	1,112		1,161	219	516		5	5	0	0	70		
		Nilu 1	413	423	Albinama SHC	449	85	197	24.11.17	1	1	0	0	44	FM/AM	Road/6 Hr Trek
		Baiaga	228 292	263 258	Albinama SHC	275 272	47 50	125 122	24.11.17	1	1	0	0	11 7	FM/AM FM/AM	Road Road
		Supari Nilu 2	183	168	Albinama SHC Albinama SHC	165	37	72	24.11.17 24.11.17	1	1	0	0	8	FM/AM	Road
		Supari Com.Sch	75	0	Albinama SHC	100	- 01	12	24.11.17	1	1	0	0		FM/AM	Included under Supari
10	GOENG		1,125	1,217		1,314	287	589		4	4	0	0	93		,
		Goengoen	355	400	Maprik Hos	360	94	161	25.11.17	1	1	0	0	22	FM/AM	Road
		Milak	360	446	Maprik Hos	460	83	203	25.11.17	1	1	0	0	29	FM/AM	Road
		Waikum Bambra aam aab	349 61	302	Maprik Hos	420 74	93 17	192 33	25.11.17	1	1	0	0	33 9	FM/AM FM/AM	Road Road
11	DAHAB	Bambra com sch	827	70 800	Maprik Hos	838	173	382	25.11.17	3	3	0	0	100	FIVI/AIVI	Roau
	DALIAD	Butiga	277	245	Maprik Hos	238	50	108	25.11.17	1	1	0	0	50	FM/AM	Road
		Dahabinga	413	387	Maprik Hos	443	93	204	25.11.17	1	1	0	0	33	FM/AM	Road
		Mahapitum	137	168	Maprik Hos	157	30	70	25.11.17	1	1	0	0	17	FM/AM	Road
12	KULELI		774	775		652	128	355		2	2	0	0	67		
		Kulelikum	481 293	497 277	Maprik Hos	464 188	98 30	202 153	24.11.17	1	1	0	0	50	FM/AM	Road Road
13	WALAH	Magapita II ITΔ	1,045	1,008	Maprik Hos	952	202	462	24.11.17	3	3	0 0	0	17 130	FM/AM	Road
- 10		Walahuta	444	443	Maprik Hos	393	94	207	25.11.17	1	1	0	0	30	FM/AM	Road
		Higiambel	293	335	Maprik Hos	267	54	121	25.11.17	1	1	0	0	52	FM/AM	Road
		Saones	307	230	Maprik Hos	292	54	134	25.11.17	1	1	0	0	48	FM/AM	Road
14	NINGAL		1,099	1,255	14. "	1,191	198	531	04 * * * =	2	2	0	0	112	E1 */* *	D- 127 111
		Ningalim	1,099	1,007	Maprik Hos	1,066	175	476	24.11.17	1	1	0	0	102	FM/AM	Road/Trekking Road/Trekking
		Ningalim Pri/School	NEW	248	Maprik Hos	125	23	55	24.11.17	1	1	0	0	10	FM/AM	road/ Hekking
BUM	BITA/MI	JHIAN RURAL	24,840	22,904		22,453	4,369	11,274		46	45	0	0	1,304	45	
	ALBINA		1,799	1,674		1,664	314	834		2	2	0	0	97		
		Albinama 1	938		Albinama SHC2	824	164	413	03.12.17	1	1	0	0	63	95.3 FM	Road
<u> </u>		Bolomita	860		Albinama SHC2	840	150	421	03.12.17	1	1	0	0	34	95.3 FM	Road
2	TIMIGIR	R Imbras	1,681 591	1,470 619	Brugam HC	1,656 522	288 80	831 262	08.12.17	4	4	0	0	184 8	95.3 FM	Road
		Timigir	755	619	Brugam HC Brugam HC	522	107	280	08.12.17	1	1	0	0	16	95.3 FM 95.3 FM	Road
		Brugam Miss.Stn	335	237	Brugam HC	306	55	153	08.12.17	1	1	0	0	153	95.3 FM	Road
		Inganamber		NEW	Brugam HC	271	46	136	08.12.17	1	1	0	0	7	95.3 FM	Road
3	BALIF 1		822	783	_	775	183	389		2	2	0	0	33		
		Balif 1	822		Albinama SHC2	709	165	356	03.12.17	1	1	0	0	31	95.3 FM	Road
		Sir Lus Pri/School	NEW		Albinama SHC2	66	18	33	03.12.17	1	1	0	0	2	95.3 FM	Road
4	SALATA		1,305	1,309	Brugam HC	1,171	208 48	589 147	08 12 17	1	3 1	0	0	45 13	05.2 EM	Road
		Aluwingei Salata	245 567	291 548	Brugam HC Brugam HC	289 454	97	228	08.12.17 08.12.17	1	1	0	0	7	95.3 FM 95.3 FM	Road
		Waragom	492	470	Brugam HC	428	63	214	08.12.17	1	1	0	0	25	95.3 FM	Road
5	BONOF		1,461	1,425		1,526	258	766		3	3	0	0	78		
		Bonohol	755	733	Brugam HC	752	133	376	08.12.17	1	1	0	0	36	95.3 FM	Road
		Soloum	422	474	Brugam HC	441	76	221	08.12.17	1	1	0	0	22	95.3 FM	Road
_	LIDIT	Doluwom	284	218	Brugam HC	333	49	169	08.12.17	1	1	0	0	20	95.3 FM	Road
6	URITA	Bumbita	1,792 429	1,652 347	Brugam HC	1,607 329	302 62	806 165	08.12.17	4	4	0	0	69 16	95.3 FM	Road
		Saunes	328	339	Brugam HC	366	65	184	08.12.17	1	1	0	0	20	95.3 FM	Road
		Urita	499	471	Brugam HC	482	90	241	08.12.17	1	1	0	0	28	95.3 FM	Road
		Wahun	537	494	Brugam HC	430	85	216	08.12.17	1	1	0	0	5	95.3 FM	Road
7	MALAH		1,993	1,861		1,772	365	889		3	3	0	0	95		
		Balanga	746		Albinama SHC2	706	148	354	03.12.17	1	1	0	0	47	95.3 FM	Road
<u> </u>		llahup Malahum	615		Albinama SHC2	515	102	258	03.12.17	1	1	0	0	19	95.3 FM	Road Road
		Malahum	632	803	Albinama SHC2	551	115	277	03.12.17	1	1	0	0	29	95.3 FM	Nuau

		VILLAGE	Estimated 2017 Data Based On 2000 Census	Estimated 2017 Data Based On 2014 Data	Health Centre	Population Surveyed	House Holds Surveyed	Nets Issued	Date Of Distribution			Bmobile		Houses With Radios	Radio Networks	Comment
8	KAMAN	Kamanakor	1,776 1,776	1,422 731	llahita SHC	1,489 692	290 140	752 353	04.12.17	1	1	0	0	78 40	95.3 FM	Road
9	SUNUH	Kamanakor 2	NEW 1,955	691 1,736	llahita SHC	797 1,748	150 350	399 877	04.12.17	1 3	1 2	0	0	38 126	95.3 FM	Road
		Sunuhu 1	1,158	982	Ilahita SHC	963	200	484	04.12.17	1	1	0	0	70	95.3 FM	Road
		Sunuhu 2 Numuku Pri/School	797 NEW	685 69	llahita SHC	785	150	393	04.12.17	1	1	0	0	56	95.3 FM	Road School closed down
10	MUI 1		1,439	1,422		1,372	257	687	04.40.47	3	3	0	0	73	05.0.514	Deed
		Mui 1 Mui 2	519 495	408 535	llahita SHC	316 614	71 106	158 307	04.12.17 04.12.17	1	1	0	0	12 35	95.3 FM 95.3 FM	Road Road
11	UTAMU	Mui 3	424 1,359	479 1,415	llahita SHC	442 1,482	80 272	222 744	04.12.17	1 3	1	0	0	26 88	95.3 FM	Road
	UTAIVIO	Ingamblis	825	457	llahita SHC	438	77	219	04.12.17	1	1	0	0	27	95.3 FM	Road
		Ingamblis 2 Utamup	NEW 534	378 580	Ilahita SHC	480 564	94 101	243 282	04.12.17 04.12.17	1	1	0	0	19 42	95.3 FM 95.3 FM	Road Road
12	ILAHITA	A 1	1,415	1,217		1,126	250	572		4	4	0	0	50		
		Ilahita 6 Ilahita 1	384 613	256 556	Ilahita SHC	259 481	59 100	130 243	04.12.17 04.12.17	1	1	0	0	6 36	95.3 FM 95.3 FM	Road Road
		llahita 2	417	349	Ilahita SHC	293	64	149	04.12.17	1	1	0	0	6	95.3 FM	Road
13	ILAHITA	Hiesy Pri/School A 3	NEW 1,405	55 1,289	Ilahita SHC	93 1,198	27 254	50 601	04.12.17	2	2	0 0	0	2 55	95.3 FM	Road
		llahita 3	891	842 447	Ilahita SHC	736	151	369 232	04.12.17 04.12.17	1	1	0	0	29	95.3 FM	Road Road
14	ALBINA	Ilahita 7 AMA 2	515 1,244	1,186	llahita SHC	462 1,044	103 231	523	04.12.17	2	1 2	0 0	0	26 88	95.3 FM	Roau
		Albinama 2 Albinama 3	577 668		Albinama SHC2 Albinama SHC2	495 549	99 132	248 275	03.12.17 03.12.17	1	1	0	0	43 45	95.3 FM 95.3 FM	Road Road
15	ILAHITA	A 4	1,050	884		912	152	456		2	2	0	0	56		
		Ilahita 5 Ilahita 4	405 645	352 533	Ilahita SHC	412 500	51 101	206 250	04.12.17 04.12.17	1	1	0	0	20 36	95.3 FM 95.3 FM	Road Road
16	NUMAN	NGU	972	731		695	164	349		2	2	0	0	35		
		Numangu Ulahimabel	503 468		Albinama SHC2 Albinama SHC2	352 343	84 80	177 172	03.12.17 03.12.17	1	1	0	0	17 18	95.3 FM 95.3 FM	Road Road
17	TAUNA	NGAS	1,373	1,429		1,216	231	609		2	2	0	0	54		Deed
		Endipi Taunangas	720 653	741 689	Brugam HC Brugam HC	732 484	146 85	366 243	08.12.17 08.12.17	1	1	0	0	40 14	95.3 FM 95.3 FM	Road Road
MAD	DIK V W	ORA RURAL	27,438	0 30,428		30,243	5,298	14,953		52	48	0	0	4,192	48	
	KLABU	1	1,230	1,287		1,224	218	600		1	1	0	0	74		
2	KLABU	Klabu 1	1,230 578	1,287 873	Maprik Hos2	1,224 701	218 115	600 345	21.11.17	1 2	1	0 0	0	74 83	FM/AM	Road
		Klabu 2	578	717	Maprik Hos2	701	115	345	22.11.17	1	1	0	0	83	FM/AM	Road
3	JAME	Klabu Pri/School	NEW 1,209	156 1,169	Maprik Hos2	1,556	225	763		3	3	0	0	226		School Close
		Bartga	104 588	129	Maprik Hos2	145	24	71	05.12.17	1	1	0	0	8	FM/AM FM/AM	1 Hr Trek Road
		Jame Lonem	518	555 484	Maprik Hos2 Maprik Hos2	832 579	124 77	408 284	03.12.17 04.12.17	1	1	0	0	137 81	FM/AM	Road
4	NIAMIK	(UM Balaguil	1,905 411	2,049 509	Maprik Hos2	1,965 353	314 67	965 173	04.12.17	4	4	0	0	432 154	FM/AM	1 Hr Trek
		Imbiap	277	296	Maprik Hos2	334	86	164	04.12.17	1	1	0	0	117	FM/AM	Road
		Eluwata/Mipil Niamikum	147 1,071	262 982	Maprik Hos2 Maprik Hos2	120 1,158	14 147	60 568	08.12.17 04.12.17	1	1	0	0	11 150	FM/AM FM/AM	4 Hr Trek Road
5	KUMINI	IMBIS 1	956	1,120		1,113	233	546		1	1	0	0	224		
6	KUMINI	Kuminimbis 1 IMBIS 2	956 1,364	1,120 1,259	Maprik Hos2	1,113 1,280	233 252	546 630	27.11.17	1 2	2	0 0	0	224 272	FM/AM	Road
		Kuminimbis 2	1,364 NEW	1,198 61	Maprik Hos2 Maprik Hos2	1,233 47	242	607	27.11.17 27.11.17	1	1	0	0	246 26	FM/AM FM/AM	Road Road
7	NAGIPA	Kuminimbis Pri/School AIM	711	763	мартік ноsz	751	10 137	23 369	27.11.17	1 1	1	0 0	0	26 129	FIVI/AIVI	Roau
8	NELIKU	Nagipaim	711 1,717	763 939	Maprik Hos2	751 1,055	137 160	369 518	01.12.17	3	2	0	0	129 185	FM/AM	1 Day Trek
	· vee					1,000	100	0.0					Ū			
		Serikum Nelikum 2	397 636	265 214	Maprik Hos2 Maprik Hos2	387	62	190	27.11.17	1	1	0	0	52	FM/AM	Included Under Ward 18-Ward 3 Road
	MADDII	Nelikum 3	685	459	Maprik Hos2	668	98	328	27.11.17	1	1	0	0	133	FM/AM	Road
9	MAPRI	Maprik 1	1, 741 1,117	2,039 911	Maprik Hos2	1,961 1,050	277 147	962 514	05.12.17	1	1	0	0	262 93	FM/AM	Road
10	KINBAN	Maprik 2	625 1, 534	1,128 1,046	Maprik Hos2	911 931	130 125	448 467	04.12.17	1 2	1 1	0	0	169 74	FM/AM	Road
		Kinbangua	726	436	Maprik Hos2	931	125	467	23.11.17	1	1	0	0	74	FM/AM	Road
		Bainyik DPI	808	610	Maprik Hos2					1						Included under Ward 18-Ward 4
11	WORA	,	2,003	1,013		1,483	299	742	05 40 17	3	3	0	0	76	EN4/AN4	Road
		Nukakum Serandu	435 311	248 235	Maprik Hos2 Maprik Hos2	441 337	100 69	217 166	05.12.17 05.12.17	1	1	0	0	50 0	FM/AM FM/AM	Road
12	GWELII	Wora	1,257 2,339	530 2,556	Maprik Hos2	705 2,405	130 435	359 1,229	05.12.17	1 3	1 3	0	0	26 237	FM/AM	Road
12	CTYLL	Gwelikum 1	876	1,073	Maprik Hos2	871	178	462	22.11.17	1	1	0	0	0	FM/AM	Road
		Gwelikum 2 Nerikim	793 669	800 682	Maprik Hos2 Maprik Hos2	918 616	145 112	467 300	22.11.17 22.11.17	1	1	0	0	145 92	FM/AM FM/AM	Road Road
13	GATNIK	KUM	1,528	1,613	-	1,706	316	836		4	4	0	0	164		
-		Gatnikum Nindiko	750 304	593 289	Maprik Hos2 Maprik Hos2	893 312	160 55	437 153	22.11.17 22.11.17	1	1	0	0	103	FM/AM FM/AM	Road Road
		Samgik	473 NEW	493	Maprik Hos2	492	100	241 5	22.11.17	1	1	0	0	60	FM/AM FM/AM	Road Road
14	AUPIK	Mairowi Pri/School	1,384	239 1,438	Maprik Hos2	1,447	287	714	22.11.17	3	3	0	0	1 195		
		Aupik 1 Aupik 2	841 543	757 499	Maprik Hos2 Maprik Hos2	945 431	175 98	468 211	25.11.17 25.11.17	1	1	0	0	109 85	FM/AM FM/AM	Road Road
		Aupik Pri/School	NEW	182	Maprik Hos2	71	14	35	25.11.17	1	1	0	0	1	FM/AM	Road
15	LEHING	GA Apelinga	2,402 899	2,040 549	Maprik Hos2	1,767 507	350 100	868 250	29.11.17	5	5	0	0	259 99	FM/AM	Road
		Lehinga 1	889	383	Maprik Hos2	535	100	263	29.11.17	1	1	0	0	70	FM/AM	Road
		Lehinga 2 Wanginga	615 NEW	563 293	Maprik Hos2 Maprik Hos2	248 256	47 55	122 125	29.11.17 29.11.17	1	1	0	0	16 46	FM/AM FM/AM	Road Road
	NINCAL	Saunembeh	NEW	252 1,874	Maprik Hos2	221 1,705	48 351	108 836	29.11.17	1 5	1 5	0	0	28 162	FM/AM	Road
16		LIMRI	1 607													
16	MINGAL	LIMBI Ningalimbi 1 Ningalimbi 2	1,697 499 851	505 732	Ilahita SHC2 Ilahita SHC2	415 735	91 142	203	23.11.17 23.11.17	1	1	0	0	46 48	FM/AM FM/AM	Road Road

LLG	WARD	VILLAGE	Estimated 2017 Data Based On 2000 Census	Estimated 2017 Data Based On 2014 Data	Health Centre	Population Surveyed	House Holds Surveyed	Nets Issued	Date Of Distribution	Village	Digicel	Bmobile	Citifon	Houses With Radios	Radio Networks	Comment
		Ningalimbi 3	347	261	Ilahita SHC2	308	62	152	23.11.17	1	1	0	0	39	FM/AM	Road
		Mamalimbi	NEW	343	Ilahita SHC2	210	48	103	23.11.17	1	1	0	0	23	FM/AM	Road
		Kwangiatama Pri/School	NEW	33	Ilahita SHC2	37	8	18	23.11.17	1	1	0	0	6	FM/AM	Road
17	SERA		954	988		1,016	170	509		2	2	0	0	0		
		Serakikium 1	480	504	Ilahita SHC2	411	70	206	22.11.17	1	1	0	0	0	FM/AM	Road
		Serakikum 2	475	484	Ilahita SHC2	605	100	303	22.11.17	1	1	0	0	0	FM/AM	Road
18	MAPRI	K URBAN	2,186	6,364		6,177	1,034	3,054		6	5	0	0	1,138		
		Maprik	2,186	0	Maprik Hos2					1						Road
		Ward 1	NEW	1,250	Maprik Hos2	790	101	387	03.12.17	1	1	0	0	154	FM/AM	Road
		Ward 2	NEW	594	Maprik Hos2	824	144	404	03.12.17	1	1	0	0	267	FM/AM	Road
		Ward 3	NEW	1,251	Maprik Hos2	1,197	200	610	03.12.17	1	1	0	0	183	FM/AM	Road
		Ward 4	NEW	1,260	Maprik Hos2	1,016	188	508	03.12.17	1	1	0	0	178	FM/AM	Road
		Ward 5	NEW	2,009	Maprik Hos2	2,350	401	1,145	03.12.17	1	1	0	0	356	FM/AM	Road
				0												
		MAUI RURAL	22,194			21,136	4,845	10,753		38	38	0	0	1,155	38	
1	KOMB		1,701	1,449		1,673	339	872		3	3	0	0	110		
		Kombikum 1	795	698		679	131	361	07.12.17	1	1	0	0	54	93.5 FM	Road
		Kombikum 2	481	446		483	98	240	07.12.17	1	1	0	0	7	93.5 FM	Road
		Kombikum 3	425	306	Kombikum HC	511	110	271	07.12.17	1	1	0	0	49	93.5 FM	Road
2	GWAR		1,577	1,781		1,671	340	857		3	3	0	0	81		
		Gwarip 1	464	470	Kombikum HC	423	93	219	07.12.17	1	1	0	0	6	93.5 FM	Road
		Gwarip 2	309	286	Kombikum HC	373	68	201	07.12.17	1	1	0	0	21	93.5 FM	Road
		Yangisaku	805	1,025	Kombikum HC	875	179	437	07.12.17	1	1	0	0	54	93.5 FM	Road
3	BENG		878	973		1,032	293	529		2	2	0	0	64		
		Bengrakum 1	374	455	Kombikum HC	487	143	248	07.12.17	1	1	0	0	30	93.5 FM	Road
		Bengrakum 2	503	517	Kombikum HC	545	150	281	07.12.17	1	1	0	0	34	93.5 FM	Road
4	YAUNJ		1,243	1,257		1,138	248	575		2	2	0	0	96		
		Yaunjange 1	378	902	Roma SHC	756	166	382	08.12.17	1	1	0	0	43	93.5 FM	Road
		Yaunjange 2	865	355	Roma SHC	382	82	193	08.12.17	1	1	0	0	53	93.5 FM	Road
5	SUAMI		844	783		714	170	365		3	3	0	0	36		
		Suambukun 1	398	354	Roma SHC	355	88	187	08.12.17	1	1	0	0	16	93.5 FM	Road
		Suambukun 2	363	353	Roma SHC	303	67	151	08.12.17	1	1	0	0	17	93.5 FM	Road
		Roma Miss.Stn	83	76	Roma SHC	56	15	27	08.12.17	1	1	0	0	3	93.5 FM	Road
6	KWIME		1,614	1,582		1,614	374	804		3	3	0	0	82		
		Kwimbu 1	739	664	Roma SHC	742	135	353	08.12.17	1	1	0	0	41	93.5 FM	Road
		Kwimbu 2	682	774	Roma SHC	695	200	361	08.12.17	1	1	0	0	33	93.5 FM	Road
		Kwimbu 3	193	144	Roma SHC	177	39	90	08.12.17	1	1	0	0	8	93.5 FM	Road
7	MALBA		1,631	1,533		1,443	327	734		2	2	0	0	55		B I
		Malba 1	924	829	Ulupu SHC	773	186	399	04.12.17	1	1	0	0	16	93.5 FM	Road
		Malba 2	707	704	Ulupu SHC	670	141	335	04.12.17	1	1	0	0	39	93.5 FM	Road
8	ULUPL		1,768	1,945	0110	1,833	417	915	04.40.47	3	3	0	0	79	00.5.514	Dead
		Aunyalim 1	363	505	Ulupu SHC	451	106	206	04.12.17	1	1	0	0	22	93.5 FM	Road Road
		Aunyalim 2	699	807	Ulupu SHC	697	172	362	07.12.17	1	1	0	0	32	93.5 FM	
_	V/A1 A1	Ulupu	706	632	Ulupu SHC	685	139	347	05.12.17	1	1	0	0	25	93.5 FM	Road
9	YALAH		911	995	Illusi: CHC	1,028	234	525	05 10 17	2	2	0	0	58	02 5 514	Dood
		Nambenagu Yalahine	413 499	434 560	Ulupu SHC Ulupu SHC	472	99	234	05.12.17	1	1	0	0	18	93.5 FM	Road Road
10	YAMIL		1,431	1,440	опири опс	556	135 376	291	05.12.17	3	3	0 0	0	40 113	93.5 FM	Noau
10	TAIVIIL	Yamil 1	1,431 470	1,440 601	Ulupu SHC	1, 405 465		734 255	04 12 17	1		0	0	113 58	02 F EM	Road
	-	Yamil 2	674	583		546	136 141	255	04.12.17 04.12.17	1	1	0	0	31	93.5 FM 93.5 FM	Road
	-	Yamil 3	287	256	Ulupu SHC	394	99	204		1	1	0	0	24	93.5 FM	Road
11	WAIKA		2,242	1,835	опири опс	1,941	531	971	05.12.17	2	2	0	0	36	93.5 FIVI	Noau
- 11	VVAINA	Waikakum 1	683	953	Kombikum HC	850	250	418	06.12.17	1	1	0	0	8	93.5 FM	Road
		Waikakum 2	1,558	882	Kombikum HC	1,091	281	553	06.12.17	1	1	0	0	28	93.5 FM	Road
10	WAIKA	l .	2,007	1,157	ROMBIKUM HC	1,091 1,211	281 275		00.12.17	2		0	0	41	93.3 FIVI	Nuau
12	VVAIINA	Kwatgu	1,117	421	Kombikum HC	515	116	626 255	06.12.17	1	1	0	0	32	93.5 FM	Road
		Waikakum 3	891	736	Kombikum HC	696	159	371	06.12.17	1	1	0	0	9	93.5 FM	Road
12	SAIKIS		1,055	1,026	I COMBINGIN ITO	1,077	243	545	00.12.17	2	2	0	0	8 5	93.3 FIVI	Noau
13	SAINIS	Saikisi 1	750		Kombikum HC	674	143	339	07.12.17	1	1	0	0	37	93.5 FM	Road
		Saikisi 2	304	277	Kombikum HC	403	100	206	07.12.17	1	1	0	0	48	93.5 FM	Road
1.4	DUMBI		1,120		Kombikum HC		234		07.12.17						93.5 FIVI	Nuau
14	OUNBI	Dumbit 1	546	681	Roma SHC	1,120 682	144	552 341	08.12.17	1	1	0	0	78 51	02 F EM	Road
	-	Dumbit 1	574	452	Roma SHC	438	90		08.12.17	1	1		0	27	93.5 FM 93.5 FM	Road
1 <i>F</i>	YENIG		1,556	1,785	Nullia STIC	1,467	325	211 761	00.12.17	2	2	0 0	0	62	93.5 FIVI	Noau
10	ILINIG		789	899	Kombikum HC	663			06 10 17	1					02 F EM	Road
		Naramgo Yenigo	789	899	Kombikum HC	804	145	346 415	06.12.17	1	1	0	0	25 37	93.5 FM 93.5 FM	Road
16	MENDI		615		ROMBIKUM HC	769	180 119	388	06.12.17	2	2	0 0	0	79	93.3 FIVI	Noau
10	MICINU	Chologun	218	298	Ulupu SHC	356	119 55	388 179	04.12.17	1	1	0	0	39	93.5 FM	Road/Trekking
	-	Mendiamin	397	546	Ulupu SHC	413	64	209	04.12.17	1	1	0	0	40	93.5 FM	Road/Trekking
		INICHUIAHIII	397	546	Olupu STC	413	04	209	U4.12.17			U	U	40	90.0 FIVI	Noau/ Herring

ANNEX THREE

EAST SEPIK PROVINCE WEWAK DISTRICT POPULATION 2017 LLIN REPORT SUMMARY SHEET

		VILLAGE	Estimated 2017 Data Based On 2000 Census	Estimated 2017 Data Based On 2014 Data	Health Centre	Population Surveyed	House Holds Surveyed		Date Of Distribution			Bmobile	Citifon	Houses With Radios	Radio Networks	Comment
	NAK DA	AGUA RURAL	107,564 26,455	107,564 24,886		112,395 23,241	19,164 4,583	54,968 11,462		316 67	227 56	78 0	0	7,706 1,104	256 65	
	HAWA		2,867	2,919		23,241	4,583 564	1,355		6	5	0	0	272	65	
		Numbotui	390	321	Boiken HC	188	41	90	06.12.17	1	0	0	0	28	NBC Wewa	Road
		Kambanumbo	740	811	Boiken HC	772	150	384	09.12.17	1	1	0	0	60	NBC Wewa	Road
		Tangugle	126	170	Boiken HC	233	50	116	09.12.17	1	1	0	0	28	NBC Wewa	Road
		Singang	301	252	Boiken HC	213	49	103	06.12.17	1	1	0	0	40	NBC Wewa	Road Road
		Parom Hawain Stn	1,172 138	1,067 297	Boiken HC Boiken HC	1,101 297	225 49	520 142	09.12.17 09.12.17	1	1	0	0	91 25	NBC Wewa	Road
2	NIMIE		372	377	BUINETTTIC	189	50	90	09.12.17	1	1	0	0	14	NDC Wewa	Road
	+	Nimiegin	372	377	Wewak UC	189	50	90	01.12.17	1	1	0	0	14	NBC Wewa	Road
3	ARIN \	SURUMBA	918	866		929	265	447		3	0	0	0	119		
		Surumba	372	277	Boiken HC	262	48	125	30.11.17	1	0	0	0	11	NBC Wewa	Road
		Kuarombo	227 320	248 340	Boiken HC Boiken HC	269 398	67 150	128 194	06.12.17	1	0	0	0	50 58	NBC Wewa NBC Wewa	Road Road
4	PENJE	Mapawia N \ PERINGA	940	807	DOIKEII FIC	841	175	412	06.12.17	4	2	0	0	119	NDC Wewa	Noau
		Nimieguai	96	117	Boiken HC	127	25	60	12.12.17	1	1	0	0	23	NBC Wewa	Road
		Peringa	345	274	Boiken HC	250	50	120	07.12.17	1	1	0	0	21	NBC Wewa	Road
		Penjen	378	335	Boiken HC	329	73	158	07.12.17	1	0	0	0	61	NBC Wewa	Road/Trek
	0.00	Jambirambe	121	81	Boiken HC	135	27	74	27.11.17	1	0	0	0	14	NBC Wewa	Road
5	SIKO /	WANJO Isiro	927	738 134	Wewel IIC	501 209	99 49	240 100	07 12 17	2 1	0	0	0	6	NBC Mana	Road/Trek
		Siro Wanjo	200 726	134 605	Wewak UC Wewak UC	209	50 50	100	07.12.17 09.12.17	1	0	0	0		NBC Wewa NBC Wewa	Road/Trek
6	BOIKIN		1,461	1,476		1,436	285	679	55.12.11	6	6	0	0	62	***6wa	, toda, non
	L	Kuapun	276	300	Boiken HC	300	67	141	08.12.17	1	1	0	0	4	NBC Wewa	Road
		Kurupie	291	304	Boiken HC	268	55	128	09.12.17	1	1	0	0		NBC Wewa	Road
		Kaiembe	219	255	Boiken HC	358	69	168	08.12.17	1	1	0	0	12	NBC Wewa	Road
	!	Ingo	313	333	Boiken HC	292	53	137	08.12.17	1	1	0	0	14	NBC Wewa	Road Road
		Paja Boikin miss.c/sch	274 89	217 67	Boiken HC Boiken HC	138 80	27 14	66 39	08.12.17 06.12.17	1	1	0	0	21 11	NBC Wewa	Road
7	KARAV		1,268	924	DolkeriTiC	901	199	424	00.12.17	4	3	0	0	28	VDC VVewa	Nodu
		Karawap	461	336	Boiken HC	351	91	165	09.12.17	1	0	0	0	8	NBC Wewa	Road
		Kawanumbo	525	218	Boiken HC	134	30	62	11.12.17	1	1	0	0		NBC Wewa	Road
		Majuom	222	164	Boiken HC	179	28	85	29.11.17	1	1	0	0	18	NBC Wewa	Road
	VOL	Karawap Pltn	61	207	Boiken HC	237	50	112	09.12.17	1	1	0	0	2 54	NBC Wewa	Road
Ö	YOU	You Island	1,421 148	1,563 172	Boiken HC	1,451 150	266 26	686 70	03.12.17	4	1	0	0	15	NBC Wewa	Boat
		You no.2-Kringring	496	646	Boiken HC	599	100	282	08.12.17	1	1	0	0	13	NBC Wewa	Road
		Utupunim	451	355	Boiken HC	345	74	164	10.12.17	1	1	0	0	12	NBC Wewa	Road
		Utugoi	326	390	Boiken HC	357	66	170	08.12.17	1	1	0	0	14	NBC Wewa	Road
9	KARAS	SAU [EST]	891	778		738	161	347		2	1	0	0	19		
		Karasau Island	799	755 23	Boiken HC Boiken HC	738	161	347	01.12.17	1	1	0	0	19	NBC Wewa	Boat Included under Karasau Is.
10	BANAK	Karasau C/Sch (\HOGI	92 1,455	1,358	DOIKEII FIC	1.496	377	785		1 6	6	0	0	136		included under Narasad is.
10	D) ((4) ((Banak	256	178	Dagua HC	194	48	97	08.12.17	1	1	0	0	40	NBC	Road
		Hogi	476	470	Dagua HC	488	97	248	06.12.17	1	1	0	0	14	NBC	Road
		Kwangen	254	163	Dagua HC	148	36	75	08.12.17	1	1	0	0	9	NBC	Road
		Humunduo	230	190	Dagua HC	185	100	120	06.12.17	1	1	0	0	5	NBC	Road
		Walandoum Banak Com.Sch	202 37	321 36	Dagua HC Dagua HC	290 191	54 42	146 99	08.12.17 08.12.17	1	1	0	0	32 36	NBC NBC	Road Road
11	BOGUI	MATAI \ WAUTOGIK	789	621	Dagua FIC	466	99	240	00.12.17	2	2	0	0	43	INDC	rtodu
		Bogumatai	456	344	Dagua HC	201	49	107	06.12.17	1	1	0	0	12	NBC	Road
		Wautogik	333	277	Dagua HC	265	50	133	06.12.17	1	1	0	0	31	NBC	Road
12	DOGUI		859	834		776	136	395		2	2	0	0	71		
		Dogur	695	628	Dagua HC	527	95	263	03.12.17	1	1	0	0	42	NBC	Road Road
13	WOGIN	Dagua Mission	165 832	206 725	Dagua HC	249 561	41 109	132 283	03.12.17	1 2	1 1	0	0 0	29 19	NBC	Ruau
10	VVCCII	Woginara 1	715	702	Dagua HC	561	109	283	06.12.17	1	1	0	0	19	NBC	Road
		Woginara Com Sch	118	23	Dagua HC					1			_			coved under Woninara 1
14	WOGIN		668	666		678	97	338		1	1	0	0	18		
		Woginara 2	668	666	Dagua HC	678	97	338	06.12.17	1	1	0	0	18	NBC	Road
15	SAPUA		1,063 1,063	771 771	Dogue IIO	598 598	100 100	299 299	00 40 47	1	1	0	0	7	NBC	Road
16	URIP	Sapuain	1,063	380	Dagua HC	338	100 54	1 67	08.12.17	1	1	0	0	0	INDC	Nuau
		Urip	491	380	Dagua HC	338	54	167	02.12.17	1	1	0	0	0	NBC	Road
17	MAKO		585	647	Ü	579	94	289		1	1	0	0	17		
		Makopin	585	647	Dagua HC	579	94	289	03.12.17	1	1	0	0	17	NBC	Road
18	MAGUI		713	776		967	150	475		2	2	0	0	4	N.D.O	D
		Maguer Sibigin	299 414	312 464	Dagua HC Dagua HC	641 326	100 50	313 162	02.12.17 02.12.17	1	1	0	0	0	NBC NBC	Road Road
10	SMAIN	Subigen/Nagihe	1,223	1,222	Dagua HC	1,238	213	621	02.12.17	2	2	0	0	2	INDC	Nodu
10		But	461	476	Dagua HC	547	90	276	04.12.17	1	1	0	0	0	NBC	Road
		Smain	762	745	Dagua HC	691	123	345	07.12.17	1	1	0	0	2	NBC	Road
20	LOWA		1,954	2,074		1,445	270	719		4	4	0	0	21		
		Kuminim	459	724	Dagua HC	444	79	222	04.12.17	1	1	0	0	10	NBC	Road
		Lowan 2	442	417 639	Dagua HC	426 407	84	212	04.12.17	1	1	0	0	0	NBC NBC	Road Road
		Lowan 3 Lowan Com.Sch	831 222	639 294	Dagua HC Dagua HC	407 168	80 27	201 84	04.12.17 04.12.17	1	1	0	0	0 11	NBC	Road
21	KAUK \	\ BALAM	1,720	1,358	Dagua I IO	1,255	229	628	V7.14.11	4	4	0	0	14	INDO	Nouv
		Balam	681	365	Dagua HC	278	50	139	04.12.17	1	1	0	0	0	NBC	Road
		Kauk	859	764	Dagua HC	544	97	272	04.12.17	1	1	0	0	7	NBC	Road
		Giligamok	92	69	Dagua HC	175	40	88	04.12.17	1	1	0	0	7	NBC	Road
_	00:	Bai Mission	87	160	Dagua HC	258	42	129	04.12.17	1	1	0	0	0	NBC	Road
22	sowo		2,184	2,026	Dogue IIO	2,269 319	439	1,149	04 40 47	5 1	5	0	0	48	NBC	Road
		Arohimi Misuam	328 513	367 449	Dagua HC Dagua HC	319 476	48 99	159 237	04.12.17 04.12.17	1	1	0	0	0	NBC	Road
		Sowom Pr School	313	443	Dagua HC Dagua HC	100	19	50	04.12.17	1	1	0	0	0	NBC	Nouv
		Sowom	597	556	Dagua HC	722	126	378	04.12.17	1	1	0	0	0	NBC	Road
		Sowom Sett.	747	654	Dagua HC	652	147	325	04.12.17	1	1	0	0	48	NBC	Road
	KOTAI		283	310		284	52	142		1	1	0	0	0		

Company	LLG	WARD	VILLAGE	Estimated 2017 Data Based On 2000 Census	Estimated 2017 Data Based On 2014 Data	Health Centre	Population Surveyed	House Holds Surveyed	Nets Issued	Date Of Distribution	Village	Digicel	Bmobile	Citifon	Houses With Radios	Radio Networks	Comment
Color						Dagua HC				03.12.17						NBC	Road
March Marc	24	KUBRE				Dagua HC				02.12.17						NBC	Road
No. 1995 1996 1	TUD	IDILBI		0	0	J				-	F0	40					
Note			JKAL										•			41	
Section 1,000 1,																	
Security Security	2	FORO				Wewar OC2				07.02.18						FIVI	Noau
Managame																	
Force 10				294		Wewak UC2	323	51							12		Road
1 1 1 1 2 2 2 2 0 0 2 2 0 0	-										1						
Color Colo	3	KEP		858	973		998	136	454		3	3	0	0	55		
Comment	-		•														
Manuser			Balik/Kep 2	294	317		342	50	162		1	1	0	0	16		Road
Section Sect	4	SUANA				Wewak UC2				06.02.18						FM	Road
Sampar 350 381 Weath Lot 20 461 462 415 1 1 0 0 0 0 0 1 PM Door	_	CAMAC				Wewak UC2				06.02.18						FM	Road
Color March Marc	5	SAMAF				Wewak UC2				14.02.18						FM	Boat
Waredwest 100 104 Transport 251 31 137 01.27 1 1 0 0 6 Florid Flo	6	IDAD	Samap 2			Wewak UC2				14.02.18						FM	Boat
Types		טאטי		160	184		281	31	137		1	1	0	0	6		
Trends	\vdash																
O'AUGUS 150	7	TRING		493	543		471	80	217		2	2	0	0	54		
B MALORIAN 1988 179 Trumpur 15 299 195 144 2 2 0 9 18 Malorian 15 15 15 15 15 15 15 1	\vdash																
No. No.	8	YAUGI	BA	698	775		679	135	399		4	2	0	0	98		
More	\vdash																
SPANAREP 438 SS			Morai	81	142	Tumurau HC											
Number 288 307 Turnstan K 201 172 061 177 1 1 0 0 0 52 PM Road	9	NUMAF				Tumurau HC	591	104	274			2	0	0	92		Included under Yaugiba
10 NovAre 10 NovAre 172 151 Turnusu HC 167 77 80 85 177 1 1 0 0 151 NovAre 172 176 Turnusu HC 136 31 77 80 85 127 1 1 0 0 151 NovAre 172 176 Turnusu HC 136 31 77 80 127 71 1 1 0 0 151 NovAre 172				288	307		374				1	1			52		
Sering	10	KINYAF				Tumurau HC				08.12.17						FM	Road
Move																EM	
11 KANDAI	-			172													
Dagwel	11	KANDA		710		Tumurau HC										FM	New Village
Walespe		KANDA		279	439	Tumurau HC	383	65	177			0		0	0		
12 MINCHAGAI	-																
Kauper	12	MUNDA	AGAI	538	501		654	108	301	0	3	3	0	0	87		
Mundarqua 328 306 Tumurau HC 391 66 180 00 1217 1 1 0 0 57 FM Road 130 Wawst 1 587 521 602 112 230 0 4 3 0 0 52	-																
Wawat 2			Mundangai	328	308	T	391	66	180	09.12.17	1	1	0	0	57	EN4	DI
Wawar 2	13	WAWA				Tumurau HC										FM	Road
Tusinge			Wawat 2	160	210	Tumurau HC	223	49	108	08.12.17		1	0	0	16	FM	
Yamban							198	32	86	08.12.17		1	0	0	29	FM	
15 MANDE	14	YAMBA	AN			T				07.40.47							Dood
Tumeru 2	15	MAMBE				Tumurau no				07.12.17							
Manche 269 300 Turnura HC 320 59 153 07.12.17 1 1 0 0 52 Road																	Road
Bugain			Manbe	269	300		320	59	153		1	1	0	0	52		Road
17 SINAMBLA11	16					Wewak UC2				06.02.18						FM	
Sinamblai 2	17		BLAI 1	737	793		792	144	367		3	1	0	0	39		
Taul	\vdash																
Manuwara			Taul	284	343		343	51	149		1	0	0	0	0		
Samowia 267 304 Tumurau HC 357 57 166 07.12.17 1 1 0 0 57 Road	18	IVIANU\				Tumurau HC				07.12.17						FM	
19 SIR																FM	
Daden	19	SIR		372	434		414	76	212		3	3	1	0	16		
Sikan 109 144 Wewak Uc2 155 29 74 14.02.18 1 1 1 0 12 FM Road																	
Putanda 348 0 Tumurau HC 125 24 100 06.12.17 1 1 0 0 0 0 FM Road			Sikan	109	144		155	29	74		1	1	1	0	12		
Numbingo	20	PUTAN				Tumuran HC				06.12.17						FM	Road
PARPUR			Numbingo	138	127	Tumurau HC					1						
Parpur	21	PARPI				Tumurau HC				06.12.17						FM	Road
New Control			Parpur	230	284		216	36	98		1	1	0	0	16		
New Nation New			Jumur	202		Tumurau HC	155	27	72	υ9.12.17	1	1	0	0	13	FM	Koad
Kulkirap					13,647											59	
2 BIEM 2 1,004 819 Koil HC 775 117 392 04.12.17 1 1 0 0 20 NBC Madan Boat 3 KADOWAR 730 586 604 117 284 1 1 0 0 5 5	1					Koil HC				04.12.17						NBC Madans	Boat
3 KADOWAR 730 586 604 117 284 1 1 0 0 5 Kadowar 730 586 Koil HC 604 117 284 03.12.17 1 1 0 0 5 BC East Sep Boat 4 RUPRUP 1 513 524 554 104 269 2 2 0 0 12 Gainai 356 292 Koil HC 321 60 155 02.12.17 1 1 0 0 8 BC East Sep Boat Tabel 156 232 Koil HC 233 44 114 02.12.17 1 1 0 0 4 BC East Sep Boat 5 RUPRUP 2 350 292 304 71 146 1 0 0 0 25	2	BIEM 2		1,004	819		775	117	392		1	1	0	0	20		
Kadowar 730 586 Koii HC 604 117 284 03.12.17 1 1 0 0 5 BC East Sep Boat	3					Koll HC				υ4.12.17						NBC Madang	BOST
Gainai 356 292 Koil HC 321 60 155 02.12.17 1 1 0 0 8 BC East Sep Boat Tabel 156 232 Koil HC 233 44 114 02.12.17 1 1 0 0 4 BC East Sep Boat 5 RUPRUP 2 350 292 304 71 146 1 0 0 0 25			Kadowar	730	586	Koil HC	604	117	284	03.12.17	1	1	0	0	5	IBC East Sep	Boat
Tabel 156 232 Koil HC 233 44 114 02.12.17 1 1 0 0 4 IBC East Sep Boat 5 RUPRUP 2 350 292 304 71 146 1 0 0 0 25	4	KUPKL				Koil HC				02.12.17						IBC East Sep	Boat
		ימפו ום		156		Koil HC	233	44	114				0		4		Boat
1 1 0 0 0 23 Inc Last Sept Doct	_ 5	NUPKL	Katamon	350 350		Koil HC	304 304	71 71	146 146	03.12.17	1	0	0	0		IBC East Sep	Boat

LLG	WARD	VILLAGE	Estimated 2017 Data Based On 2000 Census	Estimated 2017 Data Based On 2014 Data	Health Centre	Population Surveyed	House Holds Surveyed	Nets Issued	Date Of Distribution	Village	Digicel	Bmobile	Citifon	Houses With Radios	Radio Networks	Comment
6	WEI		114			149	25	74		1	1	0	0	1		_
7	KOIL 1	Wei	114 318		Koil HC	149 257	25 42	74 129	06.12.17	1	0	0 0	0	6	IBC East Sep	Boat
	KOIL I	Tob	318	249	Koil HC	257	42	129	30.11.17	1	0	0	0	6	IBC East Sep	Boat
8	KOIL 2		900			395	59	199		1	0	0	0	15		
0	VOKIO	Waur 1	900 748	406 745	Koil HC	395 734	59 112	199 360	30.11.17	11	0	0 0	0	15 17	IBC East Sep	Boat
9	VORIO	New Camp	62	35	Koil HC	20	3	9	07.12.17	1	0	0	0	1	IBC East Sep	Boat
		Bariat	81		Koil HC	125	17	63	07.12.17	1	0	0	0	2	IBC East Sep	Boat
-		Job Dab	94 87	94	Koil HC Koil HC	43 125	8 20	21 60	07.12.17 07.12.17	1	0	0	0	3	IBC East Sep IBC East Sep	Boat Boat
		Kinaba	15	42	Koil HC	57	8	27	07.12.17	1	0	0	0	0	IBC East Sep	Boat
		Morok	103	65	Koil HC	53	8	26	07.12.17	1	0	0	0	0	IBC East Sep	Boat
		Falala	79		Koil HC	57	8	28	07.12.17	1	0	0	0	0	IBC East Sep	Boat
		Wuokipror Urao	91 42	84 57	Koil HC Koil HC	93 54	14 6	45 27	07.12.17 07.12.17	1	0	0	0	3	IBC East Sep IBC East Sep	Boat Boat
		Juk	87	83	Koil HC	82	15	41	07.12.17	1	0	0	0	2	IBC East Sep	Boat
40	1/0///0	Street Gabriel c/s	7	40	Koil HC	25	5	13	07.12.17	1	0	0	0	0	IBC East Sep	Boat
10	VOKIO	Baijor	765 156	720	Koil HC	718 110	109 16	357 55	07.12.17	8	0	0	0	26	IBC East Sep	Boat
		Gaa	141	144	Koil HC	144	18	73	07.12.17	1	0	0	0	14	IBC East Sep	Boat
		Koblik	62	59	Koil HC	63	10	31	07.12.17	1	0	0	0	3	IBC East Sep	Boat
\vdash		Gol Maluk	148 44		Koil HC Koil HC	137 73	26 11	67 36	07.12.17 07.12.17	1	0	0	0	3	IBC East Sep IBC East Sep	Boat Boat
		Kananabele	82	48	Koil HC	50	8	25	07.12.17	1	0	0	0	1	IBC East Sep	Boat
		Waur	42		Koil HC	67	10	33	07.12.17	1	0	0	0	1	IBC East Sep	Boat
11	KORAC	Gonami GUR 1	89 182	76 310	Koil HC	74 250	10 50	37 121	07.12.17	1	0	0 0	0	0 9	IBC East Sep	Boat
		Baru	182	310	Kairiru SHC	250	50	121	06.12.17	1	0	0	0	9	tadio Wewa	Boat
12	KORAC		679		IZ. 11 COST	317	68	160	00 10 :-	1	0	0	0	4		Dest
12	SHAGL	Koragur IR	679 585	269 565	Kairiru SHC	317 535	68 99	160 266	06.12.17	2	0	0 0	0	4 2	tadio Wewa	Boat
13	J. 17.0C	Shagur	422	282	Kairiru SHC	262	50	125	06.12.17	1	0	0	0	2	kadio Wewa	Boat
		Gou	163	283	Kairiru SHC	273	49	141	07.12.17	1	0	0	0	0	kadio Wewa	Boat
14	RUMLA	AL Rumlal	679 232	690	Kairiru SHC	751 193	136 36	356 91	06.12.17	4	3	0	0	22	kadio Wewa	Boat
		Surai	210	249	Kairiru SHC	188	36	85	06.12.17	1	1	0	0	7	Radio Wewa	Boat
		Shawir	104	91	Kairiru SHC	139	27	69	06.12.17	1	1	0	0	11	kadio Wewa	Boat
15	SERES	Buruan	133 868	126 986	Kairiru SHC	231 996	37 142	111	06.12.17	5	5	0 0	0	4 52	kadio Wewa	Boat
15	SERES	Chem	200	281	Kairiru SHC	289	44	467 141	06.12.17	1	1	0	0	0	kadio Wewa	Boat
		Seresing	257	298	Kairiru SHC	311	44	139	06.12.17	1	1	0	0	19	Radio Wewa	Boat
		Takar	128	157	Kairiru SHC	134	17	67	06.12.17	1	1	0	0	4	Radio Wewa	Boat
		Street Xaviers Street Johns	210 72	161	Kairiru SHC Kairiru SHC	178 84	28 9	82 38	06.12.17 06.12.17	1	1	0	0	25 4	tadio Wewa tadio Wewa	Boat Boat
16	BRAUN		1,081	1,076		1,063	198	518	00.12.17	5	5	0	0	60	idaio Trono	
		Yawik	283	254	Kairiru SHC	262	48	125	06.12.17	1	1	0	0	6	Radio Wewa	Boat
		Yuwun Brauniek	219 341	223 338	Kairiru SHC Kairiru SHC	206 354	39 62	97 175	06.12.17 06.12.17	1	1	0	0	17 18	kadio Wewa kadio Wewa	Boat Boat
		Cos	69	0	Kairiru SHC	84	17	36	06.12.17	1	1	0	0	1	Radio Wewa	Boat
		Sabar	170	260	Kairiru SHC	157	32	85	06.12.17	1	1	0	0	18	tadio Wewa	Boat
17	MUSH	J 1 Mushu 1	1,186 612	1,278 668	Kairiru SHC	1,195 676	182 93	571 331	05.12.17	5	1	0	0	50 23	tadio Wewa	Boat
		Subabru	269	217	Kairiru SHC	224	34	107	05.12.17	1	1	0	0	18	Radio Wewa	Boat
		Bausum	155	222	Kairiru SHC	209	39	94	05.12.17	1	1	0	0	4	Radio Wewa	Boat
		Worak Mushu C/Sch	140 10		Kairiru SHC Kairiru SHC	86	16	39	05.12.17	1	1	0	0	5	tadio Wewa	Boat Included in Mushulbai
18	MUSH		1,206			1,666	281	791		5	5	1	0	117		
		Bam	313	202	Kairiru SHC	34	16	15	05.12.17	1	1	0	0	3	Radio Wewa	Boat
		Mushu 2 Mushulbai	600 190	496 485	Kairiru SHC Kairiru SHC	394 615	61 100	191 288	05.12.17 05.12.17	1	1	0	0	22 48	kadio Wewa kadio Wewa	Boat Boat
		Failau	103	172	Kairiru SHC	142	25	67	05.12.17	1	1	0	0	24	Radio Wewa	Boat
- 10	10/01/0	Sup 1	674		Kairiru SHC	481	79	230	05.12.17	1	1	1	0	20	tadio Wewa	Boat
19	WALIS	kombi	674 674	567 567	Boikan HC	534 534	105 105	277 277	01.12.17	1	1	1 1	0	19	tadio Wewa	Kairiru HC Catchment
20	WALIS	2	651	505		499	105	248		1	1	1	0	21		
04	TARAV	Kapilai	651	505 3 54	Boikan HC	499	105	248	01.12.17	2	2	2	0	21	kadio Wewa	Kairiru HC Catchment
21	IAKAV	Satem	432 217	193	Boikan HC	311 175	74 40	172 95	01.12.17	1	1	1	0	13	tadio Wewa	Kairiru HC Catchment
		Sumatem	215	160	Boikan HC	136	34	77	01.12.17	1	1	1	0	1	kadio Wewa	Kairiru HC Catchment
M/E14	AK RU	RAI	18,620	21,899		25,445	4,615	12,436		57	54	22	0	2 260	54	
		DGORA	18,620 493	21,899 521		25,445 549	100	269		1	1	32 1	0	2,860 40	34	
		Kambogora	493	521	Passam SHC	549	100	269	02.12.17	1	1	1	0	40	BC WEWA	Road
2	PASSA		651		Door 0110	770	184	377	00.40.47	3	3	3	0	40	IDC WEW	Road
		Soinumbo Poliere	271 246		Passam SHC Passam SHC	387 119	94 40	190 58	02.12.17 02.12.17	1	1	1	0	3 16	BC WEWA	Road
		Kumau	135	90	Passam SHC	264	50	129	02.12.17	1	1	1	0	21	BC WEWA	Road
3	PASSA		1,180		Door OLIO	994	200	487	00.40.47	2	1	1	0	60	IDC WEW	Road
		Passam 1 Kavanumbo	627 553	710	Passam SHC Passam SHC	994	200	487	02.12.17	1	1	1	0	60	BC WEWA	Included Under Passam 1
4	PALIAN	ΛA	595	647		579	114	283		1	1	1	0	90		
		Paliama M.3	595	647 286	Passam SHC	579 240	114	283	02.12.10	1	1	1	0	90	BC WEWA	Road
5	PASSA	M 3 Passam 3	235 235	286	Passam SHC		55 55	117 117	02.12.17	1	1	1 1	0	30	IBC WEWA	Road
6	MARIK		185	298		321	76	157		1	1	1	0	31		
F		Marik	185	298	Passam SHC	321	76	157	03.12.17	1	1	1	0	31	IBC WEWA	Road
7	KREER	Kreer	203 203	654 654	Wewak UC3	661	108 108	312 312	12.02.18	1	1	1	0	81 81	FM	Road
8	MAGO		388	682		1,317	220	655	02.10	1	1	0	0	164		
		Magon	388	682	Wewak UC3	1,317	220	655	12.02.18	1	1	0	0	164	NBC	Road
9	SIMBR	AGU Simbragu	267 267	263	Passam SHC	296 296	63	145 145	04.12.17	1	1	1	0	44	IBC WEWA	Road
10	SUAME		737	649		435	85	227		2	2	0	0	82		
		Suambukau	261	323	Wewak UC3	177	39	91	08.02.18	1	1	0	0	38	FM	Road
11	HAMBE	Nienguanje RAURE	476 111			258 169	46 40	136 83	08.02.18	1	1	0 1	0	44 11	FM	Road
	וטו	- 		100					1	•						

LLG	WARD	VILLAGE	Estimated 2017 Data Based On 2000 Census	Estimated 2017 Data Based On 2014 Data	Health Centre	Population Surveyed	House Holds Surveyed	Nets Issued	Date Of Distribution	J	Digicel	Bmobile	Citifon	Houses With Radios	Radio Networks	Comment
12	MANG	Hambraure ARARA	111 320	196 340	Passam SHC	169 418	40 68	83 200	04.12.17	1	1 1	0	0	11 62	IBC WEWA	Road
		Mangarara	320	340	Wewak UC3	418	68	200	08.02.18	1	1	0	0	62	FM	Road
13	YARAF		758			768	141	379		3	3	0	0	25		
		Yarapi	294	271	Wewak UC3	501	90	245	08.02.18	1	1	0	0	15	FM	Road Road
		Kunai Singani	314 150	407 155	Wewak UC3 Wewak UC3	193 74	39 12	101 33	08.02.18 08.02.18	1	1	0	0	8	FM FM	Road
14	NUMO		410		Wewak 600	403	100	197	00.02.10	1	1	1	0	18	1 101	riodd
		Numoikum	410	552	Passam SHC	403	100	197	04.12.17	1	1	1	0	18	BC WEWA	3-4 Hr Trek
15	URIND		313			318	65	155		1	1	1	0	33		
40	DANC	Urindogum	313	350	Passam SHC	318	65	155	04.12.17	1	1	1	0	33	BC WEWA	3 Hr Trek
16	PANGA	ARIPMA Pangaripma	382 382	394 394	Passam SHC	387 387	98 98	189	02.12.17	1	1	1	0	30	BC WEWA	Road
17	WEWA	AK TOWN	11,391	13,370	r assam one	16,820	2,898	8,204	02.12.11	35	33	18	0	2,019	DO WEWN	riodd
		Brandi	631	200	Wewak UC3	623	86	278	07.02.18	1	1	0	0	5	FM	Road
		Yawasoro Gvt/cp	419	0	Wewak UC3	780	149	379	09.02.18	1	1	0	0	82	NBC	Road
		Yarapos H/Sch	72 419	0	Wewak UC3	88 770	19	41	08.02.18	1	1	0	0	11 100	FM FM	Road Road
-		Koiken Sawarin	644	1,051 1,431	Wewak UC3 Wewak UC3	1,531	129 223	379 704	12.02.18 07.02.18	1	1	1	0	112	FM	Road
		Kremending	247	385	Wewak UC3	301	56	144	12.02.18	1	1	0	0	31	FM	Road
		Megar Yawasoro Settlement		NEW	Wewak UC3	1,069	183	501	10.02.18	1	1	0	0	430	NBC	
		Saure 1	425	470	Wewak UC3	388	88	197	10.02.18	1	1	0	0	31	NBC	Road
		Solongo Sett.	301	0	Wewak UC3	210	40	107	10.02.18	1	1	10	0	25	NBC	Road Road
		Mengar Stt.basis Wariman DPI	383 313	897 0	Wewak UC3 Wewak UC3	1,512 329	198 49	713 123	10.02.18 10.02.18	1	1	0	0	147 48	NBC NBC	Road
-		Yawasoro W/jnct	558	0	Wewak UC3	023	45	120	. 5.52.10	1		Ü			.100	Included under Wom Junctn
		Tangara	333	0	Wewak UC3	273	50	139	09.02.18	1	1	0	0	16	NBC	Road
		Wom	642	661	Wewak UC3	678	118	345	09.02.18	1	1	0	0	42	NBC	Road
<u> </u>	<u> </u>	Works Cmp.Sett.	393	118	Wewak UC3	281	36	138	12.02.18	1	1	0	0	23	FM	Road Road
-	 	Yaramuru Yavago	220 288	234	Wewak UC3 Wewak UC3	211	48	123	09.02.18	1	1	0	0	15	NBC	Road Same as Yawago
-		Wingei	306	0	Wewak UC3	293	50	137	10.02.18	1	1	0	0	46	NBC	Road
		Wingwaiko	145	0	Wewak UC3	211	34	103	10.02.18	1	1	1	0	15	NBC	Road
		Saure 2	168	607	Wewak UC3	458	96	217	10.02.18	1	1	0	0	73	NBC	Road
		Mengar Village	299	483	Wewak UC3	600	100	281	10.02.18	1	1	1	0	90	NBC	Road
		Mengar Stt kaindi	177 873	1,133	Wewak UC3 Wewak UC3	1,024 653	187 100	479 325	10.02.18 09.02.18	1	1	0	0	88 65	NBC NBC	Road Road
		Yawasoro Yawasoro Lease	1,043	1,122	Wewak UC3	1,674	316	903	09.02.18	1	1	0	0	207	NBC	Road
		Wom JnctnYawasoro Settlement	178	652	Wewak UC3	202	50	100	09.02.18	1	1	0	0	10	NBC	Road
		Yawago	251	319	Wewak UC3	84	16	41	09.02.18	1	1	0	0	15	NBC	Road
		Yawago2	0		Wewak UC3	86	13	37	09.02.18	1	1	0	0	12	NBC	Road
		Yawago3	0		Wewak UC3	51	12	24	09.02.18	1	1	0	0	1	NBC	Road Road
-		Yawago4 Yawago5	0		Wewak UC3 Wewak UC3	256 235	48 50	133 129	09.02.18 09.02.18	1	1	0	0	19 1	NBC NBC	Road
		Yarapos	545	520	Wewak UC3	668	100	313	08.02.18	1	1	0	0	85	FM	Road
		Perigem/Moem 2	210		Wewak UC3	237	50	114	12.02.18	1	1	1	0	47	FM	Road
		Moem 2		NEW	Wewak UC3	147	46	121	12.02.18	1	1	1	0	32	FM	
		Moem 1 Nengar	552 356	984 905	Wewak UC3 Wewak UC3	523 374	96 62	257 179	12.02.18	1	1	1	0	40 55	FM	Road Road
		rengai	0	0	Wewak UC3	3/4	02	179	12.02.18	-				55	FM	Noau
WEV	VAK UR		0 34,064	0		35,029	5,001	17,124	12.02.18	74	37	37	0	1,997	77 37	rvoau
WEV		RBAN Ward 1	34,064 2,260	32,542 1,591		35,029 1,592	5,001 221	17,124 799		74 7	37	37	0	1,997 100	37	
		BAN Ward 1 Wewak Hill	0 34,064 2,260 457	0 32,542 1,591 1,591	Wewak UC4	35,029	5,001	17,124	25.02.18	74 7 1	37	37	0	1,997		Road
		BAN Ward 1 Wewak Hill Noresman Avenue	0 34,064 2,260 457 286	0 32,542 1,591 1,591	Wewak UC4 Wewak UC4	35,029 1,592	5,001 221	17,124 799		74 7	37	37	0	1,997 100	37	
		BAN Ward 1 Wewak Hill	0 34,064 2,260 457	0 32,542 1,591 1,591	Wewak UC4	35,029 1,592	5,001 221	17,124 799		74 7 1	37	37	0	1,997 100	37	Road included under Wewak Hill
		BAN Ward 1 Wewak Hill Noresman Avenue Kenna V.C. Avenue Hill Street The Centre	0 34,064 2,260 457 286 173 462	0 32,542 1,591 1,591 0 0	Wewak UC4 Wewak UC4 Wewak UC4 Wewak UC4 Wewak UC4	35,029 1,592	5,001 221	17,124 799		74 7 1 1 1 1	37	37	0	1,997 100	37	Road included under Wewak Hill included under Wewak Hill included under Wewak Hill included under Wewak Hill
		Ward 1 Wewak Hill Noresman Avenue Kenna V.C. Avenue Hill Street The Centre Memorial Drive	0 34,064 2,260 457 286 173 462 182 387	0 32,542 1,591 1,591 0 0 0	Wewak UC4 Wewak UC4 Wewak UC4 Wewak UC4 Wewak UC4 Wewak UC4	35,029 1,592	5,001 221	17,124 799		74 7 1 1 1 1 1 1	37	37	0	1,997 100	37	Road included under Wewak Hill
1		Ward 1 Wewak Hill Noresman Avenue Kenna V.C. Avenue Hill Street The Centre Memorial Drive Scenic Drive	0 34,064 2,260 457 286 173 462 182 387 313	0 32,542 1,591 1,591 0 0 0 0	Wewak UC4 Wewak UC4 Wewak UC4 Wewak UC4 Wewak UC4	35,029 1,592 1,592	5,001 221 221	17,124 799 799		74 7 1 1 1 1 1 1 1	37 1 1	37 1 1	0 0 0	1,997 100 100	37	Road included under Wewak Hill included under Wewak Hill included under Wewak Hill included under Wewak Hill
		Ward 1 Wewak Hill Noresman Avenue Kenna V.C. Avenue Hill Street The Centre Memorial Drive Scenic Drive Ward 2	0 34,064 2,260 457 286 173 462 182 387 313 2,300	0 32,542 1,591 1,591 0 0 0 0	Wewak UC4 Wewak UC4 Wewak UC4 Wewak UC4 Wewak UC4 Wewak UC4	35,029 1,592	5,001 221	17,124 799		74 7 1 1 1 1 1 1	37	37	0	1,997 100	Radio ESP	Road included under Wewak Hill
1		Ward 1 Wewak Hill Noresman Avenue Kenna V.C. Avenue Hill Street The Centre Memorial Drive Scenic Drive	0 34,064 2,260 457 286 173 462 182 387 313	0 32,542 1,591 1,591 0 0 0 0 0 1,892	Wewak UC4	35,029 1,592 1,592 1,592	5,001 221 221 221	17,124 799 799 1,123	25.02.18	74 7 1 1 1 1 1 1 1 1 1 8	37 1 1	37 1 1	0 0 0	1,997 100 100	37	Road included under Wewak Hill
1		Ward 1 Wewak Hill Noresman Avenue Kenna V.C. Avenue Hill Street The Centre Memorial Drive Scenic Drive Ward 2 Island Compound Dagua Road Dagua Road Section 11	0 34,064 2,260 457 286 173 462 182 387 313 2,300 313 146	0 32,542 1,591 1,591 0 0 0 0 1,892 1,892 0 0	Wewak UC4	35,029 1,592 1,592 1,592 2,427 243	5,001 221 221 221 292 30	17,124 799 799 1,123	25.02.18 01.03.18	74 7 1 1 1 1 1 1 1 1 8 1	37 1 1	37 1 1	0 0 0	1,997 100 100 284 30	Radio ESP	Road included under Wewak Hill included under Dagua road included under Dagua road
1		Ward 1 Wewak Hill Noresman Avenue Kenna V.C. Avenue Hill Street The Centre Memorial Drive Scenic Drive Ward 2 Island Compound Dagua Road Dagua Road Dagua Road Section 11 Mongnuil Compound	0 34,064 457,260 457,260 286 462 182 387,313 313 2,300 146 168	0 32,542 1,591 0 0 0 0 0 0 1,892 1,892	Wewak UC4	35,029 1,592 1,592 1,592	5,001 221 221 221	17,124 799 799 1,123	25.02.18	74 7 1 1 1 1 1 1 1 8 1 1 1	37 1 1	37 1 1	0 0 0	1,997 100 100	Radio ESP	Road included under Wewak Hill Road included under Dagua road included under Dagua road Road
1		Ward 1 Ward 1 Wewak Hill Noresman Avenue Kenna V.C. Avenue Hill Street The Centre Memorial Drive Scenic Drive Ward 2 Island Compound Dagua Road Dagua Road Section 11 Mongnuil Compound Native labour cmpn	0 34,064 2,260 457 2866 173 462 182 387 3133 2,300 313 146 168 272 272 478	0 32,542 1,591 0 0 0 0 0 0 0 1,892 1,892 0 0	Wewak UC4	35,029 1,592 1,592 1,592 2,427 243	5,001 221 221 221 292 30	17,124 799 799 1,123	25.02.18 01.03.18	74 7 1 1 1 1 1 1 1 1 1 1 1 1 1 1 1 1 1 1	37 1 1	37 1 1 1	0 0 0	1,997 100 100 284 30	Radio ESP	Road included under Wewak Hill Road included under Dagua road included under Dagua road included under Dagua road
1		Ward 1 Wewak Hill Noresman Avenue Kenna V.C. Avenue Hill Street The Centre Memorial Drive Scenic Drive Ward 2 Island Compound Dagua Road Dagua Road Dagua Road Section 11 Mongnuil Compound	0 34,064 457,260 457,260 286 462 182 387,313 313 2,300 146 168	0 32,542 1,591 0 0 0 0 0 0 1,892 1,892	Wewak UC4	35,029 1,592 1,592 1,592 2,427 243	5,001 221 221 221 292 30	17,124 799 799 1,123	25.02.18 01.03.18	74 7 1 1 1 1 1 1 1 8 1 1 1	37 1 1	37 1 1 1	0 0 0	1,997 100 100 284 30	Radio ESP	Road included under Wewak Hill Road included under Dagua road included under Dagua road Road
2		Ward 1 Wewak Hill Noresman Avenue Kenna V.C. Avenue Hill Street The Centre Memorial Drive Scenic Drive Ward 2 Island Compound Dagua Road Dagua Road Dagua Road Section 11 Mongnuil Compound Native labour cmpn Yo Settlement/Mangoro Compound Dump/Lumi Camp Dump/Island Compound	0 34,064 2,260 457, 2866 173 462 387 313 2,300 313 1466 1688 272 478 311 419 419 193	0 32,542 1,591 0 0 0 0 0 0 1,892 1,892 0 0 0 0	Wewak UC4	35,029 1,592 1,592 1,592 2,427 243 854 544 786	5,001 221 221 221 221 292 30 113	17,124 799 799 1,123 114 411	25.02.18 01.03.18 01.03.18	74 7 1 1 1 1 1 1 1 1 1 1 1 1 1 1 1 1 1 1	37 1 1 1 1 1 1	37 1 1 1 4 1	0 0 0 0	1,997 100 100 100 284 30 106	Radio ESP Radio ESP Radio ESP	Road included under Wewak Hill included under Dagua road included under Dagua road Road included under Dagua road included under Dagua road included under Dagua road
1		Ward 1 Ward 1 Wewak Hill Noresman Avenue Kenna V.C. Avenue Hill Street The Centre Memorial Drive Scenic Drive Ward 2 Island Compound Dagua Road Dagua Road Section 11 Mongnuil Compound Native labour cmpn Yo Settlement/Mangoro Compound Dump/Lumi Camp Dump/Lumi Camp Dump/Island Compound Ward 3	0 34,064 4577 286 1733 462 1822 3877 3131 1466 1688 2727 4788 3111 419	0 32,542 1,591 0 0 0 0 0 0 1,892 1,892 0 0 0 0 0 0	Wewak UC4	35,029 1,592 1,592 1,592 2,427 243 854 544 786 3,072	5,001 221 221 221 292 30 113 50 99 375	17,124 799 799 1,123 114 411 234 364 1,496	01.03.18 01.03.18 01.03.18 01.03.18	74 7 1 1 1 1 1 1 1 1 8 8 1 1 1 1 1 1 1 1 1	37 1 1 1 1 1 1 1 4	4 1 1	0 0 0 0 0	1,997 100 100 284 30 106 50 98 179	Radio ESP Radio ESP Radio ESP Radio ESP Radio ESP	Road included under Wewak Hill included under Dagua road Road Road Road Road
2		Ward 1 Ward 1 Wewak Hill Noresman Avenue Kenna V.C. Avenue Hill Street The Centre Memorial Drive Scenic Drive Ward 2 Island Compound Dagua Road Dagua Road Section 11 Mongnuil Compound Native Iabour cmpn Yo Settlement/Mangoro Compound Dump/Lumi Camp Dump/Island Compound Ward 3 Sepik Timbers	0 34,064 2,260 4575 286 173 387 313 2,300 146 168 272 478 311 419 193 3,3646 462	0 32,542 1,591 0 0 0 0 0 1,892 1,892 0 0 0 0 0 0 0 0 0 0 0 0 0 0 0 0 0 0 0	Wewak UC4	35,029 1,592 1,592 1,592 2,427 243 854 544 786	5,001 221 221 221 221 292 30 113	17,124 799 799 1,123 114 411	25.02.18 01.03.18 01.03.18	74 7 1 1 1 1 1 1 1 1 1 1 1 1 1 1 1 1 1 1	37 1 1 1 1 1 1	37 1 1 1 4 1	0 0 0 0	1,997 100 100 100 284 30 106	Radio ESP Radio ESP Radio ESP	Road included under Wewak Hill included under Dagua road included under Dagua road Road included under Dagua road included under Dagua road Road included under Dagua road Road Road Road Road
2		Ward 1 Ward 1 Wewak Hill Noresman Avenue Kenna V.C. Avenue Hill Street The Centre Memorial Drive Scenic Drive Ward 2 Island Compound Dagua Road Dagua Road Section 11 Mongnuil Compound Native Iabour cmpn Yo Settlement/Mangoro Compound Dump/Lumi Camp Dump/Island Compound Ward 3 Sepik Timbers Sepik Timbers	0 34,064 2,260 4575 286 173 367 313 2,300 168 272 478 3111 419 193 3,646 4622 518	0 32,542 1,591 0 0 0 0 0 1,892 0 0 0 0 0 0 0 2,438 0 0 0 2,438	Wewak UC4	35,029 1,592 1,592 1,592 2,427 243 854 544 786 3,072 895	292 30 113 50 99 375 131	17,124 799 799 1,123 114 411 234 364 1,496 435	01.03.18 01.03.18 01.03.18 01.03.18 01-02.03.18	74 7 1 1 1 1 1 1 1 1 8 1 1 1 1 1 1 1 1 1 1	37 1 1 1 1 1 1 1 1 1 1	4 1 1 1 1 1 1 1 4 1	0 0 0 0	1,997 100 100 284 30 106 50 98 179	Radio ESP Radio ESP Radio ESP Radio ESP Radio ESP	Road included under Wewak Hill included under Dagua road included under Dagua road included under Dagua road Road included under Dagua road included under Dagua road Road Road Road Road Road Road Same as sepik timbers
2		Ward 1 Ward 1 Wewak Hill Noresman Avenue Kenna V.C. Avenue Hill Street The Centre Memorial Drive Scenic Drive Ward 2 Island Compound Dagua Road Dagua Road Section 11 Mongnuil Compound Native Iabour cmpn Yo Settlement/Mangoro Compound Dump/Lumi Camp Dump/Island Compound Ward 3 Sepik Timbers	0 34,064 2,260 4575 286 173 387 313 2,300 146 168 272 478 311 419 193 3,3646 462	0 32,542 1,591 0 0 0 0 0 1,892 0 0 0 0 0 0 0 2,438 0 0 0 2,438	Wewak UC4	35,029 1,592 1,592 1,592 2,427 243 854 544 786 3,072	5,001 221 221 221 292 30 113 50 99 375	17,124 799 799 1,123 114 411 234 364 1,496	01.03.18 01.03.18 01.03.18 01.03.18	74 7 1 1 1 1 1 1 1 1 8 8 1 1 1 1 1 1 1 1 1	37 1 1 1 1 1 1 1 4	4 1 1	0 0 0 0 0	1,997 100 100 284 30 106 50 98 179	Radio ESP Radio ESP Radio ESP Radio ESP Radio ESP	Road included under Wewak Hill included under Dagua road included under Dagua road included under Dagua road Road included under Dagua road included under Dagua road Road Road Road Road Road Road Same as sepik timbers
2		Ward 1 Ward 1 Wewak Hill Noresman Avenue Kenna V.C. Avenue Hill Street The Centre Memorial Drive Scenic Drive Ward 2 Island Compound Dagua Road Dagua Road Section 11 Mongnuil Compound Native Iabour cmpn Yo Settlement/Mangoro Compound Dump/Lumi Camp Dump/Island Compound Ward 3 Sepik Timbers Sepik Timbers	0 34,064 2,260 4575 286 173 367 313 2,300 168 272 478 3111 419 193 3,646 4622 518	0 32,542 1,591 0 0 0 0 0 0 1,892 1,892 0 0 0 0 0 0 0 0 0 0 0 0 0 0 0 0 0 0 0	Wewak UC4	35,029 1,592 1,592 1,592 2,427 243 854 544 786 3,072 895	292 30 113 50 99 375 131	17,124 799 799 1,123 114 411 234 364 1,496 435	01.03.18 01.03.18 01.03.18 01.03.18 01-02.03.18	74 7 1 1 1 1 1 1 1 1 8 1 1 1 1 1 1 1 1 1 1	37 1 1 1 1 1 1 1 1 1 1	4 1 1 1 1 1 1 1 4 1	0 0 0 0	1,997 100 100 284 30 106 50 98 179	Radio ESP Radio ESP Radio ESP Radio ESP Radio ESP	Road included under Wewak Hill included under Dagua road included under Dagua road included under Dagua road Road included under Dagua road included under Dagua road Road Road Road Road Road Road Same as sepik timbers
2		Ward 1 Ward 1 Wewak Hill Noresman Avenue Kenna V.C. Avenue Hill Street The Centre Memorial Drive Scenic Drive Ward 2 Island Compound Dagua Road Dagua Road Section 11 Mongnuil Compound Native Iabour cmpn Yo Settlement/Mangoro Compound Dump/Lumi Camp Dump/Island Compound Ward 3 Sepik Timbers Sepik Timbers Saksak Compound Kamanabit Community School	0 34,064 2,260 4575 286 173 367 313 2,300 168 272 478 3111 419 193 3,646 4622 518 578	0 32,542 1,591 0 0 0 0 0 1,892 1,892 0 0 0 0 0 0 0 0 0 0 0 0 0 0 0 0 0 0 0	Wewak UC4	35,029 1,592 1,592 1,592 2,427 243 854 544 786 3,072 895	292 30 113 50 99 375 131	17,124 799 799 1,123 114 411 234 364 1,496 435	01.03.18 01.03.18 01.03.18 01.03.18 01-02.03.18	74 7 1 1 1 1 1 1 1 1 1 1 1 1 1 1 1 1 1 1	37 1 1 1 1 1 1 1 1 1 1	4 1 1 1 1 1 1 1 4 1	0 0 0 0	1,997 100 100 284 30 106 50 98 179	Radio ESP Radio ESP Radio ESP Radio ESP Radio ESP	Road included under Wewak Hill included under Dayak Toad included under Dagua road included under Dagua road Road included under Dagua road included under Dagua road Road Road Road Road Same as sepik timbers Road included with Saksak compound
2		Ward 1 Ward 1 Wewak Hill Noresman Avenue Kenna V.C. Avenue Hill Street The Centre Memorial Drive Scenic Drive Ward 2 Island Compound Dagua Road Dagua Road Section 11 Mongnuil Compound Native labour cmpn Yo Settlement/Mangoro Compound Dump/Island Compound Ward 3 Sepik Timbers Sejk Timbers Sejk Timbers Sejks Compound Kamanabit Community School	0 34,064 457 286 173 462 1822 23,000 313 146 168 2727 478 311 419 193 3,646 462 518 578 296	0 32,542 1,591 1,591 0 0 0 0 0 0 1,892 1,892 0 0 0 0 0 0 0 0 0 0 0 0 0 0 0 0 0 0 0	Wewak UC4	35,029 1,592 1,592 1,592 2,427 243 854 854 786 3,072 895	5,001 221 221 221 292 30 113 50 99 375 131	17,124 799 799 1,123 114 411 234 364 1,496 435	01.03.18 01.03.18 01.03.18 01.03.18 01-02.03.18	74 7 1 1 1 1 1 1 1 1 1 1 1 1 1 1 1 1 1 1	37 1 1 1 1 1 1 1 4	37 1 1 1 1 1 1 1 1 4 1	0 0 0 0	1,997 100 100 100 284 30 106 50 98 179 129	Radio ESP	Road included under Wewak Hill included under Dagua road included under Dagua road included under Dagua road included under Dagua road Road Road Road Road Road Same as sepik timbers Road included with Saksak compound
2		Ward 1 Ward 1 Wewak Hill Noresman Avenue Kenna V.C. Avenue Hill Street The Centre Memorial Drive Scenic Drive Ward 2 Island Compound Dagua Road Dagua Road Section 11 Mongnuil Compound Native Iabour cmpn Yo Settlement/Mangoro Compound Dump/Lumi Camp Dump/Island Compound Ward 3 Sepik Timbers Sepik Timbers Saksak Compound Kamanabit Community School	0 34,064 2,260 457 387 313 313 146 168 272 478 311 419 193 3,3,64 462 518 296	0 32,542 1,591 0 0 0 0 0 1,892 1,892 0 0 0 0 0 0 0 0 0 0 0 0 0 0 0 0 0 0 0	Wewak UC4	35,029 1,592 1,592 1,592 2,427 243 854 854 544 786 3,072 895	5,001 221 221 221 292 30 113 150 99 375 131	17,124 799 799 1,123 114 411 234 364 1,496 435	01.03.18 01.03.18 01.03.18 01.03.18 01-02.03.18	74 7 1 1 1 1 1 1 1 1 1 1 1 1 1 1 1 1 1 1	37 1 1 1 1 1 1 1 1 1 1	4 1 1 1 1 1 1 1 4 1	0 0 0 0 0 0	1,997 100 100 100 284 30 106 50 98 179 129	Radio ESP	Road included under Wewak Hill included under Dagua road included under Dagua road included under Dagua road included under Dagua road Road included under Dagua road included with Saksak compound included with Saksak compound
2		Ward 1 Ward 1 Wewak Hill Noresman Avenue Kenna V.C. Avenue Hill Street The Centre Memorial Drive Scenic Drive Ward 2 Island Compound Dagua Road Dagua Road Section 11 Mongnuil Compound Native Iabour cmpn Yo Settlement/Mangoro Compound Dump/Lumi Camp Dump/Island Compound Ward 3 Sepik Timbers Sepik Timbers Saksak Compound Kamanabit Community School Saksak Settlement Manusara Settlement	0 34,064 457 286 173 462 1822 23,000 313 146 168 2727 478 311 419 193 3,646 462 518 578 296	0 32,542 1,591 0 0 0 0 0 0 1,892 1,892 0 0 0 0 0 0 0 0 0 0 0 0 0 0 0 0 0 0 0	Wewak UC4	35,029 1,592 1,592 1,592 2,427 243 854 854 786 3,072 895	5,001 221 221 221 292 30 113 50 99 375 131	17,124 799 799 1,123 114 411 234 364 1,496 435	01.03.18 01.03.18 01.03.18 01.03.18 01-02.03.18	74 7 1 1 1 1 1 1 1 1 1 1 1 1 1 1 1 1 1 1	1 1 1 1 1 1 1 1 1 1	37 1 1 1 1 1 1 1 1 1	0 0 0 0	1,997 100 100 100 284 30 106 50 98 179 129	Radio ESP	Road included under Wewak Hill included under Dagua road included under Dagua road included under Dagua road included under Dagua road Road included under Dagua road included with Saksak compound included with Saksak compound
2		Ward 1 Ward 1 Wewak Hill Noresman Avenue Kenna V.C. Avenue Hill Street The Centre Memorial Drive Scenic Drive Ward 2 Island Compound Dagua Road Dagua Road Section 11 Mongnuil Compound Native labour cmpn Yo Settlement/Mangoro Compound Dump/Island Compound Ward 3 Sepik Timbers Sepik Timbers Saksak Compound Kamanabit Community School Saksak Settlement Manusara Settlement Mission Compound Ward 3 Ward 4 Ward 4 Ward 4 Ward 5 Ward 8 Ward 8 Ward 8 Ward 8 Ward 9 Ward 1	0 34,064 457 286 173 462 1822 387 313 314 146 168 272 478 311 419 193 3,646 462 518 578 296	0 32,542 1,591 1,591 0 0 0 0 0 0 1,892 1,892 1,892 0 0 0 0 0 0 0 0 0 0 0 0 0 0 0 0 0 0 0	Wewak UC4	35,029 1,592 1,592 1,592 2,427 243 854 786 3,072 895 1,284 386 507	5,001 221 221 221 30 30 3113 50 99 375 131 150	17,124 799 799 1,123 114 411 234 364 1,496 435 629 194 238	01.03.18 01.03.18 01.03.18 01.03.18 01-02.03.18 01-02.03.18 01.03.18	74 7 1 1 1 1 1 1 1 1 1 1 1 1 1 1 1 1 1 1	37 1 1 1 1 1 1 1 1 1 1 1	1 1 1 1 1 1 1 1 1 1 1	0 0 0 0 0 0 0 0 0 0	1,997 100 100 100 284 30 106 50 98 179 129 0 50	Radio ESP	Road included under Wewak Hill included under Dagua road included under Dagua road included under Dagua road included under Dagua road Road Road Road Road Road Same as sepik timbers Road included with Saksak compound included with Saksak compound Road Road Road Included with Manusar Road
2		Ward 1 Ward 1 Wewak Hill Noresman Avenue Kenna V.C. Avenue Hill Street The Centre Memorial Drive Scenic Drive Ward 2 Island Compound Dagua Road Dagua Road Section 11 Mongnuil Compound Native Iabour cmpn Yo Settlement/Mangoro Compound Dump/Lumi Camp Dump/Island Compound Ward 3 Sepik Timbers Sepik Timbers Sepik Timbers Saksak Compound Kamanabit Community School Saksak Settlement Mission Compound Wasard Camp and Niagiuro Camp Ward 4 Mansau-Mapau YC Street	0 34,064 2,260 457 387 313 313 146 168 272 478 311 419 193 3,3,64 462 518 296 477 478 478 478 478 478 478 478 478 478	0 32,542 1,591 0 0 0 0 0 0 0 1,892 1,892 1,892 0 0 0 0 0 0 0 0 0 0 0 0 0 0 0 0 0 0 0	Wewak UC4	35,029 1,592 1,592 1,592 1,592 2,427 243 854 544 786 3,072 895 1,284	5,001 221 221 221 221 30 113 50 99 375 131 150	17,124 799 799 1,123 114 411 234 364 1,496 435 629	01.03.18 01.03.18 01.03.18 01.03.18 01-02.03.18	74 7 1 1 1 1 1 1 1 1 1 1 1 1 1 1 1 1 1 1	1 1 1 1 1 1 1 1 1 1 1 1 1 1 1 1 1 1 1 1	1 1 1 1 1 1 1 1 1 1	0 0 0 0 0 0 0 0 0	1,997 100 100 100 284 30 106 50 98 179 129	Radio ESP	Road included under Wewak Hill included under Dagua road included under Dagua road included under Dagua road Road included under Dagua road included with Saksak compound included with Saksak compound included with Saksak compound Road Included with Manusar Road Road
2		Ward 1 Wewak Hill Noresman Avenue Kenna V.C. Avenue Hill Street The Centre Memorial Drive Scenic Drive Ward 2 Island Compound Dagua Road Dagua Road Section 11 Mongnuil Compound Native labour cmpn Yo Settlement/Mangoro Compound Dump/Lumi Camp Dump/Island Compound Ward 3 Sepik Timbers Sepik Timbers Saksak Compound Kamanabit Community School Saksak Settlement Mission Compound Ward 4 Mansau-Mapau YC Street Mapau Settlement	0 34,064 2,260 4575 286 173 367 313 313 146 188 272 478 311 419 193 3,364 462 256 462 473 478 478 478 478 478 478 478 478 478 478	0 32,542 1,591 0 0 0 0 0 0 1,892 1,892 0 0 0 0 0 0 0 0 0 0 0 0 0 0 0 0 0 0 0	Wewak UC4	35,029 1,592 1,592 1,592 1,592 2,427 243 854 544 786 3,072 895 1,284 386 507	5,001 221 221 221 221 30 113 113 150 44 44 50 303 303	17,124 799 799 1,123 114 411 411 234 364 1,496 435 629	01.03.18 01.03.18 01.03.18 01.03.18 01-02.03.18 01-02.03.18 01.03.18	74 7 1 1 1 1 1 1 1 1 1 1 1 1 1 1 1 1 1 1	1 1 1 1 1 1 1 1 1 1 1 1 1 1 1 1 1 1 1 1	1 1 1 1 1 1 1 1 1 1 1 1	0 0 0 0 0 0 0 0 0 0 0	1,997 100 100 100 284 30 106 50 98 179 129 0 50 202	Radio ESP	Road included under Wewak Hill included under Dagua road included under Dagua road included under Dagua road included under Dagua road Road Road Road Road Road Same as sepik timbers Road included with Saksak compound included with Saksak compound Road Road Road Included with Manusar Road
2		Ward 1 Ward 1 Wewak Hill Noresman Avenue Kenna V.C. Avenue Hill Street The Centre Memorial Drive Scenic Drive Ward 2 Island Compound Dagua Road Dagua Road Section 11 Mongnuil Compound Native Iabour cmpn Yo Settlement/Mangoro Compound Dump/Lumi Camp Dump/Island Compound Ward 3 Sepik Timbers Sepik Timbers Sepik Timbers Saksak Compound Kamanabit Community School Saksak Settlement Mission Compound Wasard Camp and Niagiuro Camp Ward 4 Mansau-Mapau YC Street	0 34,064 2,260 457 387 313 313 146 168 272 478 311 419 193 3,3,64 462 518 296 477 478 478 478 478 478 478 478 478 478	0 32,542 1,591 0 0 0 0 0 0 1,892 1,892 0 0 0 0 0 2,438 2,438 0 0 0 0 0 0 0 0 0 0 0 0 0 0 0 0 0 0 0	Wewak UC4	35,029 1,592 1,592 1,592 2,427 243 854 786 3,072 895 1,284 386 507	5,001 221 221 221 30 30 3113 50 99 375 131 150	17,124 799 799 1,123 114 411 234 364 1,496 435 629 194 238	01.03.18 01.03.18 01.03.18 01.03.18 01-02.03.18 01-02.03.18 01.03.18	74 7 1 1 1 1 1 1 1 1 1 1 1 1 1 1 1 1 1 1	37 1 1 1 1 1 1 1 1 1 1 1	1 1 1 1 1 1 1 1 1 1 1	0 0 0 0 0 0 0 0 0 0	1,997 100 100 100 284 30 106 50 98 179 129 0 50	Radio ESP	Road included under Wewak Hill included under Dagua road included under Dagua road included under Dagua road Road included under Dagua road included with Saksak compound included with Saksak compound included with Saksak compound Road Included with Manusar Road Road
2		Ward 1 Ward 1 Wewak Hill Noresman Avenue Kenna V.C. Avenue Hill Street The Centre Memorial Drive Scenic Drive Ward 2 Island Compound Dagua Road Dagua Road Section 11 Mongnuil Compound Native labour cmpn Yo Settlement/Mangoro Compound Dump/Lumi Camp Dump/Island Compound Ward 3 Sepik Timbers Sepik Timbers Sepik Timbers Saksak Compound Kamanabit Community School Saksak Settlement Mission Compound Wasard Camp Ward 4 Mansau-Mapau YC Street Mapau Settlement Ward 5 Koboibus Camp Kaindi Tchr College	0 34,064 2,260 457 313 313 146 168 272 478 311 419 193 3,646 462 518 578 296 417 372 166 417 419 419 421 422 432 443 444 452 453 454 454 454 454 454 454 454 454 454	0 32,542 1,591 0 0 0 0 0 0 1,892 1,892 0 0 0 0 0 0 0 0 0 0 0 0 0 0 0 0 0 0 0	Wewak UC4	35,029 1,592 1,592 1,592 2,427 243 854 854 786 3,072 895 1,284 386 507 2,147 2,147 1,685	5,001 221 221 221 221 221 30 113 150 99 375 131 150 44 50 303 303 299	17,124 799 799 1,123 114 411 411 411 234 364 1,496 435 629 194 238 1,026 1,026 805	01.03.18 01.03.18 01.03.18 01.03.18 01-02.03.18 01-02.03.18 01.03.18 01.03.18	74 7 1 1 1 1 1 1 1 1 1 1 1 1 1 1 1 1 1 1	1 1 1 1 1 1 1 1 1 1 1 1 1 1 1 1 1 1 1 1	1 1 1 1 1 1 1 1 1 1 1 1	0 0 0 0 0 0 0 0 0 0 0	1,997 100 100 100 284 30 106 50 98 179 129 0 50 202 202	Radio ESP	Road included under Wewak Hill included under Dagua road included under Dagua road included under Dagua road included under Dagua road Road included under Dagua road included with Sayad included with Saksak compound included with Saksak compound included with Saksak compound Road Included with Manusar Road Included with Manusau Included with Kaindi T/c Road
2		Ward 1 Ward 1 Wewak Hill Noresman Avenue Kenna V.C. Avenue Hill Street The Centre Memorial Drive Scenic Drive Ward 2 Island Compound Dagua Road Dagua Road Section 11 Mongnuil Compound Native labour cmpn Yo Settlement/Mangoro Compound Dump/Lumi Camp Dump/Island Compound Ward 3 Sepik Timbers Sepik Timbers Saksak Compound Kamanabit Community School Saksak Settlement Mission Compound Ward 3 Mansau-Mapau YC Street Mapau Settlement Manusara Settlement Manusara VC Street Mapau Settlement Manusara VC Street Mapau Settlement Kardo 5 Kanid Tchr College Kaindi Settlement	0 34,064 2,260 4577 286 173 462 4873 313 1466 188 272 4788 311 419 193 578 296 4177 372 1666 1,414 873 1,502	0 32,542 1,591 0 0 0 0 0 0 1,892 1,892 0 0 0 0 0 0 0 0 0 0 0 0 0 0 0 0 0 0 0	Wewak UC4	35,029 1,592 1,592 1,592 1,592 2,427 243 854 544 786 3,072 895 1,284 386 507 2,147 2,147 1,685	5,001 221 221 221 221 30 113 113 150 50 303 303 303 303 50 170	17,124 799 799 1,123 114 411 411 411 234 364 435 629 194 238 1,026 1,026 805	01.03.18 01.03.18 01.03.18 01.03.18 01.02.03.18 01.03.18 01.03.18 01.03.18 01.03.18	74 7 1 1 1 1 1 1 1 1 1 1 1 1 1 1 1 1 1 1	1 1 1 1 1 1 1 1 1 1 1 1 1 1 1 1 1 1 1	1 1 1 1 1 1 1 1 1 1 1 1 1 1	0 0 0 0 0 0 0 0 0 0 0 0	1,997 100 100 100 284 30 106 50 98 179 129 0 50 202 202 202 42 75	Radio ESP	Road included under Wewak Hill included under Dayua road included under Dayua road included under Dayua road Road included under Dayua road included with Sayua road included with Saksak compound included with Saksak compound included with Saksak compound Road Road Included with Manusar Road Included with Mansau Included with Kaindi T/c Road Road Road
3 3		Ward 1 Ward 1 Wewak Hill Noresman Avenue Kenna V.C. Avenue Hill Street The Centre Memorial Drive Scenic Drive Ward 2 Island Compound Dagua Road Dagua Road Section 11 Mongnuil Compound Native labour cmpn Yo Settlement/Mangoro Compound Dump/Island Compound Ward 3 Sepik Timbers Sepik Timbers Saksak Compound Kamanabit Community School Saksak Settlement Manusara Settlement Manusara Settlement Mission Compound Ward 4 Mansau-Mapau YC Street Mapau Settlement Ward 5 Koboibus Camp Kaindi Tchr College Kaindi Settlement Kaindi Kunai	0 34,064 34,064 457 286 173 462 487 313 313 466 477 478 311 419 193 3,646 462 518 578 296 417 372 166 1,414 541 873 3,57 1,502	0 32,542 1,591 1,591 0 0 0 0 0 0 0 1,1892 1,892 0 0 0 0 0 0 0 0 0 0 0 0 0 0 0 0 0 0 0	Wewak UC4	35,029 1,592 1,592 1,592 1,592 2,427 243 854 544 786 3,072 895 1,284 386 507 2,147 2,147 1,685	5,001 221 221 221 221 30 113 150 99 375 131 150 303 303 299 50 170 79	17,124 799 799 1,123 114 411 411 234 364 1,496 435 629 1,026 1,026 805	01.03.18 01.03.18 01.03.18 01.03.18 01-02.03.18 01-02.03.18 01.03.18 01.03.18	74 7 1 1 1 1 1 1 1 1 1 1 1 1 1 1 1 1 1 1	1 1 1 1 1 1 1 1 1 1 1 1 1 1 1 1 1 1 1	1 1 1 1 1 1 1 1 1 1 1 1 1 1 1 1	0 0 0 0 0 0 0 0 0 0 0 0 0	1,997 100 100 100 284 30 106 50 98 179 129 0 50 202 202 42 75 209	Radio ESP	Road included under Wewak Hill included under Dagua road included under Dagua road included under Dagua road included under Dagua road Road included under Dagua road included with Saksak compound included with Saksak compound included with Saksak compound included with Manusar Road Included with Manusau Included with Mansau Included with Kaindi T/c Road
2		Ward 1 Ward 1 Wewak Hill Noresman Avenue Kenna V.C. Avenue Hill Street The Centre Memorial Drive Scenic Drive Ward 2 Island Compound Dagua Road Dagua Road Section 11 Mongnuil Compound Native labour cmpn Yo Stellement/Mangoro Compound Dump/Island Compound Ward 3 Sepik Timbers Saksak Compound Kamanabit Community School Saksak Settlement Manusara Settlement Mission Compound Ward A Mansau-Mapau YC Street Mapau Settlement Ward 5 Koboibus Camp Kaindi Tchr College Kaindi Settlement Kaindi Kunai Ward 6	0 34,064 4,064 457 286 173 462 482 387 313 146 168 272 478 311 419 419 3,646 462 518 578 296 417 372 166 417 372 166 173 173 174 175 175 175 175 175 175 175 175 175 175	0 32,542 1,591 1,591 0 0 0 0 0 0 0 1,892 1,892 1,892 1,892 0 0 0 0 0 0 0 0 0 0 0 0 0 0 0 0 0 0 0	Wewak UC4	35,029 1,592 1,592 1,592 1,592 2,427 243 854 544 786 3,072 895 1,284 386 507 2,147 2,147 1,685	5,001 221 221 221 221 30 113 113 150 50 303 303 303 303 50 170	17,124 799 799 1,123 114 411 411 411 234 364 435 629 194 238 1,026 1,026 805	01.03.18 01.03.18 01.03.18 01.03.18 01.02.03.18 01.03.18 01.03.18 01.03.18 01.03.18	74 7 1 1 1 1 1 1 1 1 1 1 1 1 1 1 1 1 1 1	1 1 1 1 1 1 1 1 1 1 1 1 1 1 1 1 1 1 1	1 1 1 1 1 1 1 1 1 1 1 1 1 1	0 0 0 0 0 0 0 0 0 0 0 0	1,997 100 100 100 284 30 106 50 98 179 129 0 50 202 202 202 42 75	Radio ESP	Road included under Wewak Hill included under Dayua road included under Dayua road included under Dayua road Road included under Dayua road included with Sayua road included with Saksak compound included with Saksak compound included with Saksak compound Road Road Included with Manusar Road Included with Mansau Included with Kaindi T/c Road Road Road
3 3		Ward 1 Ward 1 Wewak Hill Noresman Avenue Kenna V.C. Avenue Hill Street The Centre Memorial Drive Scenic Drive Ward 2 Island Compound Dagua Road Dagua Road Section 11 Mongnuil Compound Native labour cmpn Yo Settlement/Mangoro Compound Dump/Island Compound Ward 3 Sepik Timbers Sepik Timbers Saksak Compound Kamanabit Community School Saksak Settlement Manusara Settlement Manusara Settlement Mission Compound Ward 4 Mansau-Mapau YC Street Mapau Settlement Ward 5 Koboibus Camp Kaindi Tchr College Kaindi Settlement Kaindi Kunai	0 34,064 34,064 457 286 173 462 487 313 313 466 477 478 311 419 193 3,646 462 518 578 296 417 372 166 1,414 541 873 3,57 1,502	0 32,542 1,591 1,591 0 0 0 0 0 0 0 1,1892 1,892 0 0 0 0 0 0 0 0 0 0 0 0 0 0 0 0 0 0 0	Wewak UC4	35,029 1,592 1,592 1,592 1,592 2,427 243 854 544 786 3,072 895 1,284 386 507 2,147 2,147 1,685	5,001 221 221 221 221 30 113 150 99 375 131 150 303 303 299 50 170 79	17,124 799 799 1,123 114 411 411 234 364 1,496 435 629 1,026 1,026 805	01.03.18 01.03.18 01.03.18 01.03.18 01.02.03.18 01.03.18 01.03.18 01.03.18 01.03.18	74 7 1 1 1 1 1 1 1 1 1 1 1 1 1 1 1 1 1 1	1 1 1 1 1 1 1 1 1 1 1 1 1 1 1 1 1 1 1	1 1 1 1 1 1 1 1 1 1 1 1 1 1 1 1	0 0 0 0 0 0 0 0 0 0 0 0 0	1,997 100 100 100 284 30 106 50 98 179 129 0 50 202 202 42 75 209	Radio ESP	Road included under Wewak Hill included under Dagua road included under Dagua road included under Dagua road included under Dagua road Road included under Dagua road included winder Dagua road included winder Dagua road included with Saksak compound included with Saksak compound included with Saksak compound included with Saksak compound Road Road Included with Manusar Road Included with Manusau Included with Kaindi T/c Road Road Road Road Road Road Road Road
3 3		Ward 1 Ward 1 Wewak Hill Noresman Avenue Kenna V.C. Avenue Hill Street The Centre Memorial Drive Scenic Drive Ward 2 Island Compound Dagua Road Dagua Road Section 11 Mongnuil Compound Native labour cmpn Yo Settlement/Mangoro Compound Dump/Island Compound Ward 3 Sepik Timbers Sejk Timbers Sejk Timbers Saksak Compound Kamanabit Community School Saksak Settlement Manusara Settlement Mission Compound Ward 4 Mansau-Mapau YC Street Mapau Settlement Ward 5 Koboibus Camp Kaindi Tohr College Kaindi Kunai Ward 6 Wirui Mission	0 34,064 34,064 457 286 173 462 482 387 313 466 168 296 477 478 311 419 1933 3,646 462 518 578 296 417 372 478 313 1146 417 372 478 373 478 478 478 478 478 478 478 478 478 478	0 32,542 1,591 1,591 0 0 0 0 0 0 0 1,892 1,892 1,892 1,892 0 0 0 0 0 0 0 0 0 0 0 0 0 0 0 0 0 0 0	Wewak UC4	35,029 1,592 1,592 1,592 1,592 2,427 243 854 786 3,072 895 1,284 386 507 2,147 2,147 1,685 330 917 438 1,045	5,001 221 221 221 221 30 113 150 150 303 303 303 299 170 79 153	17,124 799 799 799 1,123 114 411 411 411 411 411 411 411 411 41	01.03.18 01.03.18 01.03.18 01.03.18 01.02.03.18 01.03.18 01.03.18 01.03.18 01.03.18	74 7 1 1 1 1 1 1 1 1 1 1 1 1 1 1 1 1 1 1	37 1 1 1 1 1 1 1 1 1 1 1 1 1 1 1 1 1 1 1	1 1 1 1 1 1 1 1 1 1 1 1 1 1 1 1 1 1 1	0 0 0 0 0 0 0 0 0 0 0 0 0	1,997 100 100 100 284 30 106 50 98 179 129 0 50 202 202 75 209 0	Radio ESP	Road included under Wewak Hill included under Dayua road included under Dayua road included under Dayua road Road included under Dayua road included under Dayua road included under Dayua road Road Road Road Road Same as sepik timbers Road included with Saksak compound included with Saksak compound Road Road Included with Manusar Road Road Included with Manusar Road Included with Mansau Included with Kaindi T/c Road Road Road Road Included with Kaindi T/c Road Road Road Road Road Road Road Road
3 3		Ward 1 Ward 1 Wewak Hill Noresman Avenue Kenna V.C. Avenue Hill Street The Centre Memorial Drive Scenic Drive Ward 2 Island Compound Dagua Road Dagua Road Section 11 Mongnuil Compound Native labour cmpn Yo Stellement/Mangoro Compound Dump/Island Compound Ward 3 Sepik Timbers Saskak Compound Kamanabit Community School Saksak Settlement Mission Compound Ward 3 Sepik Timbers Sepik Timbers Sepik Timbers Saksak Compound Kamanabit Community School Saksak Settlement Mission Compound Ward 3 Kamanabit Community School Saksak Settlement Mission Compound Ward 5 Koboibus Camp Ward 4 Mansau-Mapau YC Street Mapau Settlement Ward 5 Koboibus Camp Kaindi Tchr College Kaindi Settlement Kaindi Kunai Ward 6 Wirui Mission Wirui Mission Settlement Kiuya Settlement Kiuya Settlement Kiuya Settlement Ward 7	0 34,064 2,260 457 286 173 462 482 387 313 1466 168 272 478 311 419 3,646 462 518 296 417 372 2166 1,141 873 397 651 1,316 340 378 3288 340 340 378 340 340 340 340 340 340 340 340 340 340	0 32,542 1,591 0 0 0 0 0 0 0 1,892 1,892 1,892 1,892 0 0 0 0 0 0 0 0 0 0 0 0 0 0 0 0 0 0 0	Wewak UC4	35,029 1,592 1,592 1,592 1,592 2,427 243 854 544 786 3,072 895 1,284 386 507 2,147 2,147 1,685 330 917 438 1,045 1,045 3,149	5,001 221 221 221 221 30 113 150 50 99 375 131 150 44 50 303 303 299 150 170 79 153	17,124 799 799 1,123 114 411 411 234 364 1,496 435 629 194 238 1,026 1,026 805 155 441 209 527	01.03.18 01.03.18 01.03.18 01.03.18 01.03.18 01.03.18 01.03.18 01.03.18 02.03.18 02.03.03.18 02.03.03.18 02.03.03.18	74 7 1 1 1 1 1 1 1 1 1 1 1 1 1 1 1 1 1 1	37 1 1 1 1 1 1 1 1 1 1 1 1 1 1 1 1 1 1 1	1 1 1 1 1 1 1 1 1 1 1 1 1 1 1 1 1 1 1	0 0 0 0 0 0 0 0 0 0 0 0 0 0	1,997 100 100 100 284 30 106 50 98 179 129 0 50 202 202 202 42 75 209 0	Radio ESP	Road included under Wewak Hill included under Dagua road included under Dagua road included under Dagua road included under Dagua road Road Road Road Road Same as sepik timbers Road included with Saksak compound included with Saksak compound included with Manusar Road Included with Manusar Road Included with Mansau Included with Kaindi T/c Road Road Road Road Included mith Kaindi T/c Road Road Road Road Road Road Road Road
3 3		Ward 1 Ward 1 Wewak Hill Noresman Avenue Kenna V.C. Avenue Hill Street The Centre Memorial Drive Scenic Drive Ward 2 Island Compound Dagua Road Dagua Road Section 11 Mongnuil Compound Native labour cmpn Yo Settlement/Mangoro Compound Dump/Lumi Camp Dump/Island Compound Ward 3 Sepik Timbers Sepik Timbers Saksak Compound Kamanabit Community School Saksak Settlement Mission Compound Wasard Camp and Niagiuro Camp Ward 4 Mansau-Mapau YC Street Mapau Settlement Ward 5 Koboibus Camp Kaindi Settlement Kiuya Settlement Ward 6 Wirui Mission	0 34,064 2,260 457 313 313 146 168 272 478 311 419 193 3,646 462 518 578 296 417 372 166 417 372 166 173 173 175 175 175 175 175 175 175 175 175 175	0 32,542 1,591 0 0 0 0 0 0 0 0 1,892 1,892 1,892 0 0 0 0 0 0 0 0 0 0 0 0 0 0 0 0 0 0 0	Wewak UC4	35,029 1,592 1,592 1,592 1,592 2,427 243 854 544 786 3,072 895 1,284 386 507 2,147 2,147 1,685 330 917 438 1,045 1,045 3,149 2,367	5,001 221 221 221 221 221 30 30 113 150 50 99 375 131 150 44 50 303 303 299 170 79 153 464 350	17,124 799 799 799 1,123 114 411 411 234 364 1,496 435 629 1,026 805 1,026 805 1,026	01.03.18 01.03.18 01.03.18 01.03.18 01-02.03.18 01-02.03.18 01-02.03.18 02-03.03.18 02-03.03.18 02-03.03.18 02-03.18 02-03.18	74 7 1 1 1 1 1 1 1 1 1 1 1 1 1 1 1 1 1 1	1 1 1 1 1 1 1 1 1 1 1 1 1 1 1 1 1 1 1	1 1 1 1 1 1 1 1 1 1 1 1 1 1 1 1 1 1 1	0 0 0 0 0 0 0 0 0 0 0 0 0	1,997 100 100 100 100 284 30 106 50 98 179 129 0 50 202 202 42 75 209 0 0 115 115	Radio ESP	Road included under Wewak Hill included under Dayua road included under Dayua road included under Dayua road Road included under Dayua road included under Dayua road Road Road Road Road Same as sepik timbers Road included with Saksak compound included with Saksak compound included with Manusar Road Road Included with Manusar Road Included with Mansau Included with Kaindi T/c Road Road Road Road Included in Kiuya Included in Kiuya Included in Kiuya Road Road Road Road Road Road Road Roa
3 3		Ward 1 Ward 1 Wewak Hill Noresman Avenue Kenna V.C. Avenue Hill Street The Centre Memorial Drive Scenic Drive Ward 2 Island Compound Dagua Road Dagua Road Section 11 Mongnuil Compound Native labour cmpn Yo Stellement/Mangoro Compound Dump/Island Compound Ward 3 Sepik Timbers Saskak Compound Kamanabit Community School Saksak Settlement Mission Compound Ward 3 Sepik Timbers Sepik Timbers Sepik Timbers Saksak Compound Kamanabit Community School Saksak Settlement Mission Compound Ward 3 Kamanabit Community School Saksak Settlement Mission Compound Ward 5 Koboibus Camp Ward 4 Mansau-Mapau YC Street Mapau Settlement Ward 5 Koboibus Camp Kaindi Tchr College Kaindi Settlement Kaindi Kunai Ward 6 Wirui Mission Wirui Mission Settlement Kiuya Settlement Kiuya Settlement Kiuya Settlement Ward 7	0 34,064 2,260 457 286 173 462 482 387 313 1466 168 272 478 311 419 3,646 462 518 296 417 372 2166 1,141 873 397 651 1,316 340 378 3288 340 340 378 340 340 340 340 340 340 340 340 340 340	0 32,542 1,591 0 0 0 0 0 0 0 1,892 1,892 1,892 1,892 0 0 0 0 0 0 0 0 0 0 0 0 0 0 0 0 0 0 0	Wewak UC4	35,029 1,592 1,592 1,592 1,592 2,427 243 854 544 786 3,072 895 1,284 386 507 2,147 2,147 1,685 330 917 438 1,045 1,045 3,149	5,001 221 221 221 221 30 113 150 50 99 375 131 150 44 50 303 303 299 150 170 79 153	17,124 799 799 1,123 114 411 411 234 364 1,496 435 629 194 238 1,026 1,026 805 155 441 209 527	01.03.18 01.03.18 01.03.18 01.03.18 01.03.18 01.03.18 01.03.18 01.03.18 02.03.18 02.03.03.18 02.03.03.18 02.03.03.18	74 7 1 1 1 1 1 1 1 1 1 1 1 1 1 1 1 1 1 1	37 1 1 1 1 1 1 1 1 1 1 1 1 1 1 1 1 1 1 1	1 1 1 1 1 1 1 1 1 1 1 1 1 1 1 1 1 1 1	0 0 0 0 0 0 0 0 0 0 0 0 0 0	1,997 100 100 100 284 30 106 50 98 179 129 0 50 202 202 202 42 75 209 0	Radio ESP	Road included under Wewak Hill included under Dagua road included under Dagua road included under Dagua road included under Dagua road Road Road Road Road Same as sepik timbers Road included with Saksak compound included with Saksak compound included with Manusar Road Included with Manusar Road Included with Mansau Included with Kaindi T/c Road Road Road Road Included mith Kaindi T/c Road Road Road Road Road Road Road Road
3 3		Ward 1 Wewak Hill Noresman Avenue Kenna V.C. Avenue Hill Street The Centre Memorial Drive Scenic Drive Ward 2 Island Compound Dagua Road Dagua Road Section 11 Mongnuil Compound Native labour cmpn Yo Settlement/Mangoro Compound Dump/Lumi Camp Dump/Island Compound Ward 3 Sepik Timbers Sepik Timbers Saksak Compound Kamanabit Community School Saksak Settlement Mission Compound Ward 3 Mansau-Mapau YC Street Mapau Settlement Mission Compound Ward 4 Mansau-Mapau YC Street Mapau Settlement Kaindi Tchr College Kaindi Settlement Kiuya Settlement Ward 7 Kreer/Chambri Camp	0 34,064 2,260 457 286 173 462 487 313 314 462 1822 387 313 1466 188 272 478 311 419 193 3,646 462 518 578 296 417 372 1666 1,414 873 1,502 138 397 651 316 1,016 3,404 378 288 1,345	0 32,542 1,591 1,591 0 0 0 0 0 0 0 0 1,892 1,892 1,892 1,892 1,892 0 0 0 0 0 0 0 0 0 0 0 0 0 0 0 0 0 0 0	Wewak UC4	35,029 1,592 1,592 1,592 1,592 2,427 243 854 544 786 3,072 895 1,284 386 507 2,147 2,147 1,685 330 917 438 1,045 1,045 3,149 2,367	5,001 221 221 221 221 221 30 30 113 150 50 99 375 131 150 44 50 303 303 299 170 79 153 464 350	17,124 799 799 799 1,123 114 411 411 234 364 1,496 435 629 1,026 805 1,026 805 1,026	01.03.18 01.03.18 01.03.18 01.03.18 01-02.03.18 01-02.03.18 01-02.03.18 02-03.03.18 02-03.03.18 02-03.03.18 02-03.18 02-03.18	74 7 1 1 1 1 1 1 1 1 1 1 1 1 1 1 1 1 1 1	1 1 1 1 1 1 1 1 1 1 1 1 1 1 1 1 1 1 1	1 1 1 1 1 1 1 1 1 1 1 1 1 1 1 1 1 1 1	0 0 0 0 0 0 0 0 0 0 0 0 0	1,997 100 100 100 100 284 30 106 50 98 179 129 0 50 202 202 42 75 209 0 0 115 115	Radio ESP	Road included under Wewak Hill included under Dagua road included under Dagua road included under Dagua road included under Dagua road Road Road Road Road Same as sepik timbers Road included with Saksak compound included with Saksak compound included with Manusar Road Included with Mansau Included with Mansau Included with Kaindi T/c Road Road Road Included in Kiuya Included in Kiuya Included in Kiuya Included Road Road Road Road Road Road Road Road
1 2 3 3		Ward 1 Ward 1 Wewak Hill Noresman Avenue Kenna V.C. Avenue Hill Street The Centre Memorial Drive Scenic Drive Ward 2 Island Compound Dagua Road Dagua Road Section 11 Mongnuil Compound Native labour cmpn Yo Settlement/Mangoro Compound Dump/Island Compound Ward 3 Sepik Timbers Sejk Timbers Sejk Timbers Saksak Compound Kamanabit Community School Saksak Settlement Manusara Settlement Mission Compound Ward 3 Sepik Timbers Sejk Timbers	0 34,064 34,064 457 286 173 462 482 387 313 466 1822 2300 3133 1466 1688 5788 296 836 4177 372 478 311 541 541 541 541 138 378 1502 378 298 340 378 298	0 32,542 1,591 1,591 0 0 0 0 0 0 0 0 1,892 1,892 1,892 1,892 1,892 0 0 0 0 0 0 0 0 0 0 0 0 0 0 0 0 0 0 0	Wewak UC4	35,029 1,592 1,592 1,592 1,592 2,427 243 854 786 3,072 895 1,284 386 507 2,147 2,147 1,685 330 917 438 1,045 1,045 3,149 2,367 782	5,001 221 221 221 221 30 113 150 150 303 303 303 299 150 150 153 464 350 114	17,124 799 799 799 1,123 114 411 411 411 411 411 411 411 411 41	01.03.18 01.03.18 01.03.18 01.03.18 01-02.03.18 01-02.03.18 01-02.03.18 02-03.03.18 02-03.03.18 02-03.03.18 02-03.18 02-03.18	74 7 1 1 1 1 1 1 1 1 1 1 1 1 1 1 1 1 1 1	37 1 1 1 1 1 1 1 1 1 1 1 1 1 1 1 1 1 1 1	1 1 1 1 1 1 1 1 1 1 1 1 1 1 1 1 1 1 1	0 0 0 0 0 0 0 0 0 0 0 0 0 0	1,997 100 100 100 100 284 30 106 50 98 179 129 0 50 202 202 75 209 0 0 115 115 0	Radio ESP	Road included under Wewak Hill included under Dagua road included under Dagua road included under Dagua road included under Dagua road Road Road Road Road Road Same as sepik timbers Road included with Saksak compound included with Saksak compound included with Manusar Road Road Included with Manusar Road Included with Mansau Included with Kaindi T/c Road Road Road Included in Kiuya Included in Kiuya Included in Kiuya Road Road Road Road Road Road Road Roa

LLG	WARD	VILLAGE	Estimated 2017 Data Based On 2000 Census	Estimated 2017 Data Based On 2014 Data	Health Centre	Population Surveyed	House Holds Surveyed	Nets Issued	Date Of Distribution	Village	Digicel	Bmobile	Citifon	Houses With Radios	Radio Networks	Comment
		Kuiya PTC	343	0	Wewak UC4					1						Included with National work
9		Ward 9	2,857	2,249		2,162	314	1,040		5	1	1	0	0		
		Kreer Heights	580	2,249	Wewak UC4	2,162	314	1,040	25.02.18	1	1	1	0	0	Radio ESP	Road
		Kreer S 50, 52,48)	516	0	Wewak UC4					1						Included with Kreer heights
		Kreer Hght S: 54	412	0	Wewak UC4					1						Included with Kreer heights
		Kreer Hght S: 49	582	0	Wewak UC4					1						Included with Kreer heights
		Kr 53,31,32,28,30	767	0	Wewak UC4					1						Included with Kreer heights
10		Ward 10	3,340	3,160		2,865	427	1,389		3	3	3	0	222		
		Boram hosp.area	1,555	3,160	Wewak UC4	431	60	204	23-24.02.18	1	1	1	0	45	Radio ESP	Road
		Boram Rd Beach Front	393	0	Wewak UC4	636	97	312	23-24.02.18	1	1	1	0	94	Radio ESP	Road
		Kreer Beach Settlement	1,391	0	Wewak UC4	1,798	270	873	23-24.02.18	1	1	1	0	83	Radio ESP	Road
11		Ward 11	2,420	2,299		1,844	322	956		6	2	2	0	216		
		Brm DCA Airport	718	2,299	Wewak UC4					1						Included with boram bch settlement
		Boram Bch Settlement	141	0	Wewak UC4	1,541	259	786	22.02.18	1	1	1	0	154	Radio ESP	Road
		Korogogo-Kandege/Magon #2 Settler	464	0	Wewak UC4					1						Included with Magon
		Magom Village	283	0	Wewak UC4	303	63	170	22.02.18	1	1	1	0	62	Radio ESP	Road
		Magom Settlement	358	0	Wewak UC4					1						Included with Magom village
		Boram DCA Compound	456	0	Wewak UC4					1						Included with DCA Airport
12		Ward 12	3,113	1,843		2,225	312	1,249		7	1	1	0	0		
		Moem B'cks ""a"" Matmat H'qtrs	368	1,843	Wewak UC4					1						
		Moem B'cks B Type 1 Quarters	800	0	Wewak UC4	2,225	312	1,249	03.03.18	1	1	1	0		Radio ESP	Road
		Moem B'cks C Type 2 Quarters	348	0	Wewak UC4					1						Included withB Quarters
		Moem B'cks D Type Quarters	246	0	Wewak UC4					1						Included withB Quarters
		Moem B'cks E Type Quarters	390	0	Wewak UC4					1						Included withB Quarters
		Moem B'cks "F"	385	0	Wewak UC4					1						Included withB Quarters
		Moem B'cks "G" Officers	575	0	Wewak UC4					1						Included withB Quarters
13		Ward 13	3,927	4,202		4,042	654	1,973		9	6	6	0	247		
		Nuigo 1st/2nd/3rd Street	733	4,202	Wewak UC4	770	138	396	27.02.18	1	1	1	0	99	Radio ESP	Road
		Niugo 4th Street	257	0	Wewak UC4	85	14	39	27.02.18	1	1	1	0	2	Radio ESP	Road
		Niugo 8th Street	410	0	Wewak UC4	198	34	92	27.02.18	1	1	1	0	0	Radio ESP	Road
		Niugo 6th Street	531		Wewak UC4					1						Road
		Niugo 7th Street	306	0	Wewak UC4	301	50	157	27.02.18	1	1	1	0	0	Radio ESP	Road
		Nuigo 10th Street	183	0	Wewak UC4					1						Road
		Suago/Tangugo	750	0	Wewak UC4	883	136	420	27.02.18	1	1	1	0		Radio ESP	Road
		Niugo Settlement	256	0	Wewak UC4					1						Road
		Nuigo	499	0	Wewak UC4	1,805	282	869	27.02.18	1	1	1	0	146	Radio ESP	Road
14		Ward 14	2,015	1,625	L	1,765	257	855		4	4	4	0	17		
		CIS Boram	999	1,625	Wewak UC4	315	50	154	22.02.18	1	1	1	0	9	Radio ESP	Road
		Perigo Police Barracks	388	0	Wewak UC4	290	49	144	22.02.18	1	1	1	0	0	Radio ESP	Road
		DCA Compound	267	0	Wewak UC4	406	48	196	22.02.18	1	1	1	0	0	Radio ESP	Road
		Perigo	360	0	Wewak UC4	754	110	361	22.08.18	1	1	1	0	8	Radio ESP	Road
15		Ward 15	1,845	2,140		2,473	320	1,176		3	3	3	0	0		1
		Windjammer	671	2,140	Wewak UC4					1	1	1	0		Radio ESP	Included with Meni village
		Meni Village	454	0	Wewak UC4	2,473	320	1,176	TBA	1	1	1	0		Radio ESP	Road
		Imbongs Imeni S'ment/Siao Kagra S'n	720	0	Wewak UC4					1	1	1	0		Radio ESP	Included with Meni village

ANNEX FOUR

EAST SEPIK PROVINCE YANGORU SAUSSI DISTRICT POPULATION 2017 LLIN REPORT SUMMARY SHEET

		VILLAGE	Estimated 2017 Data Based On 2000 Census	Estimated 2017 Data Based On 2014 Data	Health Centre	Population Surveyed	House Holds Surveyed	Nets Issued	Date Of Distribution		·	Bmobile		Houses With Radios	Radio Networks	Comment
	ORU S		75,111	75,111		73,755	14,945	36,949		183	182	0	0	2,758	181	
		ORU RURAL EN \ KARAPIA	23,450 958	22,887 1,081		22,464 935	4,223 159	10,839 447		49 2	49 2	0	0	755 55	48	
	_	Karapia	526	597	Yangoru HC	537	88	257	17.11.17	1	1	0	0	5	NBC	Road
		Pachen	432	484	Yangoru HC	398	71	190	17.11.17	1	1	0	0	50	NBC	Road
2		DRU STATION	426	446		427	79	204	.= =	1	1	0	0	30	1100	
2		Yangoru Stn OROUN	426 517	446 272	Yangoru HC	427 457	79 89	204 219	17.11.17	1	1	0 0	0 0	30 16	NBC	Road
		NUMBOROUN	517	272	Yangoru HC	457	89	219	18.11.17	1	1	0	0	16	NBC	Road
4	BAIMU		1,098	1,121	- ranigara riv	1,056	221	515		3	3	0	0	69		
		Hangererak	275	318	Yangoru HC	221	40	105	17.11.17	1	1	0	0	16	NBC	Road
		Herengei	223	219	Yangoru HC	199	50	106	17.11.17	1	1	0	0	8	NBC	Road
		Baimuru NDUON	600 1,123	584 1,118	Yangoru HC	636 1,104	131 181	304 527	17.11.17	4	1 4	0	0 0	45 66	NBC	Road
3	BUNILI	Bukienduon	471	331	Yangoru HC	453	74	216	16.11.17	1	1	0	0	46	NBC	Road
		Saina	317	329	Yangoru HC	357	57	171	16.11.17	1	1	0	0	18	NBC	Road
		Sausenduon	288	233	Yangoru HC	204	34	97	16.11.17	1	1	0	0	2	NBC	Road
		Negrie Mission	47	224	Yangoru HC	90	16	43	16.11.17	1	1	0	0	0	NBC	Road
6		MBANJA Maranbanja	764 764	621 621	Yangoru HC	719 719	119 119	352 352	16.11.17	1	1	0	0	31 31	NBC	Road
7	SIMA	Maranbanja	936	1,127	rangoru nc	1,078	201	516	10.11.17	2	2	0	0	20	INDC	Roau
		Hambley	220	255	Yangoru HC	218	43	105	15.11.17	1	1	0	0	4	NBC	Road
		Sima	716	871	Yangoru HC	860	158	411	15.11.17	1	1	0	0	16	NBC	Road
8	HOWI \	WAMAINA	797	993		973	194	468	47=	3	3	0	0	55	N.D.C	
		Howi Wamaina	203 383	254 283	Yangoru HC Yangoru HC	304 418	70 82	147 201	17.11.17 17.11.17	1	1	0	0	30 23	NBC NBC	Road Road
		Pangu	211	455	Yangoru HC Yangoru HC	251	42	120	17.11.17	1	1	0	0	23	NBC	Road
9		AMBOKON	1,134	911	go.u 110	777	155	372		2	2	0	0	11		11000
		Ambokon	738	394	Yangoru HC	349	61	167	18.11.17	1	1	0	0	0	NBC	Road
		Kufar	396	517	Yangoru HC	428	94	205	18.11.17	1	1	0	0	11	NBC	Road
10		IGU \ MOMBUK	863	1,000		943	187	463		2	2	0	0	25	1100	
		Mombuk Siniangu	545 317	648 353	Yangoru HC Yangoru HC	645 298	123 64	309 154	18.11.17 18.11.17	1	1	0	0	11 14	NBC NBC	Road Road
11	WITUP		1,194	585	rangoru nc	541	100	259	10.11.17	1	1	0	0	0	INDC	Roau
	******	Witupe 1	1,194	585	Yangoru HC	541	100	259	14.11.17	1	1	0	0	0	NBC	Road
12	KORO	·	988	926	Ü	992	170	474		2	2	0	0	0		
		kumbi	419	384	Yangoru HC	454	72	217	14.11.17	1	1	0	0	0	NBC	1day/trek
		koro	569	543	Yangoru HC	538	98	257	14.11.17	1	1	0	0	0	NBC	Road
13	MAKAN	MBU Makambu	856 542	1,086 713	Yangoru HC	959 566	179 100	459 272	17.11.17	1	1	0	0	0	NBC	1day/trek
		Pangeimbit	314	373	Yangoru HC	393	79	187	17.11.17	1	1	0	0	0	NBC	1day/trek
14	KINIAM		1,130	1,165	rangorario	1,002	199	479	17.111.17	2	2	0	0	0	NDO	rudy/trok
		Kamatogu	374	343	Yangoru HC	383	70	183	17.11.17	1	1	0	0	0	NBC	1day/trek
		Kiniambu	756	822	Yangoru HC	619	129	296	17.11.17	1	1	0	0	0	NBC	1day/trek
15		MO 1, 2 & 3	811	712	V	733	143	350	47.44.47	1	1	0	0	0	NDO	D 1
16	MEROI	Haripmo	811 757	712 741	Yangoru HC	733 811	143 148	350 392	17.11.17	2	1 2	0 0	0	0 23	NBC	Road
10	_	Maringe	454	467	Yangoru HC	450	75	215	17.11.17	1	1	0	0	11	NBC	Road
		Merohombi	303	274	Yangoru HC	361	73	177	17.11.17	1	1	0	0	12	NBC	Road
17	KWAH		577	650		599	118	285		1	1	0	0	25		
40	HAGAN	Kwahuie	577	650 936	Yangoru HC	599	118	285	18.11.17	2	1	0 0	0	25	NBC	Road
10		Hagama 1&2	892 650	669	Yangoru HC	980 757	185 149	473 367	16.11.17	1	1	0	0	101 89	NBC	Road
		Numiesoli	242	268	Yangoru HC	223	36	106	16.11.17	1	1	0	0	12	NBC	Road
19	SOLI		1,450	1,425		1,194	227	588		4	4	0	0	47		
		Ambosou	251	336	Yangoru HC	234	46	114	21.11.17	1	1	0	0	9	NBC	Road
		Soli 1 Waragembe	377 239	296 338	Yangoru HC Yangoru HC	410 259	79 52	197 135	21.11.17 21.11.17	1	1	0	0	17 7	NBC NBC	Road Road
		Soli 2	583	454	Yangoru HC	291	50	142	21.11.17	1	1	0	0	14	NBC	Road
20	PARIN		1,317	1,471	- ranigara riv	1,377	288	683		2	2	0	0	44		
		Parina	575	690	Yangoru HC	824	173	409	20.11.17	1	1	0	0	22	NBC	Road
0.1		Waramuru	742	782	Yangoru HC	553	115	274	20.11.17	1	1	0	0	22	NBC	Road
21	AMBUR	KENJA Ambukanja	723 723	714 714	Yangoru HC	661	110 110	316 316	20.11.17	1	1	0	0	38 38	NBC	Road
22	KIARIV		685	711	go.u 110	827	163	402		1	1	0	0	10		11000
		kiarivu	685	711	Yangoru HC	827	163	402	20.11.17	1	1	0	0	10	NBC	Road
23	KWOR.		1,045	916		869	164	422		2	2	0	0	13		
		Kworabri 1 Kworabri 2	687 358	256 660	Yangoru HC Yangoru HC	244 625	50 114	119 303	13.11.17 13.11.17	1	1	0	0	5 8	NBC NBC	Road Road
24		MIE \ SENGRI 494	776	548	Yangoru HC	708	114 100	303 338	13.11.17	1	1	0	0	26	NBC	Road
24		Simbomie/Sengri	776	548	Yangoru HC	708	100	338	18.11.17	1	1	0	0	26	NBC	Road
25		BOLYE 2	652	618		701	133	340		2	2	0	0	49		
		Inagombi	259	174	Yangoru HC	230	46	111	16.11.17	1	1	0	0	17	NBC	Road
		Yekimbolye	393	444	Yangoru HC	471	87	229	16.11.17	1	1	0	0	32	NBC	Road
26	KAMAN	NJAN Kamanjan	399	464	Yangoru HC	470 470	88 88	225 225	14.11.17	1	1	0	0	1	NBC	Road
27	WITUP		583	528	rangora HO	571	123	271	17.11.17	1	1	0	0	0	NDC	Noau
		Witupe 2	583	528	Yangoru HC	571	123	271	14.11.17	1	1	0	0	0	NBC	Road
				0												
	BOR RU		18,078	18,219		17,235	3,700	8,963		49	49	0	0	968	49	
1	KININIE		1,262	1,038	Kuhalia 110	970	193 40	486	24 44 47	4	4	0	0	22	007.000	Dood
		Kininien Sufonduo	372 361	220 321	Kubalia HC Kubalia HC	190 318	40 60	96 157	24.11.17 24.11.17	1	1	0	0	5 4), 90.7, 98.3), 90.7, 98.3	Road Road
		Kusambuk Pri.Sch	27	54	Kubalia HC	83	19	43	24.11.17	1	1	0	0	3), 90.7, 98.3), 90.7, 98.3	Road
		Yekembole 1	501	443	Kubalia HC	379	74	190	24.11.17	1	1	0	0	10	c, 90.7, 98.3	Road
2	HARUA	4	778	682		624	150	354		1	1	0	0	65		
		Harua	778	682	Sassoya HC	624	150	354	04-05.12.17	1	1	0	0		Radio Wewa	All nets issued 14 yet to collect
3	WAMA	IAN Wamaian	804 804	710 710	Kubalia HC	756 756	175 175	393 393	25.11.17	1	1	0	0	25 25	M 90.7, 93.	Road
		NUMBOGU	775	690	Nubalia NU	626	175	393 335	20.11.1/	3	3	0	0	45	IVI 30.1, 93.	Nuau

		T							1							1
			Estimated	Estimated 2017												
			2017 Data	Data		Population	House	Nets	Date Of		.		0	Houses	Radio	
LLG	WARD	VILLAGE	Based On 2000	Based On	Health Centre	Surveyed	Holds Surveyed	Issued	Distribution	Village	Digicel	Bmobile	Citifon	With Radios	Networks	Comment
			Census	2014			Surveyeu							Raulos		
				Data	0	400	00	57	04.05.40.47			_	•		N P 14/	All and the state of the state
-		Huragore kininumbogu	149 262	155 265	Sassoya HC Sassoya HC	102 230	28 39	57 118	04-05.12.17 04-05.12.17	1	1	0	0	8 25	Radio Wewa Radio Wewa	All nets issued /Road All nets issued /Road
		Sasse Numbogu	363	270	Sassoya HC	294	66	160	06-07.12.17		1	0	0	12	Radio Wewa	All nets issued /Road
5	NYAGA	ANDOGUM	916	931	Caccoya 110	868	212	460	00 01112111	3	3	0	0	55	tadio Tronc	/ III Floto lobada / Flota
		Nyagandogum 1	148	176	Sassoya HC	150	45	88	04-05.12.17	1	1	0	0	4	Radio Wewa	All nets issued /Road
		Nyagandogum 2	539	507	Sassoya HC	406	100	217	04-05.12.17	1	1	0	0	15	Radio Wewa	All nets issued /Road
	NEIMU	Nyagandogum 3	229 911	248 874	Sassoya HC	312 881	67 169	155 448	04-05.12.17	1	1	0 0	0	36 0	Radio Wewa	All nets issued /Road
ь	INEIIVIU	Neimu	911	874 874	Sassoya HC	881	169	448	06.12.17	1	1	0	0		Radio Wewa	All nets issued /Road
7	NIAHO		479	590	Sassoya HC	534	99	254	00.12.17	1	1	0	0	66	taulo vvewa	All flets issued / Road
		Niahombi	479	590	Sassoya HC	534	99	254	06.12.17	1	1	0	0	66	Radio Wewa	All nets issued /Road
8	MUSU	HAGEN	379	453		451	107	223		1	1	0	0	0		
		Mushagen	379	453	Sassoya HC	451	107	223	06.12.17	1	1	0	0		Radio Wewa	All nets issued /Road
9	WALE	MBA Walemba	435 435	511 511	Sassoya HC	370 370	91 91	190 190	06.12.17	1	1	0	0	50	Radio Wewa	All nets issued /Road
10	NUMB		588	673	Sassuya no	805	134	400	06.12.17	3	3	0	0	41	kaulo Wewa	All flets issued /Road
		Hariegen	126	196	Sassoya HC	214	39	112	06.12.17	1	1	0	0	37	Radio Wewa	All nets issued /Road
		Numbogu	459	478	Sassoya HC	543	80	264	06.12.17	1	1	0	0		Radio Wewa	All nets issued /Road
		Nindinumbo C/Sch	3	0	Sassoya HC	48	15	24	04-05.12.17	1	1	0	0	4	Radio Wewa	All nets issued /Road
11	ABAW		1,004	1,014		895	168	444		1	1	0	0	26		
12	HAMBI	Abawia	1,004 1,287	1,014 1,250	Sassoya HC	895 1,081	168 233	444 550	06-07.12.17	3	3	0 0	0	26 8	Radio Wewa	All nets issued /Road
12	HAIVID	Hambuke 1	742	305	Sassoya HC	446	99	221	06-07.12.17	1	1	0	0		Radio Wewa	All nets issued /Road
		Hambuke 2	539	496	Sassoya HC	421	84	216	06-07.12.17	1	1	0	0		Radio Wewa	All nets issued /Road
		Hambuke Com. Sch	6	449	Sassoya HC	214	50	113	06-07.12.17	1	1	0	0	F	Radio Wewa	All nets issued /Road
13	HANIA		886	754		813	189	434		3	3	0	0	49		411
<u> </u>	ļ	Haniak 1	291	754	Sassoya HC	619	139	323	05.12.17	1	1	0	0	33	Radio Wewa	All nets issued /Road
<u> </u>	-	Basik pngbc Haniak 2	38 558	0	Sassoya HC Sassoya HC	194	50	111	05.12.17	1	1	0	0	16	Radio Wewa	Included under Haniak 1 All nets issued /Road
14	NIUMIN	NDOGUM	1,042	807	- Jassoya I IO	890	199	452	00.12.11	1	1	0	0	60	AGO WEWE	/ III Hoto Iooudu / NUdu
		Niumindogum	1,042	807	Sassoya HC	890	199	452	05.12.17	1	1	0	0	60	Radio Wewa	All nets issued /Road
15	NANG	UMARUM	891	895	,	860	199	454		1	1	0	0	26		
		Nangumarum	891	895	Sassoya HC	860	199	454	05.12.17	1	1	0	0	26	Radio Wewa	All nets issued /Road
16	TANGO		709	846	0	711	162	367	00.40.47	3	3	0	0	48	N P 14/	All and the All Park
		Tangori 1 Tangori Chambers	418 20	542	Sassoya HC Sassoya HC	447 85	93 15	225 41	08.12.17 08.12.17	1	1	0	0	48	Radio Wewa Radio Wewa	All nets issued /Road All nets issued /Road
		Waninkuikom	270	304	Sassoya HC	179	54	101	08.12.17	1	1	0	0		Radio Wewa	All nets issued /Road
17	SASSC		613	663		787	150	416		2	2	0	0	60		
		Sassoya	548	553	Sassoya HC	552	100	284	05.12.17	1	1	0	0	48	Radio Wewa	All nets issued /Road
		Sassoya Mission	64	111	Sassoya HC	235	50	132	05.12.17	1	1	0	0	12	Radio Wewa	All nets issued /Road
18	TANGO		452	436	0	375	89	199	00.40.47	2	2	0	0	4	N P 14/	All
		Handrandogum Tangori 2	225 228	237 199	Sassoya HC Sassoya HC	148 227	39 50	80 119	08.12.17 08.12.17	1	1	0	0	4	Radio Wewa Radio Wewa	All nets issued /Road All nets issued /Road
19	PAMBA	ANIENG	856	798	Oassoya 110	765	169	418	00.12.17	2	2	0	0	71	tadio vvewa	All field issued /Road
		kuiakom	426	360	Sassoya HC	381	70	199	08-09.12.17	1	1	0	0	27	Radio Wewa	All nets issued /Road
		Pambanieng	430	438	Sassoya HC	384	99	219	08-09.12.17	1	1	0	0	44	Radio Wewa	All nets issued /Road
20	HUARI	POGUM	699	862		690	143	366		2	2	0	0	40		
		Huaripogum Koiruo	390 310	421 441	Sassoya HC Sassoya HC	373 317	82 61	199 167	06.12.17 06.12.17	1	1	0	0		Radio Wewa Radio Wewa	All nets issued /Road All nets issued /Road
21	NUNG		646	742	Sassuya no	742	135	370	06.12.17	2	2	0	0	28	Radio Wewa	All fiels issued /Road
	110110	Nungori 1	204	281	Sassoya HC	306	42	151	06.12.17	1	1	0	0		Radio Wewa	All nets issued /Road
		Nungori 2	441	461	Sassoya HC	436	93	219	08.12.17	1	1	0	0	F	Radio Wewa	nets issued.30 nets yet to distrib
22	PARA		756	955		844	215	465		4	4	0	0	97		
		Handra	346	528	Sassoya HC	265	83	141	08.12.17	1	1	0	0		Radio Wewa	All nets issued /Road
		Handarahu Para	156 229	164 263	Sassoya HC Sassoya HC	127 305	32 61	69 174	06-07.12.17 06-07.12.17	1	1	0	0	1 35	Radio Wewa Radio Wewa	All nets issued /Road All nets issued /Road
		Handra Com. Sch	25	0	Sassoya HC	147	39	81	08.12.17	1	1	0	0	28	Radio Wewa	
23	PAPAR		913	1,044		897	186	485		4	4	0	0	82		
		Paparom 1	363	284	Sassoya HC	246	49	138	08.12.17	1	1	0	0	17	Radio Wewa	All nets issued /Road
		Paparom 2	284	284	Sassoya HC	209	50	114	08.12.17	1	1	0	0	36	Radio Wewa	All nets issued /Road
		Paparom 3 Paparom 4	266	258 218	Sassoya HC Sassoya HC	265 177	49 38	136 97	08.12.17 08.12.17	1	1	0	0	3 26	Radio Wewa Radio Wewa	All nets issued /Road All nets issued /Road
	1	. ариготт т	0	210	ousseya i io	177	30	31	00.12.11	- '-		Ü	U	20	AGO WEWE	/ III Hoto Issueu / NUdu
SAUS	SO RU	IRAL	13,825	14,547		14,353	3,011	7,109		43	42	0	0	927	42	
1	URIEG		756	615		578	104	290		1	1	0	0	33		
<u> </u>	JAPAR	Uriegembi	756 704	615	Marinumbo AP	578	104	290	02.12.17	1	1	0	0	33	Radio Wewa	All nets issued /Road
$\frac{2}{}$	JAPAR	Japaraka	701 701	708 708	Marinumbo AP	660	150 150	343 343	03.12.17	1	1	0	0	66	Radio Wewa	All nets issued /Road
3	YARI\	NUNGAWA	275	363		388	66	191		2	2	0	0	17		
É		Yari		150	Kubalia HC2	174	29	83	16.11.17	1	1	0	0		R. Wewak	Road
		Yari/Nungawa	275	212	Kubalia HC2	214	37	108	16.11.17	1	1	0	0	17	FM	Road
4	YUMUI		589	570	Kub-!:- ! !00	634	135	310	47 44 47	1	1	0	0	13	D ///-	D1
-	TUONI	Yumungu	589 1,276	570 1,226	Kubalia HC2	634 1,193	135 261	310 588	17.11.17	1 2	2	0 0	0	13 70	R. Wewak	Road
٣	. 55140	Tuanombu	1,098	996	Kubalia HC2	921	215	453	19.11.17	1	1	0	0		FM, 98.5, N	Road
		Kubalia stn	178	230	Kubalia HC2	272	46	135	19.11.17	1	1	0	0	12	NBC Wewa	Vicinity
6	MUNJI		1,351	1,035		1,074	229	544		2	2	0	0	35		
		Munji 1	707	512	Kubalia HC2	543	119	283	19.11.17	1	1	0	0	29	Newak,FM	Road
7	SUANI	Munji 2 DOGUM	644 1,042	523 1,135	Kubalia HC2	531 1,117	110 234	261 546	19.11.17	1 2	1 2	0 0	0	6 24	Wewak,FM	Road
		Suandogum	731	724	Kubalia HC2	748	148	367	19.11.17	1	1	0	0	14	Wewak,93	Road
		Mapringa	311	411	Kubalia HC2	369	86	179	19.11.17	1	1	0	0	10	5. FM,93 F	Road
8	ROFU	NDOGUM	773	865		847	172	403		2	2	0	0	146		
		Rofundogum	723	865	Kubalia HC2	799	163	379	19.11.17	1	1	Yes	0	73	Wewak, 93	Road
_	MINDO	Turingi Com.Sch	50 911	0 1,012	Kubalia HC2	48 1,206	9 249	24 586	19.11.17	1 4	1 4	Yes 0	0	73 51	Wewak, 93	Road
9		Bima 1	281	1,012 434	Kubalia HC2	1,206 488	99	243	19.11.17	1	1	0	0	6	R. ESP	Road
		Mindogum	211	273	Kubalia HC2	240	50	114	19.11.17	1	1	Yes	0	11	93.5 FM	Road
		Bima 2	255	175	Kubalia HC2	231	50	109	19.11.17	1	1	0	0	18	NBC Wewa	3 Hr Trek
		Bima 3	165	129	Kubalia HC2	247	50	120	19.11.17	1	1	0	0	16	R. Wewak	4 Hr Trek
10	TIMBU	NANGUA IChuinumhu	668	882	Kub-1:- 1100	828	193	406	10 11 17	3	3	0	0	48	D CCC	nd/45 mino Tl-f T'l
	 	Chuinumbu Kwliangua	189 116	201 271	Kubalia HC2 Kubalia HC2	195 191	47 46	96 95	18.11.17 18.11.17	1	1	0	0	9	R. ESP	ad/ 15 mins Trek from Timbunan Road
		Timbunangua	363	410	Kubalia HC2	442	100	215	18.11.17	1	1	0	0	27	NBC	Road
_11	WERIN	MAN	529	554		508	148	249		4	4	0	0	60		
	1	Belmo	159	148	Kubalia HC2	123	38	60	18.11.17	1	1	0	0	5	95 FM	1 Day Trek
				400	Kubalia HC2	127	33	62	18.11.17	1	1	0	0	6	R. ESP	1 Day Trek
		Mangem	116	102	Nuballa 1102	121	33	02	10.11.17		- 1	U	U	U	N. LOF	i Day Hek

	1			ı	ı		ı			1						
			Estimated	Estimated 2017												
l			2017 Data	Data		Population	House	Nets	Date Of	l				Houses	Radio	_
LLG	WARI	VILLAGE	Based On	Based On	Health Centre	Surveyed	Holds	Issued	Distribution	Village	Digicel	Bmobile	Citifon	With	Networks	Comment
			2000 Census	2014		Ť	Surveyed							Radios		
			Cerisus	Data												
		Weriman	179	184	Kubalia HC2	160	50	79	18.11.17	1	1	0	0	39	95 FM	1 Day Trek
		Sotange	75	121	Kubalia HC2	98	27	48	18.11.17	1	1	0	0	10	R. ESP	1 Day Trek
12	BARA		580	524	14 1 11 1100	499	103	242		1	1	0	0	39		
40	DEDIA	Bararat	580	524	Kubalia HC2	499	103	242	18.11.17	1	1	0	0	39	93 FM.	Road
13	PERIN	Peringa	350 350	525 525	Kubalia HC2	438 438	72 72	212 212	18.11.17	1	1	0	0	34 34	R. ESP	Road
14	WEMI		374	472	Ruballa I IC2	527	100	258	10.11.17	1	1	0	0	29	K. LOF	Noau
- '	****	Wambe	374	472	Kubalia HC2	527	100	258	17.11.17	1	1	Yes	0	29	90.7	Road
15	RABIA		702	693		692	123	342		4	4	0	0	41		
		Rabiawa	440	455	Kubalia HC2	370	61	184	17.11.17	1	1	0	0	24	IBC, 90.5 FI	Road
		Madawa	239	238	Kubalia HC2	220	42	108	17.11.17	1	1	0	0	11	0.7 R. Wew	Road
		Mongen Pri Sch.(New)		NEW	Kubalia HC2	33	6	16	20.11.17	1	1	0	0		NBC R. E.S	Road
		Nagam SDA	24	0	Kubalia HC2	69	14	34	20.11.17	1	1	0	0		IBC, 90.5 FI	Road
16	KAME	BARAKA	577	693		549	113	263		6	5	0	0	27		
	-	Kambaraka koiru	193 137	279 415	Kubalia HC2 Kubalia HC2	134 189	25 39	63 89	16.11.17 16.11.17	1	1	0	0	9 5	NBC E.S. NBC R. E.S	Road Road
		Amato	149	413	Kubalia HC2	123	27	60	16.11.17	1	1	0	0	9	NBC R. E.S	Road
		koptuwe	53	0	Kubalia HC2	90	18	44	16.11.17	1	1	0	0	4	NBC R. E.S	Road
		Taiwa	14	0	Kubalia HC2					1						Non Existant
		Urimo com.Sch	30	0	Kubalia HC2	13	4	7	16.11.17	1	1	0	0	0	0	Road
17	WAM	ANGU	305	434		400	80	193		2	2	0	0	18		
		Wamangu	248	434	Kubalia HC2	313	60	150	16.11.17	1	1	0	0	0	R. E.S.P	Road
<u> </u>		Kamabruka C/Sch	57	0	Kubalia HC2	87	20	43	16.11.17	1	1	0	0	18	R. E.S.P	Road
18	JAPA	RAKA 1	589	717	Mories	690	147	370	02 40 17	1	1	0	0	71	Podic M	All note leaved (D)
10	PORC	Japaraka 1	589 668	717 804	Marinumbo AP	690 743	147 179	370 380	03.12.17	1	1	0	0	71 40	tadio Wewa	All nets issued /Road
18	FURC	Porombe	668	804 804	Marinumbo AP	743	179 179	380	02.12.17	1	1	0	0	40	kadio Wewa	All nets issued /Road
20	SEGO		339	293		301	63	150	V=.14.11	1	1	0	0	2	.30.0 11000	, 100a0a / Noau
		Segero	339	293	Kubalia HC2	301	63	150	19.11.17	1	1	0	0	2	93.1	Road
21	KUSA		471	428		481	90	243		1	1	0	0	63		
		Kusaun	471	428	Marinumbo AP		90	243	01.12.17	1	1	0	0	63	kadio Wewa	All nets issued /Road
				0												
		GORU RURAL	19,758	19,458		19,703	4,011	10,038		42	42	0	0	108	42	
1	KUML		839 485	1,063 738	Naciminael HC	905 667	190 140	478 358	29.11.17	2	1	0	0	0	95.3FM	v2 bks/Dood
		Kumuon Winjuon	353	325	Nasimingel HC Nasimingel HC	238	50	120	29.11.17	1	1	0	0	0	95.3FM	x3 bks/Road x1 bk/Road
2	KUME	BUHUN	1,068	1,268	rvasiriirigerrio	987	197	512	23.11.17	3	3	0	0	0	33.31 W	XT DIVITORU
		Kumbuhun 1	342	319	Nasimingel HC	254	50	133	30.11.17	1	1	0	0	0	95.3FM	x1 bk/Road
		Kumbuhun 2	405	413	Nasimingel HC	249	50	129	30.11.17	1	1	0	0	0	95.3FM	x1 bk/Road
		Kumbuhun 3	320	535	Nasimingel HC	484	97	250	30.11.17	1	1	0	0	0	95.3FM	x2 bks/Road
3	WIHU	IN (BOINAM)	742	463		316	52	178		2	2	0	0	0		
		Boinam	426	284	Nasimingel HC	176	31	96	30.11.17	1	1	0	0	0	95.3FM	x1 bk/1 Day Trek
<u> </u>		Wihun	316	179	Nasimingel HC	140	21	82	30.11.17	1	1	0	0	0	95.3FM	x1 bk/1 Day Trek
4	HIMBI	RU \ BUKI	701	722	Nacionio nel IIO	751	142	355	04 40 47	2 1	2	0	0	0	OF OFM	O h.l /D
		Bukinara Himbru	341 360	390 332	Nasimingel HC Nasimingel HC	462 289	92 50	219 136	01.12.17 30.11.17	1	1	0	0	0	95.3FM 95.3FM	x2 bks/Road x1 bk/Road
	ALISU		778	1,044	Ivasiiiiiigei i iC	1,028	183	519	30.11.17	2	2	0	0	0	93.31 101	X I DIVINOAU
	ALIOC	Alisu	303	631	Nasimingel HC	347	83	173	02.12.17	1	1	0	0	0	95.3FM	x2 bks/Road
		Bubuami	474	412	Nasimingel HC	681	100	346	02.12.17	1	1	0	0	0	95.3FM	x2 bks/Road
6	BONA	AHITAM	572	616		618	110	336		2	2	0	0	0		
		Belegel	220	273	Nasimingel HC	298	49	173	30.11.17	1	1	0	0	0	95.3FM	x1 bk/Road
		Bonahitam	352	343	Nasimingel HC		61	163	30.11.17	1	1	0	0	0	95.3FM	x2 bks/Road
7	KABO		834	1,117		871	159	459		1	1	0	0	0		
L.,	VADO	Kaiboibus	834	1,117	Nasimingel HC	871 618	159	459	29.11.17	1	1	0	0	0	95.3FM	x4 bks/Road
-	TABO	MUNO Yabomuno	724 724	616 616	Nasimingel HC	618	100 100	312 312	30.11.17	1	1	0	0	0	95.3FM	x2 bks/Road
Ç	KRAG	GUMUN	555	524	Ivasiiiiiigei i iC	551	133	293	30.11.17	1	1	0	0	0	93.31 101	XZ DKS/NOAU
	1	Kragumun	555	524	Nasimingel HC	551	133	293	29.11.17	1	1	0	0	0	95.3FM	x3 bks/Road
10	BUKIT		1,280	1,271	Ü	1,274	268	649		3	3	0	0	0		
		Bukitu	610	579	Nasimingel HC	542	125	276	01.12.17	1	1	0	0	0	95.3FM	x3 BKS/Road
		Suanimbu	470	452	Nasimingel HC	508	93	243	01.12.17	1	1	0	0	0	95.3FM	x2 bksRoad
L .	14/11	Walgai	201	240	Nasimingel HC		50	130	01.12.17	1	1	0	0	0	95.3FM	x1 bk/Road
11	WING		704 704	821 921	Nacimina-1120	692 692	158 158	344 344	02 42 47	1	1	0	0	0	OF SEM	v/l blic/Do
10	WING	Wingei 1	704 946	821 962	Nasimingel HC	1,083	158 226	344 566	02.12.17	1 2	1 2	0 0	0	0	95.3FM	x4 bks/Road
- '		Wingei 2	267	962	Nasimingel HC		169	440	02.12.17	1	1	0	0	0	95.3FM	x4 bks/Road
	l	Wingei	679	0	Nasimingel HC		57	126	02.12.17	1	1	0	0	0	95.3FM	x2 bks/Road
13	BAPA		946	782		743	161	373		1	1	0	0	0		
	L	Bapandu 1,2,3	946	782	Nasimingel HC	743	161	373	01.12.17	1	1	0	0	0	95.3FM	x4 bks/Road
14	YEKIN		1,020	1,056	NI	972	250	531	04 10 :=	2	2	0	0	0	05.05	6 11 /m ·
<u> </u>	1	Yekingen	485	723	Nasimingel HC		150	300	01.12.17	1	1	0	0	0	95.3FM	x3 bks/Road
45	SARA	Belmo	534 1,166	333 1,102	Nasimingel HC	434 1,062	100 239	231 516	01.12.17	1 2	1 2	0	0	0 61	95.3FM	x2 bks/Road
18	JANA	Boim	669	584	Yangoru HC2	621	100	298	13.11.17	1	1	0	0	35	Nbc	Road
		Sara	496	518	Yangoru HC2	441	139	218	13.11.17	1	1	0	0	26	Nbc	Road
16	HOLI		982	790	J	1,012	167	480		2	2	0	0	47		
		Holik 1& 2	556	431	Yangoru HC2	546	89	259	13.11.17	1	1	0	0	35	Nbc	Road
		Yaraboim	426	359	Yangoru HC2	466	78	221	13.11.17	1	1	0	0	12	Nbc	Road
17	NINDI	EPOLYE	511	427	NI	501	91	230	04 10 :=	1	1	0	0	0	05.05	
	N.V.V.	Nindepolye	511	427	Nasimingel HC		91 05	230	01.12.17	1	1	0	0	0	95.3FM	x2 bks/Road
18	KWAL	AN Kwaian	448	469	Nasimingel HC	464 464	95 95	237 237	29.11.17	1	1	0	0	0	95.3FM	x2 bks/Road
10	DUNII		643	640	. taominger i iC	557	95	294	20.11.11	2	2	0	0	0	JJ.JI-IVI	∧∠ DNo/NUdu
	_ 51411	Duningi	281	290	Nasimingel HC	275	48	142	30.11.17	1	1	0	0	0	95.3FM	x1 bk/Road
		Kairiru	361	350	Nasimingel HC		49	152	30.11.17	1	1	0	0	0	95.3FM	x1 bk/Road
L		BORU	707	750	_	859	200	413		1	1	0	0	0		
20	MIAM		707	750	Nasimingel HC		200	413	03.12.17	1	1	0	0	0	95.3FM	x4 bks/Road
		Mamboru			<u> </u>	676	160	351	00.1-	1	1	0	0	0	0-1-	=
	NAME	BARI	701	765	Maria de la constanta			351	02.12.17	1	1	0			95.3FM	v4 bko/Dood
21	NAME	BARI Nambari 1&2	701 701	765	Nasimingel HC		160			^			0	0	93.3FW	x4 bks/Road
21		BAIM	701 701 858	765 856	_	890	199	461	01 12 17	2	2	0	0	0		
21	NAME	ARI Nambari 1&2 BAIM Aigulim	701 701 858 185	765 856 208	Nasimingel HC	890 269	199 50	461 144	01.12.17 01.12.17	1	2	0	0	0	95.3FM	x1 bk/Road
21	NAME MALA	BARI Nambari 1&2 BAIM Aigulim Malabaim	701 701 858	765 856	_	890 269	199	461	01.12.17 01.12.17		2 1 1	0	0	0		
21	NAME	BARI Nambari 1&2 BAIM Aigulim Malabaim	701 701 858 185 672	765 856 208 648	Nasimingel HC	890 269 621	199 50 149	461 144 317		1	2	0 0	0 0	0 0	95.3FM	x1 bk/Road
21 22 23	NAME ! MALA ! ILIPAI	BARI Nambari 1&2 BAIM Aigulim Malabaim M Ilipaim Ulokonahtu	701 701 858 185 672 687 490	765 856 208 648 814 611 202	Nasimingel HC Nasimingel HC	890 269 621 791 561 230	199 50 149 101 73 28	461 144 317 409 283 126	01.12.17	1 1 2 1	2 1 1 2 1	0 0 0 0 0	0 0 0 0 0	0 0 0 0 0	95.3FM 95.3FM	x1 bk/Road x3 bks/Road
21 22 23	NAME MALA	BARI Nambari 1&2 BAIM Aigulim Malabaim M Ilipaim Ulokonahtu NGI	701 701 858 185 672 687 490 196	765 856 208 648 814 611 202 287	Nasimingel HC Nasimingel HC Nasimingel HC Nasimingel HC	890 269 621 791 561 230 970	199 50 149 101 73 28 200	461 144 317 409 283 126 489	01.12.17 03.12.17 03.12.17	1 1 2 1 1 2	2 1 1 2 1 1 2	0 0 0 0 0	0 0 0 0 0	0 0 0 0 0	95.3FM 95.3FM 95.3FM 95.3FM	x1 bk/Road x3 bks/Road x2 bks/Road x1 bk/Road
21 22 23	NAME ! MALA ! ILIPAI	BARI Nambari 1&2 BAIM Aigulim Malabaim M Ilipaim Ulokonahtu	701 701 858 185 672 687 490 196	765 856 208 648 814 611 202	Nasimingel HC Nasimingel HC Nasimingel HC	890 269 621 791 561 230 970	199 50 149 101 73 28	461 144 317 409 283 126	01.12.17	1 1 2 1	2 1 1 2 1	0 0 0 0 0	0 0 0 0 0	0 0 0 0 0	95.3FM 95.3FM 95.3FM	x1 bk/Road x3 bks/Road x2 bks/Road

LLG	WARD	VILLAGE	Estimated 2017 Data Based On 2000 Census	2017 Data	Health Centre	Population Surveyed	House Holds Surveyed	Nets Issued	Date Of Distribution	Village	Digicel	Bmobile		Houses With Radios	Radio Networks	Comment
		Guningi	745	287	Nasimingel HC	561	100	278	03.12.17	1	1	0	0	0	95.3FM	x2 bks/Road
2	NIMBIH	l U	605	234		512	133	253		1	1	0	0	0		
		Nimbihu	605	234	Nasimingel HC	512	133	253	30.11.17	1	1	0	0	0	95.3FM	x3 bks/Road

