ROTARIANS AGAINST MALARIA



LONG LASTING INSECTICIDAL NET DISTRIBUTION REPORT

MADANG PROVINCE Bogia, Madang and Rai Coast Districts

Carried Out In Conjunction With The Provincial And District Government Health Services And The Church Health Services Of Madang Province

With Support From Against Malaria Foundation and Global Fund

16 September to 28 November 2017



Table of Contents

Executive Summary	3
Background	4
Schedule	6
Methodology	6
Results	10
Conclusions	12
Acknowledgements	13
Appendix One – History Of LLIN Distribution In PNG	15
Appendix Two – Malaria In Madang Compared With Other Provinces	18
Appendix Three - Malaria By Altitude	20
Appendix Four – Other Photographs	21
Appendix Four - Map Of Madang Showing Census Points Of 2000 Census	23

Annex One
Annex TwoDetailed Distribution Data For Bogia District
Detailed Distribution Data For Madang District
Detailed Distribution Data For Rai Coast District

Executive Summary

Madang is a province of PNG made up mostly of coastal planes of low altitude with mountains inland near the coast in Ria Coast District and along the border with the highlands provinces of Eastern Highlands, Chimbu, Jiwaka, Western Province and Enga. Some of the areas in the mountains are above 2000m which area considered malaria free. However, most of Bogia, Madang and Rai Coast which are covered in this report are coastal district which are low lying except for a few villages in Rai Coast which are at high altitude.

A survey and distribution of Long Lasting Insecticidal Nets (LLINs) to family level was carried out in Madang Province between 16 September and 28 November 2017 in the three districts of Bogia, Madang and Rai Coast. Bogia and Madang are mostly accessible by road whereas most of Rai Coast can only be reached by boat or airplane.

Table One shows the estimated population and actual population found in each district together with the number of LLINs distributed in each district. In total, 182,650 LLINs were distributed to a population of 378,060 people. This resulted in distribution of 48.3 nets for every 100 people in the province.

District	Census Population 2000	Population Of Targeted Areas In 2014	Population Surveyed 2017	House Holds Surveyed 2017	Nets Issued 2017	Growth Rate Against 2014 Survey	Growth Rate Against 2000 Survey	Nets Distributed Per 100 People
Bogia	57,104	94,383	104,423	19,033	51,060	3.43	3.61	48.9
Madang	86,693	145,237	165,788	28,473	80,123	4.51	3.89	48.3
Rai Coast	56,299	88,718	107,849	18,320	51,467	6.73	3.90	47.7
Totals	200,096	328,338	378,060	65,826	182,650	4.81	3.81	48.3

TABLE ONE – Population And Nets Distributed In 2017

A further 368 LLINs were donated to health centres as nets were surplus to requirement and in most cases could not be easily returned to a central location. These nets would be used by pregnant mothers and for hospital beds where needed.

The overall operational cost of the programme was 694,004.26 Kina (Approximately US\$221,631) resulting in a cost of about 3.80 Kina or US\$1.20 per net delivered which was about 5% over the anticipated overall budget. There were overspends in car hire, fuel and air charter costs with savings in boat hire and human resources as compared with the original budget.

The distribution went very well in Madang except for an incident where one of the RAM officer was beaten by drunkards in Bogia. This delayed operations for some time while this issue was resolved. Otherwise the distribution programme was carried out without any real difficulties apart from the usual poor infrastructure and bad weather.

Feedback from partners and communities suggest they were happy with the methodology used as the process appeared transparent to all concerned. However, as always, there were a few families who complained that they did not receive enough nets but for the most part it is believed that this was a result of families not fully understanding the allocation system used.

This distribution of LLINs was kindly funded through a donation of nets from the Against Malaria Foundation (AMF) with all delivery costs of distribution were covered by Global Fund (GF). Without these two donors, the delivery of nets into Madang would not have been possible.

The history of LLIN distribution in PNG and Madang Province is discussed in Appendix One and the malaria situation and stratification of malaria in Madang is discussed in Appendix Two and Appendix Three.



Fig.1 – Initial Meetings With Provincial Health Staff In Madang

Background

Rotarians Against Malaria (RAM) is a nationally based organisation which was formed in 1997 by the Port Moresby Rotary Club in recognition of the tremendous burden that malaria imposes on the people of PNG.

RAM has an organizational mandate to work in malaria control and the distribution of LLINs in Papua New Guinea and has been working for many years with the National Department of Health (NDOH) and other partners including multilateral and bilateral agencies such as UNICEF and WHO (World Health Organisation), NGOs and church groups. (See Appendix One for full history of LLIN Distribution)



Fig.2 Training in Bieng (Left) and Alexischafen (Right)

Since 2010, RAM has been coordinating the distribution of nets to all districts and provinces on a three-year recurrent cycle. This effectively means that RAM visits every village in PNG every three years. RAM is funded by the Global Fund and since 2017 also from Against Malaria Foundation which supplied PNG with all its nets. The Global Fund resources are used for LLIN distribution costs and other relevant administration costs.

Generally, LLINs have been distributed to household level throughout the country but when shortage of funds occurred, different strategies of distribution have been used.

PNG can be roughly divided into five epidemiological zones.

- a) Areas which lie above 2000m in altitude will no longer receive LLINs as malaria transmission is not considered possible at these altitudes.
- b) Low lying areas of the country up to 1200m which have stable malaria endemicity and often have poor access to health will continue to have household distributions.
- c) Areas from 1200 to 1600m which are generally considered to be of low transmission but may be epidemic at times due to poor immunity and changing weather conditions. LLIN distribution will continue in these settings.
- d) Highlands regions between 1600 to 2000m in altitude such as Mount Hagen which have low malaria endemicity and generally easy access to health services. These are low priority areas where funds are in short supply but RAM is trying to find funds to cover these areas
- e) In urban and peri-urban areas such as Port Moresby which are low lying areas with easy access to health, nets will not be distributed where funds are not sufficient and nets will be supplied through the private sector.

As a result of this stratification and when funds had been reduced such as the end of 2014, areas above 2000m no longer received nets and areas from 1600 to 2000m only received under five campaigns in 2015 and 2016. However, due to the LLIN donation of Against Malaria Foundation (AMF) in 2017, all areas are now receiving household distribution of nets again except those areas above 2000m, and some urban areas such as NCD, Goroka, Mount Hagen and Mendi.

Only a few scattered villages of Madang lie above 2000m, therefore in 2017, for practical reasons, all areas in all districts were included for LLIN household distribution at a rate of approximately one nets for every two people.

One of the conditions of the AMF donation is that RAM would strengthen the way in which surveys are carried out. These new innovative processes are described in the Methodology Section. These methodologies now being carried out since the beginning of 2017. The major change to the survey methodology suggested by AMF is that previously a village meeting was called after a survey was carried out where names of family members were read out to ensure that all households had been surveyed. Instead of this process, a summary of every village surveyed is posted for 24 hours in a public place so that villages can ensure that all their family members have been included in the survey. As a further verification, RAM and local health staff team members carry out random house surveys of 6% of households in every village to ensure that the survey process has been carried out correctly.



Fig.3 – Training of Volunteers in Igos (Left) and Saidor (Right)

For household distributions, all LLIN distributions regardless of where they are carried out must include a survey and a distribution phase though implementation methods may vary considerably depending on circumstance. RAM's approach has been to concentrate on quality and develop methodologies that ensure that all recipients in an area actually receive nets and that this can be reported accurately.

The other major change to the original PNG programme of 2004 to 2009 carried out by the NDOH is that nets are allocated to families on a needs basis rather than simply the number of people in the family. Data analysis of National Capital District (NCD) data has shown that this gives a ratio of nets needed to be about 47 for every 100 people. In the previous LLINs distribution of Round Three in 2006 to 2010, nets were allocated at a rate of one net to every 2.5 people. With the programme only receiving 80% of needs, and most provinces distributing for example two nets to families of three, in practically every province, nets ran out before the end of the distribution. The RAM programme makes all attempts to assure that this does not happen by collecting all population information first and then allocating the nets based on needs as well as availability of nets to ensure that all families receive nets throughout any given province. The only scenario where survey and net distribution may be simultaneous is in very remote locations where it is not practical to return a second time. This is particularly the case in remote villages which can only be reached by boat and it is costly and impractical to return to the villages for a second time.

In terms of coordination, RAM officers are allocated to specific LLGs or health centres where they coordinate the programme together with local health staff. In this capacity, RAM officers act as facilitators in terms of technical guidance to district health teams in each LLG as well as acting as financial officers and assuring quality control of activities taking place.

Schedule

This distribution took place in the eighth year in which RAM has been involved in the distribution of nets with Provincial Health Authorities in PNG. Survey and distributions were carried out as per the table below. Most areas of Bogia and Madang are reachable by road but most of Rai Coast can only be reached by boat or air. The program started off in Rai Coast and Madang. For Rai Coast a large boat was chartered to take staff and nets to Ganglau, Biliau, Saidor and Long Island. Airplanes were also chartered to reach some remote mountainous areas of Rai Coast. Operations in Bogia started as staff completed areas in Madang and Rai Coast.

	Surv	/ey	Distribution			
District	Start	Finish	Start	Finish		
Bogia	21.10.17	13.11.17	02.11.17	28.11.17		
Madang	20.09.17	30.10.17	03.10.17	07.11.17		
Rai Coast	16.09.17	20.10.17	21.09.17	28.10.17		

TABLE TWO General Timetable Of Activities In Madang

Methodology

Prior to planning and implementation, a master list of all villages of Madang was drawn up using data from the 2000 Census and the last RAM survey of 2014. Villages in the list were e organised by LLG and Ward. In this master list, the estimated population for 2017 for each village is recorded in two ways, first estimated population figures from the 2000 Census and the estimated annual growth rate for Madang and then by taking the population surveyed in 2014 and applying the annual growth rate to each village.

In all areas, Health Centres form the hub from which distribution takes place to the respective villages in each health centre's catchment area. Therefore, with the planning data at hand, the project manager of RAM works together with the Provincial Health Office to allocate every village to its nearest health centre (government or Church Based) and outlines how each village is reached from each health centre. From this it is possible to create a budget, estimate how many nets are needed to be sent to each health centre and work out any other logistic considerations such as use of airplanes or boats to deliver nets to some remote areas.

Once all logistical needs are calculated and nets delivered to the province or district, a RAM team will travel to the province. Once there in the province, RAM officers are allocated to work with each health centre which becomes the centre of operations for that area.

With the arrival of RAM officers, each health facility identifies health staff members or nonhealth volunteers to be involved with the programme. If local health staff are selected then they are referred as District Health Team (DHT) but if a non-health staff is selected then s/he is termed as a Team Leader. Both DHTs and Team Leaders are responsible for the survey and distribution of nets. Each DHT and Team Leader work only in the area in which the health facility is based.

Before any activities take place, RAM officers are expected to work with health staff and other team leaders to make detailed plans (micro-planning) of their activities for training, survey, verification and distribution of nets. This process involves- making maps of the area, deciding how many teams are needed, and then making detailed work plans for each of the team members. This process also involves verifying that no villages have been left out of the census list and that the whole area is covered.

Also prior to field activities in any given LLG or health centre, a social awareness campaign was carried out in all villages informing villagers of the upcoming survey and distribution. This was also used as an opportunity for RAM officers to become familiar with each area. During this process, key malaria messages were also discussed with villagers such as the need to use LLINs every night.

During the social awareness campaign, a one-day training meeting is normally held at each health facility for all DHT members in that area who jointly carry out the micro-planning exercise. These training and micro-planning sessions as well as all other activities associated with the programme are coordinated by RAM project officers together with health counterparts at provincial and district levels. RAM officers also have the responsibility to ensure the LLINs operation kept in line with the original budget.

Survey

The survey was carried out in the following way.

- 1) When arriving at a village and before starting the census process, a meeting was held with village elders explaining the process.
- 2) If village elders have an up to date list of all village occupants, the team would use this list to compile a census.
- 3) Where a village is small, e.g. less than 30 families, team members may carry out the census by themselves.
- 4) Where villages were large, village volunteers were identified with the assistance of the village chiefs, elders, health staff and councillors. One volunteer was chosen for each group of about 50 families with volunteers chosen by natural divisions in the village e.g. clans where one volunteer would make a list of only one clan. These volunteers were trained to carry out the survey by actually surveying houses with the team leaders supervising and assessing the recording. Once the team leader was confident that the

volunteers knew the survey methodology, they were left to continue with the household survey with survey teams returning within an agreed period to verify the work of the survey volunteers, collect survey books and also to pay the survey volunteer if the work has been carried out correctly. The training of volunteers may occur in groups or individually depending on access to the village and its proximity to other villages.

- 5) For each household surveyed, all family members who normally reside at the household for a minimum of nine months were recorded by Name, Age, Sex and Relationship to head of household. All names and other information was recorded in the survey book with one survey form being used for each household.
- 6) After surveying a household, a white copy of the census form was given to the head of household or most senior person present in the household.
- 7) Where a whole household was absent, information was taken from the neighbours and the white survey form left with them.
- 8) In all cases, after the census/list was finished, all the information about the households and number of household members is entered into a summary sheet. This list is then hung in a public place where all villages can verify that the right number of family members for each household has been recorded and that all families have been included in the survey. After the list has been in a public place for 24 hours, then the volunteer requests for the RAM officer and or DHT to visit the village.
- 9) RAM officers and DHTs must visit three households randomly from each survey book (6%) and verify that the survey has been carried out correctly. Only when this has been done, then the volunteer can be paid.
- 10) If a village was surveyed by more than one volunteer, then volunteers were asked to work together so that lists can be hung together and the village volunteers can be verified at the same time. This process also ensures that households do not appear on more than one list. After this process, both the volunteers and the village elders sign a form to verify that this was done.
- 11) All village volunteers received a standard payment of 20 kina a day. Experience has shown that volunteers can usually only survey about 30 families a day, so for the most part, they would receive up to two days allowance to complete a survey book.
- 12) All volunteers were also given a small training manual. Contained in this training manual are key health education messages about malaria which volunteers are expected to discuss with households. This perhaps is the only project in PNG that is able to reach down to potentially every household in the country.



Fig.4 Carrying out survey in Baitibag (Left) and Village List hanging up in Igos in public place (Right)

To aid with the survey, the master plan with names of all census units in all the wards in the district had been printed out and given to all the DHTs and team leaders. This document also provides the projected population per census unit as well as other information which might be useful to the area concerned.

After collecting survey data from each village, the information is immediately compared with the data on the master sheet. Where the surveyed population is very different from the projected population, the project staff make enquiries into the reasons for these discrepancies.

Following the survey, all data was entered into a computer where possible or entered into a master sheet of the area concerned. For each village, nets were allocated to each family on a needs basis and this is also entered into the computer or master sheet. This process ensured that all villages received nets and that there would be no shortfalls.

The needs basis in PNG is based on the assumption that children under the age of six sleep with their parents, after which boys and girls are grouped separately from their parents. Nets are also allocated based on the number of children in the house their ages, and whether there are other dependents living in the households such as grandparents. A full description of the allocation system can be obtained from RAM officers but suffice to say a family of four could receive between one to four nets depending on the sex and age of family members.

Nets are allocated to each LLG based on assumed populations of each LLG and it was important prior to the distribution to ensure that when allocations had been carried out to families and villages that there were enough nets available to cover each and every family.

Distribution

There was no official launch for the LLINs distribution. However, prior to distribution there was a social awareness phase where the project teams informed communities about the arrival of the distribution teams, especially those accessible by road.

The LLINs were then distributed to teams depending on the needs of each village. The LLINs were then distributed by village or wards depending on whether villages were close together. In this latter case, a central location was identified in the ward and distribution of nets was carried out. In terms of distribution sites, villages were organised in different ways to make the flow of nets easy and effective. However, the actual organisation depended on each team and the structure of the various groups receiving nets.

All net packaging was opened at distribution site with a district code printed on each net e.g. MD17 for Madang 2017. This code is added to identify nets to assist in future monitoring exercises as well as discouraging householders from selling the nets on the open market.

Some examples of the process used to control the crowd includes;

- Arranging the people according to the serial numbers in the survey books e.g. 72001 72050 and then calling the names and the serial numbers.
- Call the names of the owners of the households, collect the white copy and give the nets.
- Wait for everyone to come to the distribution site, collect all the white copies and sort the copies with the pink copies. Call the names on the white copies and give the nets.

Some of the following control methods were used.

- Everyone who presented with a white copy was given LLINs at the distribution site with LLINs only given to the owner of the house or a member of the house whose name is written on the back of the survey form.
- Those people who lost the white receipts were left to the end of each distribution, with nets only being issued if the name of the person collecting the nets was on the back of the pink copies.
- For those families who were absent at the time of distribution, their names were written in a form – MOSQUITO NETS HELD IN TRUST BY VILLAGE CHIEFS FORM and the nets

allocated to missing families were given to chiefs or any person entrusted by the community with the forms for these families to collect their LLINs later.

Householders are now being asked to make a thumb print as proof of delivery of nets to a
household. The Global Fund had formally asked that householders should sign for delivery
of nets. This was considered problematic as many householders are illiterate and even
where householders can write, this process takes a long time in what is often a very chaotic
and charged environment where speed is of the essence.

It should also be noted, that due to the very remote locations found in some LLGs of the province, surveys and distributions took place at more or less the same time in some places. This is particularly true for mountainous villages or small islands which might take several hours or days to reach. In these instances, estimations based on the 2000 Census data and local knowledge to pre-allocate nets to these areas. Teams were then dispatched to these areas with nets. On arrival in these remote places, surveys took place and were immediately followed by a distribution based on the survey results.

Other details

In the case of Madang Province, all LLINs were delivered to Lae by ship from Vietnam (via Singapore) in ten containers where they were custom cleared. These containers were temporarily stored in Lae before being transported by road to Madang where they were stored at the Madang Hospital. Of these ten containers, two were transported by side lifter truck to Daigul and Bogia Health Centres respectively for use in Bogia District.

Adventist Aviation from Goroka won the contract for air delivery. They collected nets from Madang airport and transported the nets and staff to three remote airfields in the Rai Coast mountains. Adventist Aviation also returned to pick up the staff after 12 days.

Results

The programme surveyed a total of 378,060 people in the three districts to which were distributed 182,650 LLINs. This resulted in distribution of 4834 nets for every 100 people in the province. Table Three shows the distribution by district while Table Four shows the distribution by LLG.

District	Census Population 2000	Population Of Targeted Areas In 2014	Population Surveyed 2017	House Holds Surveyed 2017	Nets Issued 2017	Growth Rate Against 2014 Survey	Growth Rate Against 2000 Survey	Nets Distributed Per 100 People
Bogia	57,104	94,383	104,423	19,033	51,060	3.43	3.61	48.9
Madang	86,693	145,237	165,788	28,473	80,123	4.51	3.89	48.3
Rai Coast	56,299	88,718	107,849	18,320	51,467	6.73	3.90	47.7
Totals	200,096	328,338	378,060	65,826	182,650	4.81	3.81	48.3

TABLE THREE Nets Distributed At District Level In Madang

Table Three shows an overall growth rate from 2000 of 3.81 but since 2014 it is 4.81 which is a very high growth rate particularly in Madang and Rai Coast suggesting population movement between districts and probably from outside the three districts concerned. This growth rate is the highest in the country and may also reflect population movement into Madang from the Highland Provinces.

Due to volcanic activity in labu Island which has displaced many people from the island to the mainland in Bogia it can be seen from Table Four that the population has drastically reduced in labu but greatly increased in the surrounding LLGs of Bogia District, particularly in Yawar Rural.

TABLE FOUR Nets Distributed At LLG Level In Madang

LLG	District	Population Of Targeted Areas In 2014	Population Surveyed 2017	House Holds Surveyed 2017	Nets Issued 2017	Growth Rate Against 2014 Survey	Nets Distributed Per 100 People
Almami Rural	Bogia	29,453	35,489	5,999	17,667	6.41	49.8
labu Rural	Bogia	11,873	7,350	1,658	3,571	-14.77	48.6
Yawar Rural	Bogia	53,057	61,584	11,376	29,822	5.09	48.4
Ambenob Rural	Madang	87,660	97,646	18,190	47,313	3.66	48.5
Madang Urban	Madang	30,984	39,365	5,473	19,190	8.31	48.7
Transgogol Rural	Madang	26,593	28,777	4,810	13,620	2.67	47.3
Astrolobe Bay	Rai Coast	23,903	29,373	4,739	13,984	7.11	47.6
Naho Rawa Rural	Rai Coast	15,236	22,009	3,593	10,497	13.04	47.7
Rai Coast Rural	Rai Coast	49,579	56,467	9,988	26,986	4.43	47.8
Totals		328,338	378,060	65,826	182,650	4.81	48.3

Referring to Table Five, it can be seen that a further 368 LLINs were donated to health centres as nets were surplus to requirement and in most cases could not be easily returned to a central location, particularly from health centres which could only be reached by aeroplane or boat. These nets would be used by pregnant mothers and for hospital beds where needed.

TABLE FIVE Nets Donated To Health Centres

District	LLG	HC	Donated
Bogia	Almami Rural	Daigul HC	113
Bogia	Almami Rural	Malala SHC	106
Bogia	Yawar Rural	Igos HC	30
Madang	Ambenob Rural	Alexishafen	72
Rai Coast	Astrolabe Bay Rural	Bawak HC	47
Final			368

TABLE SIX Cost Of Programme In Madang

Cost Category	Budget	Actual	Variances	% Variance
Human Resources	269,366.00	241,280.00	28,086.00	89.6
Fuel Cost	43,890.00	53,417.89	-9,527.89	-21.7
Car Hire Cost	239,400.00	309,507.91	-107,907.91	-29.3
Boat Hire Cost	62,700.00	33,210.00	29,490.00	53.0
Aircraft Hire Cost	16,000.00	20,483.00	-53,733.13	-28.0
Stationeries/Supplies	3,000.00	8,621.58	-5,621.58	-187.4
5% Contingency	27,351.70	27,483.88	-132.18	-0.5
Totals	661,707.70	694,004.26	-119,346.69	104.9

Referring to Table Six, it can be seen that the overall operational cost of the programme was 694,004.26 Kina (Approximately US\$221,631) resulting in a cost of about 3.80 Kina or US\$1.20 per net delivered which was about 5% over the anticipated overall budget. There were overspends in car hire, fuel and air charter costs with savings in boat hire and human resources as compared with the original budget.

The project also looked at radio or cell telephone coverage in the different parts of Madang. Referring to Table Seven, the data suggests that in Madang, there is reasonable coverage of cell networks but radio coverage is generally very low.

District	House Holds Surveyed	Villages	Digicel	Bmobile	Houses with Radios	Radio Network
Bogia	19,033	248	200	0	865	88
Madang	28,473	337	262	207	6,116	227
Rai Coast	18,320	293	270	13	1,786	176
Total	65,826	878	732	220	8,767	491

TABLE SEVEN Cell and Radio Coverage In Madang



Fig.5 – Distributions in Bieng

Conclusions

Overall it can be said that the project was a success both in terms of results and joint coordination of the project by RAM field staff members together with provincial and district health staff and Catholic and Lutheran Church Health Services who have a presence in the province. Through this collaboration, the data suggests that all villages and practically all families in those villages received nets except those mentioned above who were having a tribal fight at the time of distribution.

The major achievement of the programme was also demonstrating that the new verification process introduced by RAM was practical and was generally accepted by both health staff, communities and volunteers as the survey system is now more transparent. One result of this is that RAM officers generally received far less complaints at the time of distribution than they have done in the past.

As with other provinces in the country where RAM has operated in over the last seven years, the methodologies used this time appeared practical and were openly welcomed by both villagers and implementers, particularly the practice of hanging up the list of names in the middle of the village following a survey: this allowed communities to feel that they were part of a transparent process. This is not to say that perhaps some extra people managed to slip into the books, but in general, it was felt that the system was fair and included practically everyone

concerned. The use of the master lists also ensured that all villages were reached and accounted for. The only untoward incident of the programme was when a RAM officer was beaten at Bunapas Health Centre in the evening by local youths who were drunk.

The review of the data prior to the distribution was also important. This ensured that all villages and families received the correct numbers of nets. The 2000 Census Lists were very important to ensure that survey teams reached all villages: without the complete list of villages, it would be very difficult to make a detailed report.

The greatest complaint still received by communities was the number of nets they received. Even though the team explain the logic of how the allocation of nets is calculated, some families were expecting one net per person, others expected it to be based on a fixed allocation based on the number of people in the family, and yet others thought they would be given nets based on the number of nets they stated they already had. This highlights that a better system of explaining the allocation system needs to be developed. In general, unlike some previous districts covered by RAM, DHTs of Madang assisted in the allocation of the nets which meant they were in a better position to explain the distribution system on the ground. Nevertheless, despite all the difficulties involved, it would appear that the vast majority of community members accepted the outcome and there were no real problems encountered.



Fig.10 – Distributions in Alexischafen

Acknowledgements

Rotarians Against Malaria would particularly like to thank Mr Marcus Kachau (Provincial Health Advisor) and his team, particularly Bokum Wenani (Provincial Disease Control Officer) Arthur Walgun (Director of Health Services), Michael Rua (Provincial Logistics Officer and Adolf Kowingre (Provincial Malaria Supervisor) at provincial level for their excellent cooperation, good will and help which made it a pleasure to work in Madang for this operation. Without their assistance, this programme would not have been possible.

We would also like to thank all the health staff in various health centres who assisted in the programme.

On the following table is a list of people specifically mentioned by RAM officers but there are a large number of other health staff and team leaders too many to mention who assisted with their time and help throughout the survey and distribution period.

To the church partners, RAM would like to sincerely thank the Catholic and Lutheran Church Health Services for supporting RAM through its health services in their respective health centres. Similarly, we would like to thanks the staff of RAMU Nickel for their assistance in Rai Coast.

ACKNOWLEDGEMENT LIST – MADANG PROVINCE 2017

NAME	POSITION	INSTITUTE
Kekeng Dula	Nursing Officer	Alexishafen Health Centre
Charles Tanguri	Officer In Charge	Illeg Health Centre
Imei Golai	Community Health Worker	Bawak Health centre
Andrew Ongensa	Officer In Charge	Gumbrani Health centre
Mr. Raphael Baruga	Community Health Worker	Gumbrani Health centre
Constance Mugari	Sister in Charge	Malala Sub Health centre
Peter Sava	Disease Control Officer	Malala Sub Health centre
Steven Kumai	Laboratory Technician Officer	Daigul Health centre
Benjamin Matal	Officer In Charge	Biliau Health centre
Martin Uma	Nursing Officer	Ganglau Health centre
Simu Muni	Nursing Officer	Ganglua Health centre
Benjamin Wogoyv	Officer In Charge	Igos Health centre
Mr. Wesley Panti	Acting Officer In Charge	Raicoast Health centre
Mr. Connie Rai	Health Technician Staff	Raicoast Health centre
Rodney Rou	Community Heath worker	Raicoast Health centre
Mrs. Vero	Health Program Manager	Bogis Health centre
Mr. Andrew Sar	Officer In Charge	Bunapas Health centre
Mr. Ben Salu	Community Health Worker	Bunapas Health centre
Bernard Milton	District Health Manager	Madang District
Mrs. Veronica Kinan	Officer In Charge	Sisiak Health centre
Musa Mangap	Officer In Charge	Teptep Health centre
Gabriel Puap	Nursing Officer	Teptep Health centre
Mr. Nane Kei	Community Health Worker	Teptep Health centre
Mr. Felix Karpai	Officer In Charge	Gusap Health centre
Simon Gaep	Community Health Worker	Gusap Health centre
Peter Ezekiel	Recorder	Long Island Health centre
Moureen Nehari	Officer In Charge	Baitabag Health centre
Clara Jalkwe	Officer In Charge	Nagada Aid post
Bill Aivul	Cordinator EBC Health services	Siar Clinic
Ruth Wazami	District Health Manager	Bogia District
Albertha Nafu	Officer In Charge	Bogia Health centre
Ms. Jovitha	Health Extension Officer	Bogia Health centre
Sr.Francisca	Family Health Rep.	Bogia Health centre
Mr. Adam Dek	Comminuty Heatlh Worker	Bogia Health Worker

RAM would also like to thank all the community members who welcomed RAM officers and health staff into their villages and assisted in making the programme work. Such community members councillors, peace officers, teachers, head masters and village health workers.

RAM would also like to thank Larn Harvey of Adventist Aviation Services (AAS) for his assistance in safely flying three RAM officers to three locations in the mountains of Rai Coast.

Appendix One – History Of LLIN Distribution In PNG

The use of Insecticide Treated Nets (ITNs) started in PNG in 1985. The PNG Institute of Medical Research (IMR) conducted one of the first trials demonstrating the health impact of treating mosquito nets with insecticide. The study, done near Madang, showed a reduction of *P.falciparum* incidence and prevalence in children below five years of age sleeping under permethrin-treated nets. The protective effect of insecticide-treated nets (ITNs) was also confirmed in many other trials around the world. As a consequence of such findings, the national malaria control program in PNG started emphasizing the use of ITNs in 1989. However, no regular or large-scale distribution of ITNs was carried out at this time.

In the following years, coverage with mosquito nets and other control interventions remained patchy and low in many parts of PNG. It was during this period that Rotarians Against Malaria (RAM) was created from the Port Moresby Rotary Club in 1997. Using a donation of 150,000 treated nets given to them from the National Department of Health (originally from AusAid), RAM successfully ran a revolving fund of nets in which nets were sold at a price which allowed the proceeds to buy more nets. This they did successfully for many years distributing about 45,000 treated nets a year from 2000 to 2004.

Prior to 2004, most treated nets had to be re-treated every six months or a year which requires a lot of work and organisation. In early 2004 everything changed with the introduction of Long Lasting Insecticidal Nets (LLINs) which would last for 20 heavy duty washes and effectively no longer required to be treated repeated. This change in nets also coincided with the introduction of the Global Fund into PMG known as the Global Fund Round 3.

From 2005 to 2009 the malaria programme in PNG received and delivered about 2.3 million nets throughout the country at a rate of one net for every 2.5 people. The delivery of nets to village level was under the provincial health authorities and reached most parts of the country with Rotarians Against Malaria (RAM) being responsible in delivering the containers of nets to the provinces from Port Moresby and Lae where the nets arrived from overseas.

While the programme was very successful in some areas it was not so successful in others. Problems included slow release of funds from central to provincial level, some provinces not following technical guidelines given resulting in some areas not been covered, and technical and financial reporting leaving a lot to be desired in many of the provinces. When further funds became available in what is known as the Global Fund Round Eight, it was decided that Rotarians Against Malaria (RAM) would take over the coordination of the LLIN programme.

This change has resulted in RAM being responsible for the overall coordination of the LLIN distribution of LLINs in the country particularly in the areas of quantification, procurement, reporting and delivery to provincial and district level. However, the actual delivery of nets to village level is a collaboration between RAM, provincial health authorities and district health and health centre staff.

Fig.1 shows the distribution of nets to districts and provinces from 2006 to 2009 while Fig.2 shows the distribution of nets from 2010 to 2014 and Fig.3 shows the distribution from 2015 to 2017 which includes under five distributions in 2016 and 2017. Under Five distributions had been carried out in areas above 1600m and in Port Moresby and Lae City due to lack of funds. This situation changed when support from Against Malaria Foundation was received.

Up until June 2017, a total of 8,223, 853 had been distributed under the coordination of RAM. Therefore, with the 2.5 million nets distributed from 2006 to 2009, this means that about 10.5 million nets have been delivered to household level in PNG since 2006. This is more than one net per every person in PNG. RAM has also distributed about another 1.2 million nets to health centres for distribution to pregnant women and for prisons and boarding schools.

It should also be noted that alongside developments related to treated mosquito nets, the first cases of chloroquine-resistant malaria were reported in 1976 (20). This progressed rapidly to widespread resistance of *P.falciparum*, and to a slightly lesser extent *P.vivax*, to chloroquine, amodiaquine and sulphadoxine-pyrimethamine (SP). In studies conducted between 2003 and 2005, even combination regimens of these drugs faced up to 29% resistance of *P. falciparum*². This situation together with Global Fund Round 8 *also* saw the introduction of arthemeter lumfantrine branded as Malawan, IPT (Intermittent Preventative Treatment) for antenatal women.

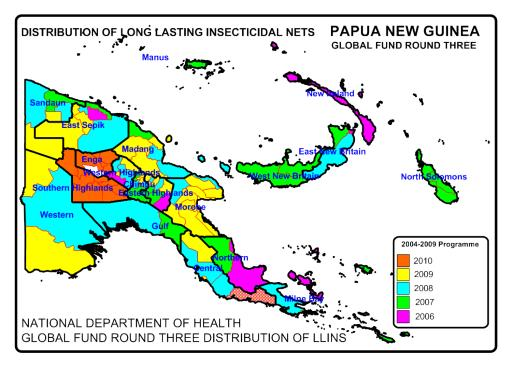


Fig. 1 Distribution Of Nets Under National Department Of Health From 2006 To 2010

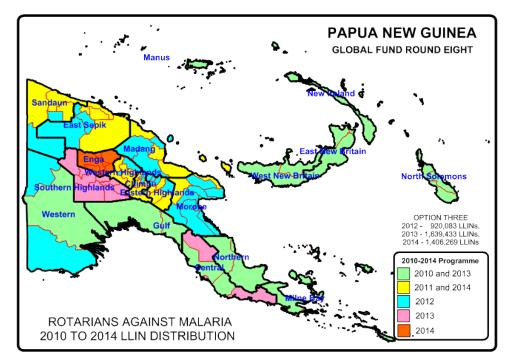


Fig.2 Distribution of LLIN Programme 2010 to 2014

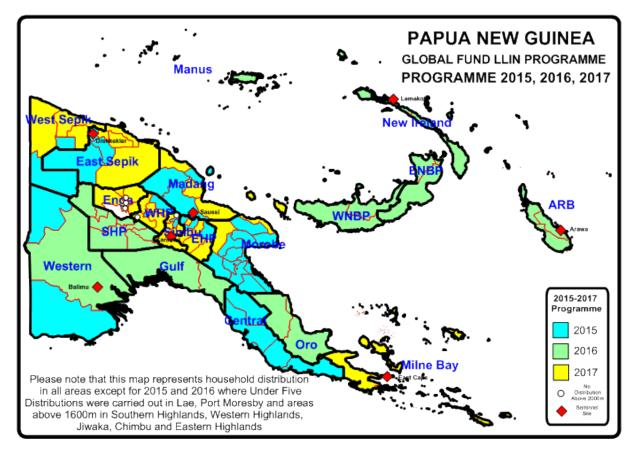


TABLE ON	E - LLINS Delivered	In PNG Under Coordi	nation of RAM Fro	<u>om 2010</u>
Period	Dates	Districts	Provinces	Nets Delivered
Phase One (2010-2011)	Nov 09 - Oct 11	50 Districts	18 Provinces	1,890,448
Year 3 (2012)	Nov 11 - Sep 12	27 Districts	10 Provinces	832,671
Year 4 (2013)	Oct 12 - Sep 13	28 Districts	12 Provinces	1,210,391
Year 5 (2014)	Oct 13 - Sep 14	23 Districts	11 Provinces	1,374,791
Year 5 (2014) No Cost Extension	Oct 14 - Dec 14	Okapa, Lufa, Madang, Angoram, Maprik, Yangoru Saussi, Wew ak, Aitape Lumi, Nuku and Vanimo Green	EHP, Madang, East Sepik and Sandaun	454,806
Year 6 (2015)		29 Districts	11 Provinces	932,822
Year 7 (2016)		27 Districts	13 Provinces	805,597
Year 8 (2017)	Jan - Mar 2017	Kokopo, Rabaul, Gazelle, Kimbe, Alotau, Samarai Nurua , Esa'ala, Kiriw ina Goodenough	East New Britain, West New Britain, Milne Bay	335,330
	Apr - Jun 2017	Kompiam, Wabag, Wapenamanda, Lagaip Porgera, Tambul Nebliya, Mul Bayer, Dei, Anglimp South Waghi and North Waghi	Enga, Western Highlands and Jiwaka	396,997
	Jul - Sep 2017	Chuave, Kerow agi, Karumui, Goroka, Okapa, Lufa, Henganofi and Obura Wonenara	Chimbu and Eastern Highlands	298,983
New Funding M	odel			2,769,729
Round Eight				5,763,107
Overall Total Ph	hase One and Phase	Two And NFM		8,532,836

TABLE ONE - LLINs Delivered In PNG Under Coordination Of RAM From 2010

Appendix Two – Malaria In Madang Compared With Other Provinces

• Fig.1 shows the decrease of malaria from 2007 to 2015 in all provinces, Fig. 2 shows the actual malaria incidence in Madang compared with other provinces and Fig.3 shows annual malaria trends from 2012 to 2016. In Madang, it can be seen from Fig.1 that malaria decreased from 2007 to 2015 by 65% which is a similar reduction to other northern coastal areas of PNG. This is also reflected in Fig.2 which shows that the incidence of malaria in Madang is 103 per 1000 people which is similar to its coastal neighbours. Fig. 3 shows that the trend of incidence of malaria in Madang since 2012 as compared with other provinces while Fig.4 shows the malaria incidence reported since 2000 against LLIN distributions which generally show decreases in malaria each time LLINs have been distributed but not always as noted in 2007. The problem with interpreting the impact of LLIN distribution is that the endemicity of malaria in Madang is quite diverse and the effects of net distribution may not be felt on a provincial level to the same extent, particularly when distribution is not carried out in the province all at one time.

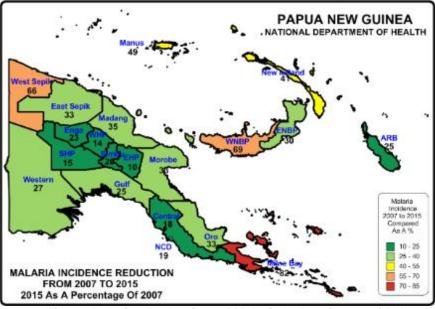


Fig.1 – Relative Reduction Of Malaria In Provinces Of PNG

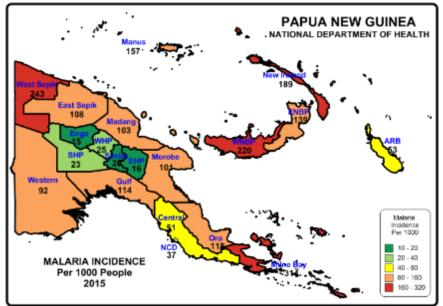


Fig.2 – Reported Malaria Incidence In 2015

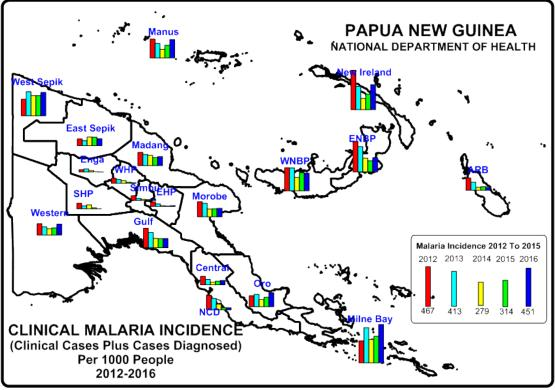
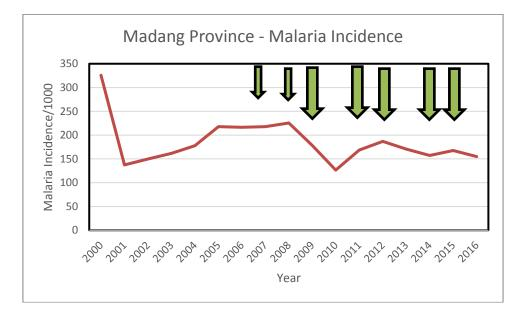


Fig. 3 - Reported Malaria Incidence In PNG From 2012 To 2016





(Green Arrows represent years of Household Distribution – Small Arrows show distributions in Bogia (2007) and Madang and Rai Coast (2008) - Large Arrows show distributions of three districts at time time e.g. Bogia, Madang and Rai Coast in 2011, 2014 and 2017 while Middle Ramu, Sumkar and Usino Bundi were done in 2012, 2015.

Appendix Three - Malaria By Altitude

From Fig. 1 and data bases of village populations, it can also be calculated that about 87% of the population of Madang live below 1200m altitude where malaria can be considered highly endemic and stable. A further 7.8% in the zone between 1200-1600m which is considered malaria epidemic in nature with a further 4.7% living in the zone 1600-2000 metres where it is generally considered only *P. vivax* lives. The remaining 0.5% live in areas above 2000m where malaria transmission is not considered to exist. From the map below, it can be seen that the majority of people in Bogia and Madang live below 400 metres while in Rai Coast there are quite a number of villages at high altitude.

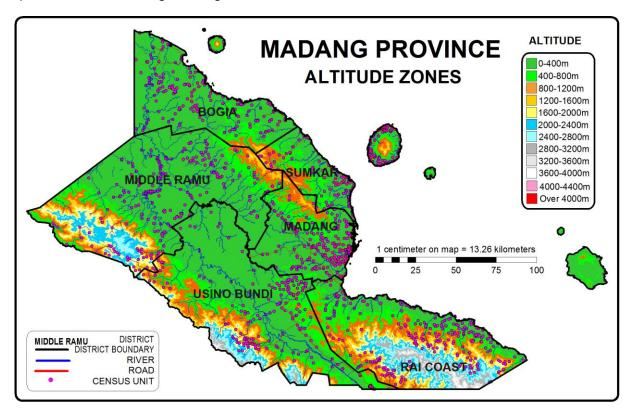


Fig.1 - Altitude Zones Of Western Highlands And Madang Province

Appendix Four – Other Photographs



Distribution In Baitabag (Left) and Trekking In Ganglau (Right)



Boat taking staff and nets to Rai Coast (Right) and Unloading Boat in Saidor (Right)



Happy Customers In Ganglau (Left) and Marking Nets In Igos (Right)

OTHER PICTURES



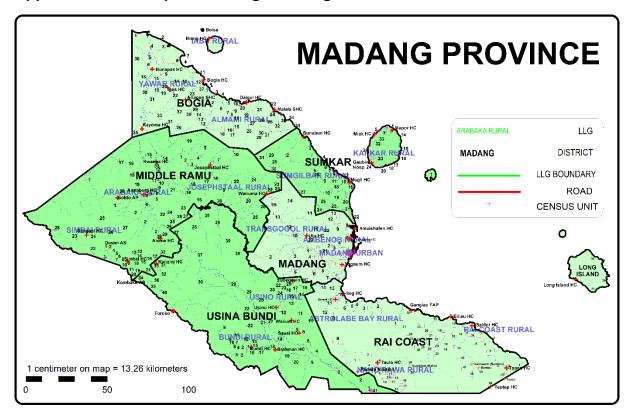
Dinghy delivering nets in Saidor (Left) and Happy Customer In Alexischafen (Right)



Unloading the boat at Saidor (Left) and Distribution In Sisiak (Right)



Distribution In Tapen



Appendix Four - Map Of Madang Showing Census Points Of 2000 Census

ANNEX ONE

MADANG PROVINCE BOGIA DISTRICT POPULATION 2017 LLIN DISTRIBUTION SUMMARY SHEET

LLG	WARD	VILLAGE	Estimated 2017 Data Based On 2014 Data	Health Centre	Population Surveyed	House Holds Surveyed	Nets Issued	Date Of Distribution	Digicel	Bmobile	Citifon	Houses With Radios	Radio Networks	Comment
BOG			105,862		104,423	19,033	51,060		200	0	0	865	88	
	AMI RUF AMBAN		33,035		35,489	5,999 236	17,667 596		98 1	0	0	40 1	13	
1	AIVIDAIN	1.Ambana	1,202	Bogia HC	1,253 1,253	236	596	07.11.17	1	0	0	1	Radio Madan	Road
2	DAGUI	1.7 (inbana	1,134	Dogia 110	1,256	240	606	07.11.17	5	0	Ő	8		Rodd
		1.Dongkanam	332	Bogia HC	324	60	150	07.11.17	1	0	0	7	Radio Madan	Road
		2.Dagui	136	Bogia HC	88	19	39	07.11.17	1	0	0	0	Radio Madan	Road
		3.Lilau	338	Bogia HC	359	62	172	07.11.17	1	0	0	0	Radio Madan	Road
		4.kongwan	221	Bogia HC	346	71	182	07.11.17	1	0	0	0	Radio Madan	Road/Trek
		5.Sawat	108	Bogia HC	139	28	63	07.11.17	1	0	0	1	Radio Madan	Road
3	GAWAT		850	D : 110	860	163	402		3	0	0	25		
		1.Bonaputa 2.Moap	361 253	Bogia HC Bogia HC	355 243	73 41	169 111	07.11.17 07.11.17	1	0	0	9	Radio Madan Radio Madan	Road Road
		3.Yambayamba	233	Bogia HC Bogia HC	243	41	122	07.11.17	1	0	0	2 14	Radio Madan	Road
4	WANGO		693	Dogia no	547	102	262	07.11.17	2	0	0	0		Rodd
-		1.Bimat	260	Bogia HC	254	46	121	07.11.17	1	0	0	0	Radio Madan	Road
		2.Wangor	433	Bogia HC	293	56	141	07.11.17	1	0	0	0	Radio Madan	Road
5	SUARU	j	1,046		1,001	179	464		2	0	0	6		
		1.Suaru	951	Bogia HC	938	164	431	07.11.17	1	0	0	6	Radio Madan	Road
		2.Surugaram	95	Bogia HC	63	15	33	07.11.17	1	0	0	0	Radio Madan	Road
6	PARIAK		768		959	158	481	40	3	0	0	0		
		1.Dumudum	365	Daigul HC	611	109	306	13.11.17	1	0	0	0		6 Hr Trek
		2.Gum 2.Doriekonom	190 214	Daigul HC	167 181	26 23	84 91	13.11.17	1	0	0	0		6 Hr Trek
7	TURUT	3.Pariakanam	214 280	Daigul HC	181 282	23 60	91 141	13.11.17	2	0	0	0		6 Hr Trek
1		1.Gurube	150	Daigul HC	144	60 34	141 72	13.11.17	2 1	0	0	0		6 Hr Trek
		2.Turutapa	130	Daigul HC	138	26	69	13.11.17	1	0	0	0		6 Hr Trek
8	URUMA		407	g	216	43	108		1	0	0	0		
		1.Urumarav	407	Daigul HC	216	43	108	14.11.17	1	0	0	0		I Day Trek
9	MILALIN	MUDA	734		817	116	410		3	0	0	0		
		1.Buanavav	209	Daigul HC	148	24	75	14.11.17	1	0	0	0		6 Hr Trek
		2.Milamuda	236	Daigul HC	269	35	135	14.11.17	1	0	0	0		6 Hr Trek
		3.Wanuru	289	Daigul HC	400	57	200	14.11.17	1	0	0	0		6 Hr Trek
10	AIDIBAL		1,187	D : 110	1,171	205	588	444447	6	0	0	0		
		1.Aidibal	563 330	Daigul HC	522 335	92 58	262 168	14.11.17 14.11.17	1	0	0	0		Road Road
		2.Dalua 3.Kabak Com.sch	0	Daigul HC Daigul HC	21	5	100	14.11.17	1	0	0	0		Road
		4.Kabak plantation	200	Daigul HC	120	21	60	14.11.17	1	0	0	0		Road
		5.Banara Cath.miss	0	Daigul HC	74	10	37	14.11.17	1	0	0	0		Road
		6.Rara	94	Daigul HC	99	19	50	14.11.17	1	0	0	0		Road
11	TURUP	VAV	658		628	88	315		2	0	0	0		
		1.Turupuav	377	Daigul HC	427	60	214	15.11.17	1	0	0	0		1 Day Trek
		2.Wagedav	282	Daigul HC	201	28	101	15.11.17	1	0	0	0		1 Day Trek
12	MURUS		703		728	150	378		1	0	0	0		
		1.Murusapa	703	Ariagon HC	728	150	378	07.11.17	1	0	0	0		Road/3 Hr Trek
13	WADAG		1,993	Aria 110	1,703	351	1,163	00 44 47	1	0	0	0		De e d/0 de Terde
1 4	SEREK	1.Wadaginam	1,993 1,335	Ariagon HC	1,703 1,354	351 281	1,163 670	03.11.17	1 2	0	0	0		Road/2 Hr Trek
14		1.Sereken 2	736	Ariagon HC	896	181	442	06.11.17	1	0	0	0		Road
		2.Sereken 1	599	Ariagon HC	458	100	228	06.11.17	1	0	0	0		Road
15	WAGIM		538		510	85	255		2	0	0	0		
_		1.Iwarame	250	Daigul HC	210	35	105	16.11.17	1	0	0	0		I Day Trek
		2.Wagimuda	288	Daigul HC	300	50	150	16.11.17	1	0	0	0		I Day Trek
16	YAWER	RA	184		199	34	100		1	0	0	0		
		1.Yawera	184	Daigul HC	199	34	100	16.11.17	1	0	0	0		I Day Trek
17	YAKIBA		787		816	143	409		3	0	0	0		
		1.Musiamunat	176	Daigul HC	187	30	94	16.11.17	1	0	0	0		I Day Trek
		2.Sanavat	243	Daigul HC	347	61 52	174	16.11.17	1	0	0	0		I Day Trek
10	MUGUN	3.Yakiba	368 476	Daigul HC	282 490	52 86	141 246	16.11.17	1 1	0	0	0		I Day Trek
10		1.Mugumat 2	476	Daigul HC	490 490	80 86	246	16.11.17	1	0	0	0		I Day Trek
19	YOROS		1,108	Daigui HO	1,300	215	651		2	0	0	0		i Day Hok
		1.Suvat	294	Daigul HC	355	57	178	16.11.17	1	0	0	0		Road
		2.Yoro cocoa Scheme	814	Daigul HC	945	158	473	16.11.17	1	0	0	0		Road
20	DUGUN		2,537		2,384	375	1,196		7	0	0	0		
		1.Dugumor	345	Daigul HC	359	53	180	15.11.17	1	0	0	0		Road/Coastal
		2.Sabero	248	Daigul HC	319	57	160	15.11.17	1	0	0	0		Road/Coastal
		3.Siriar	174	Daigul HC	140	25	70	15.11.17	1	0	0	0		Road/Coastal
		4.Tobenam	538	Daigul HC	557	88	280	15.11.17	1	0	0	0		Road/Coastal
					291	49	146	15.11.17	1	0	0	0		Road/Coastal
		5.Vidaro	348	Daigul HC										
		5.Vidaro 6.Dugumor Plntn 7.Hatzfeldhaven H/C	348 494 390	Daigul HC Daigul HC	418 300	60 43	210 150	15.11.17 15.11.17	1	0	0	0		Road/Coastal Road/Coastal

LLG	WARD	VILLAGE	Estimated 2017 Data Based On 2014 Data	Health Centre	Population Surveyed	House Holds Surveyed	Nets Issued	Date Of Distribution	Digicel	Bmobile	Citifon	Houses With Radios	Radio Networks	Comment
		1.Bombom	170	Daigul HC	109	19	55	16.11.17	1	0	0	0		Road/Coastal
		2.Kaukopmba	638	Daigul HC	583	95	293	15.11.17	1	0	0	0		Road/Coastal
		3.Taliak Comm.Sch	0	Daigul HC	67	10	34	15.11.17	1	0	0	0		Road/Coastal
		4.Asuramba(Kuluguma)	NEW	Daigul HC	420	58	211	15.11.17	1	0	0	0		Road/Coastal
		5.Asuramba (Dangale)	NEW	Daigul HC	807	100	404	15.11.17	1	0	0	0		Road/Coastal
		6. Asuramba (Kolang)	NEW	Daigul HC	572	61	286	15.11.17	1	0	0	0		Road/Coastal
		7. Busip	408	Daigul HC	456	73	228	15.11.17	1	0	0	0		Road/Coastal
		8. Kalelat	328	Daigul HC	245	35	123	15.11.17	1	0	0	0		Road/Coastal
22	SIMBIN		1,498	Daigui 110	1,398	258	671	13.11.17	4	0	0	0		Ttoad/Obdatai
22	SINDIN	1.Rarin	465	Malala SHC	500	89	240	10.11.17	- 4 1	0	0	0		Road/Coastal
		2.Simbine	403	Malala SHC	448	82	240	10.11.17	1	0	0	0		Road/Coastal
									1	0	0	0		
		3.Tamakot	328	Malala SHC	283	57	136	10.11.17			-			Road/Coastal
		4.Suraten	251	Malala SHC	167	30	80	11.11.17	1	0	0	0		Road/Coastal
23	MALAL	A WAKOR	1,105		1,621	270	777		7	0	0	0		
		1.Wakorma	277	Malala SHC	309	52	148	11.11.17	1	0	0	0		Road/Coastal
		2.Malala	299	Malala SHC	324	69	155	10.11.17	1	0	0	0		Road/Coastal
		3.Malala Top-up Sch	394	Malala SHC	108	14	52	11.11.17	1	0	0	0		Road/Coastal
L		4.Malala High Sch	135	Malala SHC	291	47	140	11.11.17	1	0	0	0		Road/Coastal
		5.Bobom	NEW	Malala SHC	51	8	24	11.11.17	1	0	0	0		Road/Coastal
		6.Susure	NEW	Malala SHC	331	44	159	09.11.17	1	0	0	0		Road/Coastal
		7.Moraten	NEW	Malala SHC	207	36	99	09.11.17	1	0	0	0		Road/Coastal
24	AMITE		1,478		1,408	218	674		3	0	0	0		
24	n ann i Cl	1.Amiten	430	Malala SHC	407	57	194	09.11.17	1	0	0	0		Road
<u> </u>	<u> </u>	2.Moro	430		407 471	72	226	09.11.17	1	0	0	0		
	<u> </u>			Malala SHC							-			Road
<u> </u>	A 1 /	3.Rurunat	560	Malala SHC	530	89	254	09.11.17	1	0	0	0		Road
25	AKETA		998		899	171	431		2	0	0	0		
		1.Aketa	619	Malala SHC	589	108	282	09.11.17	1	0	0	0		4 Hr Trek
		2.Yaipamer	379	Malala SHC	310	63	149	09.11.17	1	0	0	0		4 Hr Trek
26	ALESW	/AW	780		761	140	365		4	0	0	0		
		1.Ababigap	209	Malala SHC	154	30	74	09.11.17	1	0	0	0		4 Hr Trek
		2.Alesuap	157	Malala SHC	165	41	79	09.11.17	1	0	0	0		4 Hr Trek
		3.Waba	319	Malala SHC	406	60	195	09.11.17	1	0	0	0		4 Hr Trek
		4.Waba Comm. Sch	95	Malala SHC	36	9	17	09.11.17	1	0	0	0		4 Hr Trek
27	MANUC		832		889	135	420		3	0	0	0		
		1.Erebadav	203	Malala SHC	197	32	95	09.11.17	1	0	0	0		1 Day Trek
		2.Manugar	168	Malala SHC	185	36	86	09.11.17	1	0	0	0		1 Day Trek
		3.Uwunpe	461	Malala SHC	507	67	239	09.11.17	1	0	0	0		1 Day Trek
20	GUGUE		299	Malala 0110	361	50	173	00.11.17	1	0	0	0		1 Day Hek
28	GUGUE			Malala 0110		50		09.11.17	-		-			1 Days Track
	EDEM	1.Gugubar	299	Malala SHC	361		173	09.11.17	1	0	0	0		1 Day Trek
29	EREWA	1	402		497	75	238	00.44.47	2	0	0	0		
		1.Erevanam	206	Malala SHC	305	49	146	08.11.17	1	0	0	0		1 Day Trek
		2.Mawak	195	Malala SHC	192	26	92	08.11.17	1	0	0	0		1 Day Trek
30	ULATA		579		607	98	291		2	0	0	0		
		1.Ulatupun	262	Malala SHC	238	46	114	08.11.17	1	0	0	0		1 Day Trek
		2.Musiporo	316	Malala SHC	369	52	177	08.11.17	1	0	0	0		1 Day Trek
31	TARIKA	APA	679		846	136	406		2	0	0	0		
		1.Papur	248	Malala SHC	275	50	132	08.11.17	1	0	0	0		Road
		2.Tarikapa	431	Malala SHC	571	86	274	08.11.17	1	0	0	0		Road
32	MUAKA	A	928		948	154	455		2	0	0	0		
		1.Muaka	197	Malala SHC	272	47	131	08.11.17	1	0	0	0		2 Hr Trek From Tarikapa
		2.Saramun	730	Malala SHC	676	107	324	08.11.17	1	0	0	0		2 Hr Trek From Tarikapa
33	KORAK		588	'	741	115	355	1	1	0	0	0		
		1.Korak	588	Malala SHC	741	115	355	09.11.17	1	0	0	0		Road
34	ULING		1,183		1,334	189	643		3	0	0	0		
		1.Mewok	685	Malala SHC	526	59	252	09.11.17	1	0	0	0		Road/Coastal
-	<u> </u>	2.Sikor	382	Malala SHC	320	73	182	09.11.17	1	0	0	0		Road/Coastal
		2.Sikor 3.Ulingan	382		429	57	209	09.11.17	1	0	0	0		Road/Coastal Road/Coastal
- 25	TOTO	o.omyan						03.11.17				-	-	NUdu/CUasiai
35	тото	4.7.4.	518		479	75	230	00.11.17	1	0	0	0		D- 1/0
		1.Toto	518	Malala SHC	479	75	230	09.11.17	1	0	0	0		Road/Coastal
36	MEDEE		404		400	67	191		1	0	0	0		
	<u> </u>	1.Medebur	404	Malala SHC	400	67	191	09.11.17	1	0	0	0		Road/Coastal
37	MEREN		598		567	87	272		2	0	0	0		
	ļ	1.Mereman	260	Malala SHC	251	37	120	10.11.17	1	0	0	0		Road/Coastal
	ļ	2.Sapra	338	Malala SHC	316	50	152	10.11.17	1	0	0	0		Road/Coastal
			0											
IABU	J RURAL		13,317		7,350	1,658	3,571		13	0	0	98	6	
1	BALIAU	J WARD	1,793		1,598	294	781		1	0	0	0		
		1.Baliau	1,793	Bieng HC	1,598	294	781	03.11.17	1	0				Boat/Island
2	DANGA	ALE	725	-	109	23	44		1	0	0	0		
		1.Dangale	725	Bieng HC	109	23	44	03.11.17	1	0				Boat/Island
3	KOLAN		655		92	20	33		1	0	0	0		Soutyisiana
- 3		1.kolang 1	000		92	20	33	03.11.17	1	0	v	v		Boat/Island
	<u> </u>		655	- J -	52	20		03.11.17		0				
	DOI/US	2.Kolang 2		Bieng HC		-	-				•	•		Abandoned
4	BOKUR		615	D :	0	0	0		0	0	0	0		
		1.Bokure 1	369	Bieng HC										Move to Care-Centre
	L	2.Bokure 2	246	Bieng HC										Move to Care-Centre
5	ABARIA		703		158	48	86		1	0	0	0		
	1	1.Abaria	703	Bieng HC	158	48	86	03.11.17	1	0				Boat/Island
	WARIS		414	Ũ		46			1	0				

LLG	WARD	VILLAGE	Estimated 2017 Data Based On	Health Centre	Population Surveyed	House Holds	Nets Issued	Date Of Distribution	Digicel	Bmobile	Citifon	Houses With Radios	Radio Networks	Comment
			2014 Data			Surveyed						Radios		
		1.Warisi	414	Bieng HC	206	46	88	03.11.17	1	0				Boat/Island
7	DUGUL		1,725		978	232	475		3	0	0	90		
		1.Dugulaba 1	1,123	Bieng HC	382	92	178	05.11.17	1	0				Boat/Island
		2.Dugulaba 2 3.Dugulaba Care centre	602	Bieng HC Bogia HC3	208 388	50 90	105 192	08.11.17 06.11.17	1	0	0	90	Radio Madan	Boat/Island Boat/Island
8	BUDUA	Ų	002		0	0	0	00.11.17	0	0	0	0	taalo maaan	Bourbland
		1.Budua	0	Bieng HC										Same as Budua in Yawar
9	MADAL		616		363	93	186		1	0	0	0		
10	WAIA	1.Madauri	616 721	Bogia HC3	363 498	93 153	186 263	06.11.17	1 1	0 0	0	0	Radio Madan	Boat/Island
10	WAIA	1.Waia	721	Bogia HC3	498	153	263	06.11.17	1	0	0	0	Radio Madan	Boat/Island
11	ZOGAF		1,191		879	183	422		1	0	0	7		
		1.Zogari	1,191	Bogia HC3	879	183	422	06.11.17	1	0	0	7	Radio Madan	Boat/Island
12	IASSA	4 1	840	Dania 1100	734	150	335	00.44.47	1	0	0	0	De alla Maralan	D = = t/l = l = = = t
13	KULUG	1.lassa	840 1,207	Bogia HC3	734 566	150 124	335 286	06.11.17	1 0	0	0	0	Radio Madan	Boat/Island
10	ROLOC	1.kuluguma	1,207	Bieng HC	566	124	286	03.11.17	v			<u> </u>		Boat/Island
14	BODA		1,440		704	192	354		1	0	0	1		
		1.Boda	1,090	Bogia HC3	704	192	354	06.11.17	1	0	0	1	Radio Madan	Boat/Island
45	POICA	2.Bieng Cath.Miss	350	Bieng HC	405	400	24.0			0	0	0		Included under Boda
15	BOISA	1.Boisa	672 672	Bieng HC	465 465	100 100	218 218	06.11.17	0	0	0	0		Boat/Island
			0/2	U U	100	100	210							
	AR RUF		59,510		61,584	11,376	29,822		89	0	0	727	69	0
1	MARAN		755		1,066	163	504		0	0	0	0		
		1.Marangis	444 311	Bunapas HC	570 496	73 90	271 233	26.11.17 26.11.17						Boat/Coastal
2	KAYAN	2.Daab-Mangarong	311 1,900	Bunapas HC	496 1,733	90 279	233 839	26.11.17	4	0	0	1		Boat/Coastal
		2 1.Botbot	422	Bogia HC2	391	66	180	06.11.17	1	0	0	0	Radio Madan	Road
	4	2.Kaian	1,034	Bogia HC2	909	128	451	06.11.17	1	0	0	1	Radio Madan	Road
		3.Kaian Comm.Sch	37	Bogia HC2	26	6	12	06.11.17	1	0	0	0	Radio Madan	Road
	2 BOROI		407	Bogia HC2	407	79	196 943	06.11.17	1 6	0	0	0	Radio Madan	Road
3		1.Bak	2,031 156	Bogia HC2	1,843 178	412 42	943 88	06.11.17	6 1	0	0	11 0	Radio Madan	Road
		2.Damur	237	Bogia HC2	221	40	104	06.11.17	1	0	0	2	Radio Madan	Road
	1	3.Gabun	391	Bogia HC2	388	92	219	06.11.17	1	0	0	3	Radio Madan	Road
	2	4.Garik	381	Bogia HC2	359	69	166	06.11.17	1	0	0	6	Radio Madan	Road
	1	5.Gamei 6. Gabun 2	0 148		132	26	65	06.11.17	1	0	0	0	Radio Madan	Same as Gamai in Ward 2 Road
		7. Kopenarang	140	Bogia HC2 Bogia HC2	152	38	80	06.11.17	1	0	0	0	Radio Madan	Road
		8. Ndaenbin	544	Bogia HC2	408	105	221	06.11.17	0	0	0	0	Radio Madan	Road
4	BULIVA	A	1,322		1,139	264	567		0	0	0	0		
		1.Buliva	1,004		517	125	259	02.11.17	0	0	0	0		Road
5	DAIDE	2.Kabuk	319 745	Bunapas HC	622 716	139 137	308 483	25.11.17	0	0	0	0		Road
	DINDEI	1.Daiden	122		280	50	294	26.11.17	0	0	0	0		Road
		2.Nemnem	623	Bunapas HC	436	87	189	24.11.17	0	0	0	0		Road
6	DONG		2,220		2,125	444	1,045		0		-			Roud
		1.Dongan	827	Bunapas HC	758					0	0	0		
		2.Goibang 2	577	Dunanaa LIC		143	383	23.11.17	0	0	0	0		Road/Boat
		3.Goibang 1	577 269	Bunapas HC Bunapas HC	577	143	383 278	02.11.17	0 0	0 0	0	0 0		Road/Boat Road
		3.Goibang 1 4.Bunapak	577 269 547	Bunapas HC Bunapas HC Bunapas HC			383		0	0	0	0		Road/Boat
		4.Bunapak 5.Bosmun Com.sch	269 547 0	Bunapas HC	577 286 504	143 58 100	383 278 132 252	02.11.17 23.11.17	0 0 0	0 0 0	0 0 0 0	0 0 0 0		Road/Boat Road Road
7	AWAR	4.Bunapak 5.Bosmun Com.sch	269 547 0 849	Bunapas HC Bunapas HC Bunapas HC	577 286 504 812	143 58 100 151	383 278 132 252 396	02.11.17 23.11.17 23.11.17	0 0 0 0 3	0 0 0 0 0	0 0 0 0	0 0 0 0 5		Road/Boat Road Road Road/Boat Included under Bunapak
7	AWAR	4.Bunapak 5.Bosmun Com.sch 1.Awar	269 547 0 849 490	Bunapas HC Bunapas HC Bunapas HC Bogia HC2	577 286 504 812 406	143 58 100 151 80	383 278 132 252 396 198	02.11.17 23.11.17 23.11.17 06.11.17	0 0 0 0 3 1	0 0 0 0 0 0	0 0 0 0 0	0 0 0 0 5 0	Radio Madan	Road/Boat Road Road Road/Boat Included under Bunapak Road
7	AWAR	4.Bunapak 5.Bosmun Com.sch	269 547 0 849	Bunapas HC Bunapas HC Bunapas HC Bogia HC2	577 286 504 812	143 58 100 151	383 278 132 252 396	02.11.17 23.11.17 23.11.17	0 0 0 0 3	0 0 0 0 0	0 0 0 0	0 0 0 0 5	Radio Madan Radio Madan Radio Madan	Road/Boat Road Road Road/Boat Included under Bunapak
	AWAR	4.Bunapak 5.Bosmun Com.sch 1.Awar 2.Awar Comm. Sch 3.Awar Plantation	269 547 0 849 490 35	Bunapas HC Bunapas HC Bunapas HC Bogia HC2 Bogia HC2 Bogia HC2	577 286 504 812 406 138	143 58 100 151 80 21	383 278 132 252 396 198 68	02.11.17 23.11.17 23.11.17 06.11.17 06.11.17	0 0 0 3 1 1	0 0 0 0 0 0 0	0 0 0 0 0 0 0	0 0 0 5 0 5	Radio Madan	Road/Boat Road Road Road/Boat Included under Bunapak Road Road
		4.Bunapak 5.Bosmun Com.sch 1.Awar 2.Awar Comm. Sch 3.Awar Plantation 1.Nubia	269 547 0 849 490 35 324 1,042 298	Bunapas HC Bunapas HC Bunapas HC Bogia HC2 Bogia HC2 Bogia HC2 Bogia HC2	577 286 504 812 406 138 268 1,009 351	143 58 100 151 80 21 50 122 50	383 278 132 252 396 198 68 130 450 176	02.11.17 23.11.17 23.11.17 06.11.17 06.11.17 06.11.17 06.11.17	0 0 0 3 1 1 1 4 1	0 0 0 0 0 0 0 0 0 0 0 0	0 0 0 0 0 0 0 0 0 0 0 0	0 0 0 5 0 5 0 0 0 0	Radio Madan Radio Madan Radio Madan	Road/Boat Road Road Road/Boat Included under Bunapak Road Road Road Road Road
		4.Bunapak 5.Bosmun Com.sch 1.Awar 2.Awar Comm. Sch 3.Awar Plantation 1.Nubia 2.Sisimangun	269 547 0 849 490 35 324 1,042 298 211	Bunapas HC Bunapas HC Bunapas HC Bogia HC2 Bogia HC2 Bogia HC2 Bogia HC2 Bogia HC2	577 286 504 812 406 138 268 1,009 351 194	143 58 100 151 80 21 50 122 50 30	383 278 132 252 396 198 68 130 450 176 88	02.11.17 23.11.17 23.11.17 06.11.17 06.11.17 06.11.17 06.11.17 06.11.17	0 0 0 3 1 1 1 4 1 1	0 0 0 0 0 0 0 0 0 0 0 0 0 0	0 0 0 0 0 0 0 0 0 0 0 0 0	0 0 0 5 0 0 0 0 0 0 0	Radio Madan Radio Madan Radio Madan Radio Madan	Road/Boat Road Road Road/Boat Included under Bunapak Road Road Road Road Road Road Road
		4.Bunapak 5.Bosmun Com.sch 1.Awar 2.Awar Comm. Sch 3.Awar Plantation 1.Nubia 2.Sisimangun 3.Nubia Plantation	269 547 0 849 490 355 324 1,042 298 211 353	Bunapas HC Bunapas HC Bunapas HC Bogia HC2 Bogia HC2 Bogia HC2 Bogia HC2 Bogia HC2 Bogia HC2	577 286 504 812 406 138 268 1,009 351 194 382	143 58 100 151 80 21 50 122 50 30 29	383 278 132 252 396 198 68 130 450 176 88 150	02.11.17 23.11.17 23.11.17 06.11.17 06.11.17 06.11.17 06.11.17 06.11.17 06.11.17	0 0 0 3 1 1 1 1 4 1 1 1 1	0 0 0 0 0 0 0 0 0 0 0 0 0 0 0	0 0 0 0 0 0 0 0 0 0 0 0 0 0 0	0 0 0 5 0 5 0 0 0 0 0 0 0 0	Radio Madan Radio Madan Radio Madan Radio Madan Radio Madan	Road/Boat Road Road Road/Boat Included under Bunapak Road Road Road Road Road Road Road Road
8		4.Bunapak 5.Bosmun Com.sch 1.Awar 2.Awar Comm. Sch 3.Awar Plantation 1.Nubia 2.Sisimangun 3.Nubia Plantation 4.Bareng Plantation	269 547 0 849 490 35 324 1,042 298 211	Bunapas HC Bunapas HC Bunapas HC Bogia HC2 Bogia HC2 Bogia HC2 Bogia HC2 Bogia HC2 Bogia HC2	577 286 504 812 406 138 268 1,009 351 194	143 58 100 151 80 21 50 122 50 30	383 278 132 252 396 198 68 130 450 176 88	02.11.17 23.11.17 23.11.17 06.11.17 06.11.17 06.11.17 06.11.17 06.11.17	0 0 0 3 1 1 1 4 1 1	0 0 0 0 0 0 0 0 0 0 0 0 0 0	0 0 0 0 0 0 0 0 0 0 0 0 0	0 0 0 5 0 0 0 0 0 0 0	Radio Madan Radio Madan Radio Madan Radio Madan	Road/Boat Road Road Road/Boat Included under Bunapak Road Road Road Road Road Road Road
8	NUBIA	4.Bunapak 5.Bosmun Com.sch 1.Awar 2.Awar Comm. Sch 3.Awar Plantation 1.Nubia 2.Sisimangun 3.Nubia Plantation 4.Bareng Plantation	269 547 0 849 490 35 324 1,042 298 211 353 179 1,626 515	Bunapas HC Bunapas HC Bunapas HC Bogia HC2 Bogia HC2 Bogia HC2 Bogia HC2 Bogia HC2 Bogia HC2 Bogia HC2 Bogia HC2	577 286 504 812 406 138 268 1,009 351 194 382 82 82 1,842 612	143 58 100 151 80 21 50 122 50 30 29 13 363 115	383 278 132 252 396 198 68 130 450 176 88 150 36 889 287	02.11.17 23.11.17 23.11.17 06.11.17 06.11.17 06.11.17 06.11.17 06.11.17 06.11.17	0 0 0 3 1 1 1 1 4 1 1 1 1 1	0 0 0 0 0 0 0 0 0 0 0 0 0 0 0 0	0 0 0 0 0 0 0 0 0 0 0 0 0 0 0	0 0 0 5 0 5 0 0 0 0 0 0 0 0 0	Radio Madan Radio Madan Radio Madan Radio Madan Radio Madan	Road/Boat Road Road Road/Boat Included under Bunapak Road Road Road Road Road Road Road Road
8	NUBIA	4.Bunapak 5.Bosmun Com.sch 1.Awar 2.Awar Comm. Sch 3.Awar Plantation 1.Nubia 2.Sisimangun 3.Nubia Plantation 4.Bareng Plantation 1.Birap 2.Seven 1	269 547 0 849 490 35 324 1,042 298 211 353 179 1,626 515 520	Bunapas HC Bunapas HC Bunapas HC Bogia HC2 Bogia HC2 Bogia HC2 Bogia HC2 Bogia HC2 Bogia HC2 Bogia HC2 Bogia HC2 Bogia HC2 Bogia HC2 Bunapas HC	577 286 504 812 406 138 268 1,009 351 194 382 82 1,842 612 638	143 58 100 151 80 21 50 122 50 30 29 13 363 115 119	383 278 132 252 396 198 68 130 450 176 88 150 36 88 150 36 869 287 296	02.11.17 23.11.17 23.11.17 23.11.17 06.11.17 06.11.17 06.11.17 06.11.17 06.11.17 06.11.17 06.11.17 24.11.17 24.11.17	0 0 0 3 1 1 1 4 1 1 1 1 1 0 0 0	0 0 0 0 0 0 0 0 0 0 0 0 0 0 0 0 0 0 0	0 0 0 0 0 0 0 0 0 0 0 0 0 0 0 0 0 0 0	0 0 0 5 0 5 0 0 0 0 0 0 0 0 0 0 0 0 0 0	Radio Madan Radio Madan Radio Madan Radio Madan Radio Madan	Road/Boat Road Road Road/Boat Included under Bunapak Road Road Road Road Road Road Road Road
8	NUBIA	4.Bunapak 5.Bosmun Com.sch 1.Awar 2.Awar Comm. Sch 3.Awar Plantation 1.Nubia 2.Sisimangun 3.Nubia Plantation 4.Bareng Plantation 1.Birap 2.Seven 1 3.Seven 2	269 547 0 849 490 35 324 1,042 298 211 353 179 1,626 515 520 591	Bunapas HC Bunapas HC Bunapas HC Bogia HC2 Bogia HC2	577 286 504 812 406 138 268 1,009 351 194 382 82 1,842 612 638 592	143 58 100 151 80 21 50 122 50 30 29 13 363 115 119 129	383 278 132 252 396 198 68 130 450 176 88 150 36 88 150 36 869 287 296 286	02.11.17 23.11.17 23.11.17 23.11.17 06.11.17 06.11.17 06.11.17 06.11.17 06.11.17 06.11.17 06.11.17	0 0 0 3 1 1 1 1 4 1 1 1 1 1 0 0 0 0	0 0 0 0 0 0 0 0 0 0 0 0 0 0 0 0 0 0 0	0 0 0 0 0 0 0 0 0 0 0 0 0 0 0 0 0 0 0	0 0 0 5 0 0 0 0 0 0 0 0 0 0 0 0 0 0 0 0	Radio Madan Radio Madan Radio Madan Radio Madan Radio Madan	Road/Boat Road Road Road/Boat Included under Bunapak Road Road Road Road Road Road Road Road
8	NUBIA	4.Bunapak 5.Bosmun Com.sch 1.Awar 2.Awar Comm. Sch 3.Awar Plantation 1.Nubia 2.Sisimangun 3.Nubia Plantation 4.Bareng Plantation 1.Birap 2.Seven 1 3.Seven 2	269 547 0 849 490 35 324 1,042 298 211 353 179 1,626 515 520	Bunapas HC Bunapas HC Bunapas HC Bogia HC2 Bogia HC2 Bogia HC2 Bogia HC2 Bogia HC2 Bogia HC2 Bogia HC2 Bogia HC2 Bogia HC2 Bogia HC2 Bunapas HC	577 286 504 812 406 138 268 1,009 351 194 382 82 1,842 612 638	143 58 100 151 80 21 50 122 50 30 29 13 363 115 119	383 278 132 252 396 198 68 130 450 176 88 150 36 88 150 36 869 287 296	02.11.17 23.11.17 23.11.17 23.11.17 06.11.17 06.11.17 06.11.17 06.11.17 06.11.17 06.11.17 06.11.17 24.11.17 24.11.17	0 0 0 3 1 1 1 4 1 1 1 1 1 0 0 0	0 0 0 0 0 0 0 0 0 0 0 0 0 0 0 0 0 0 0	0 0 0 0 0 0 0 0 0 0 0 0 0 0 0 0 0 0 0	0 0 0 5 0 5 0 0 0 0 0 0 0 0 0 0 0 0 0 0	Radio Madan Radio Madan Radio Madan Radio Madan Radio Madan	Road/Boat Road Road Road/Boat Included under Bunapak Road Road Road Road Road Road Road Road
8	NUBIA	4.Bunapak 5.Bosmun Com.sch 1.Awar 2.Awar Comm. Sch 3.Awar Plantation 1.Nubia 2.Sisimangun 3.Nubia Plantation 4.Bareng Plantation 1.Birap 2.Seven 1 3.Seven 2 SAK	269 547 0 849 490 35 324 1,042 298 211 353 179 1,626 515 520 591 2,382	Bunapas HC Bunapas HC Bunapas HC Bogia HC2 Bogia HC2 Bunapas HC Bunapas HC	577 286 504 812 406 138 268 1,009 351 194 382 82 1,842 612 638 592 2,371	143 58 100 151 80 21 50 122 50 30 29 13 363 115 119 129 494	383 278 132 252 396 198 68 130 450 176 88 150 36 869 287 296 286 1,138	02.11.17 23.11.17 23.11.17 23.11.17 06.11.17 06.11.17 06.11.17 06.11.17 06.11.17 06.11.17 06.11.17 24.11.17 26.11.17	0 0 0 3 1 1 1 1 1 1 1 1 1 0 0 0 0 5	0 0 0 0 0 0 0 0 0 0 0 0 0 0 0 0 0 0 0	0 0 0 0 0 0 0 0 0 0 0 0 0 0 0 0 0 0 0	0 0 5 5 0 0 0 0 0 0 0 0 0 0 0 0 0 0 0 0	Radio Madan Radio Madan Radio Madan Radio Madan Radio Madan Radio Madan	Road/Boat Road Road Road/Boat Included under Bunapak Road Road Road Road Road Road Road Road
8	NUBIA	4.Bunapak 5.Bosmun Com.sch 1.Awar 2.Awar Comm. Sch 3.Awar Plantation 1.Nubia 2.Sisimangun 3.Nubia Plantation 4.Bareng Plantation 1.Birap 2.Seven 1 3.Seven 2 SAK 1.iku 2.Sangen 3.Rugasak 1	269 547 0 849 490 355 324 1,042 298 211 353 179 1,626 515 520 591 2,382 600 292	Bunapas HC Bunapas HC Bunapas HC Bogia HC2 Bogia HC2 Bogia HC2 Bogia HC2 Bogia HC2 Bogia HC2 Bogia HC2 Bunapas HC Bunapas HC	577 286 504 812 406 138 268 1,009 351 194 382 82 1,842 612 638 592 2,371 631 431 474	143 58 100 151 80 21 50 122 50 30 29 13 363 115 119 129 494 115 95 97	383 278 132 252 396 198 68 130 450 176 88 150 36 869 287 296 286 1,138 295 203 226	02.11.17 23.11.17 23.11.17 23.11.17 06.11.17 06.11.17 06.11.17 06.11.17 06.11.17 06.11.17 06.11.17 24.11.17 24.11.17 26.11.17 06.11.17 06.11.17	0 0 0 3 1 1 1 1 1 1 1 1 1 0 0 0 0 5 1 1 1 1	0 0 0 0 0 0 0 0 0 0 0 0 0 0 0 0 0 0 0	0 0 0 0 0 0 0 0 0 0 0 0 0 0 0 0 0 0 0	0 0 0 5 0 0 0 0 0 0 0 0 0 0 0 0 0 0 0 0	Radio Madan Radio Madan Radio Madan Radio Madan Radio Madan Radio Madan Garamut FM Radio Madan	Road/Boat Road Road Road/Boat Included under Bunapak Road Road Road Road Road Road Road Road
8	NUBIA	4.Bunapak 5.Bosmun Com.sch 1.Awar 2.Awar Comm. Sch 3.Awar Plantation 1.Nubia 2.Sisimangun 3.Nubia Plantation 4.Bareng Plantation 1.Birap 2.Seven 1 3.Seven 2 SAK 1.i.ku 2.Sangen 3.Rugasak 1 4.Bari	269 547 0 849 490 355 324 1,042 298 211 353 179 1,626 515 520 591 2,382 600 292 434	Bunapas HC Bunapas HC Bunapas HC Bogia HC2 Bogia HC2 Bogia HC2 Bogia HC2 Bogia HC2 Bogia HC2 Bogia HC2 Bunapas HC Bunapas HC Bunapas HC Bunapas HC Bunapas HC Bunapas HC Bunapas HC Bunapas HC Bogia HC2 Bogia HC2 Bogia HC2	577 286 504 812 406 138 268 1,009 351 194 382 82 1,842 612 638 592 2,371 631 431 474	143 58 100 151 80 21 50 122 50 30 29 13 363 115 119 129 494 115 95 97	383 278 132 252 396 198 68 130 450 176 88 150 36 869 287 296 286 1,138 295 203 226 239	02.11.17 23.11.17 23.11.17 23.11.17 06.11.17 06.11.17 06.11.17 06.11.17 06.11.17 06.11.17 06.11.17 24.11.17 24.11.17 26.11.17 06.11.17 09.11.17 07.11.17	0 0 0 1 1 1 1 1 1 1 1 0 0 0 0 5 1 1 1 1	0 0 0 0 0 0 0 0 0 0 0 0 0 0 0 0 0 0 0	0 0 0 0 0 0 0 0 0 0 0 0 0 0 0 0 0 0 0	0 0 0 5 0 0 0 0 0 0 0 0 0 0 0 0 0 0 0 0	Radio Madan Radio Madan Radio Madan Radio Madan Radio Madan Radio Madan Garamut FM Radio Madan Radio Madan	Road/Boat Road Road Road Road/Boat Included under Bunapak Road Road Road Road Road Road Road Road
99	NUBIA BIRAP	4.Bunapak 5.Bosmun Com.sch 1.Awar 2.Awar Comm. Sch 3.Awar Plantation 1.Nubia 2.Sisimangun 3.Nubia Plantation 4.Bareng Plantation 1.Birap 2.Seven 1 3.Seven 2 SAK 1.iku 2.Sangen 3.Rugasak 1	269 547 0 849 490 355 324 1,042 298 211 353 179 1,626 515 520 591 2,382 600 292 434 602	Bunapas HC Bunapas HC Bunapas HC Bogia HC2 Bogia HC2 Bogia HC2 Bogia HC2 Bogia HC2 Bogia HC2 Bogia HC2 Bunapas HC Bunapas HC	577 286 504 812 406 138 268 1,009 351 194 382 82 1,842 612 638 592 2,371 631 431 431 474	143 58 100 151 80 21 50 122 50 30 29 13 363 115 119 129 494 115 95 97 100 87	383 278 132 252 396 198 68 130 450 176 88 150 36 869 287 296 286 1,138 295 203 226 239 175	02.11.17 23.11.17 23.11.17 23.11.17 06.11.17 06.11.17 06.11.17 06.11.17 06.11.17 06.11.17 06.11.17 24.11.17 24.11.17 26.11.17 06.11.17 06.11.17	0 0 0 1 1 1 1 4 1 1 1 1 0 0 0 0 5 5 1 1 1 1 1 1 1 1 1 1	0 0 0 0 0 0 0 0 0 0 0 0 0 0 0 0 0 0 0	0 0 0 0 0 0 0 0 0 0 0 0 0 0 0 0 0 0 0	0 0 0 5 0 0 0 0 0 0 0 0 0 0 0 0 0 0 0 0	Radio Madan Radio Madan Radio Madan Radio Madan Radio Madan Radio Madan Garamut FM Radio Madan	Road/Boat Road Road Road/Boat Included under Bunapak Road Road Road Road Road Road Road Road
99	NUBIA	4.Bunapak 5.Bosmun Com.sch 1.Awar 2.Awar Comm. Sch 3.Awar Plantation 1.Nubia 2.Sisimangun 3.Nubia Plantation 4.Bareng Plantation 1.Birap 2.Seven 1 3.Seven 2 SAK 1.i.ku 2.Sangen 3.Rugasak 1 4.Bari	269 547 0 849 490 355 324 1,042 298 211 353 179 1,626 515 520 591 2,382 600 292 434	Bunapas HC Bunapas HC Bunapas HC Bogia HC2 Bogia HC2 Bogia HC2 Bogia HC2 Bogia HC2 Bogia HC2 Bogia HC2 Bunapas HC Bunapas HC Bunapas HC Bunapas HC Bunapas HC Bunapas HC Bunapas HC Bunapas HC Bogia HC2 Bogia HC2 Bogia HC2	577 286 504 812 406 138 268 1,009 351 194 382 82 1,842 612 638 592 2,371 631 431 474	143 58 100 151 80 21 50 122 50 30 29 13 363 115 119 129 494 115 95 97	383 278 132 252 396 198 68 130 450 176 88 150 36 869 287 296 286 1,138 295 203 226 239	02.11.17 23.11.17 23.11.17 23.11.17 06.11.17 06.11.17 06.11.17 06.11.17 06.11.17 06.11.17 06.11.17 24.11.17 24.11.17 26.11.17 06.11.17 09.11.17 07.11.17	0 0 0 1 1 1 1 1 1 1 1 0 0 0 0 5 1 1 1 1	0 0 0 0 0 0 0 0 0 0 0 0 0 0 0 0 0 0 0	0 0 0 0 0 0 0 0 0 0 0 0 0 0 0 0 0 0 0	0 0 0 5 0 0 0 0 0 0 0 0 0 0 0 0 0 0 0 0	Radio Madan Radio Madan Radio Madan Radio Madan Radio Madan Radio Madan Garamut FM Radio Madan Radio Madan	Road/Boat Road Road Road Road/Boat Included under Bunapak Road Road Road Road Road Road Road Road
99	NUBIA BIRAP	A.Bunapak S.Bosmun Com.sch S.Bosmun Com.sch Awar Awar Comm. Sch Awar Plantation Awar Plantation A.Bareng Plantation A.Bareng Plantation Seven 1 S.Seven 1 S.Seven 2 SAK 1.iku 2.Sangen 3.Rugasak 1 4.Bari 5.Budua	269 547 0 849 490 35 324 1,042 298 211 353 179 1,626 515 520 591 2,382 600 292 434 602 434	Bunapas HC Bunapas HC Bunapas HC Bogia HC2 Bogia HC2 Bogia HC2 Bogia HC2 Bogia HC2 Bogia HC2 Bogia HC2 Bunapas HC Bunapas HC Bunapas HC Bunapas HC Bunapas HC Bunapas HC Bunapas HC2 Bogia HC2 Bogia HC2 Bogia HC2 Bogia HC2	577 286 504 812 406 138 268 1,009 351 194 382 82 1,842 612 638 592 2,371 631 431 431 474 497 338	143 58 100 151 80 21 50 122 50 30 29 13 363 115 119 129 494 115 95 97 100 87 293	383 278 132 252 396 198 68 130 450 176 88 130 450 176 88 150 36 869 287 296 286 1,138 295 203 226 239 175 813	02.11.17 23.11.17 23.11.17 23.11.17 06.11.17 06.11.17 06.11.17 06.11.17 06.11.17 06.11.17 06.11.17 06.11.17 24.11.17 26.11.17 06.11.17 07.11.17 07.11.17	0 0 0 3 1 1 1 1 4 1 1 1 1 0 0 0 0 5 5 1 1 1 1 1 1 5	0 0 0 0 0 0 0 0 0 0 0 0 0 0 0 0 0 0 0	0 0 0 0 0 0 0 0 0 0 0 0 0 0 0 0 0 0 0	0 0 0 5 0 0 0 0 0 0 0 0 0 0 0 0 0 0 0 0	Radio Madan Radio Madan Radio Madan Radio Madan Radio Madan Garamut FM Radio Madan Radio Madan Radio Madan	Road/Boat Road Road Road Included under Bunapak Road Road Road Road Road Road Road Road
99	NUBIA BIRAP	4.Bunapak 5.Bosmun Com.sch 1.Awar 2.Awar Comm. Sch 3.Awar Plantation 1.Nubia 2.Sisimangun 3.Nubia Plantation 4.Bareng Plantation 4.Bareng Plantation 1.Birap 2.Seven 1 3.Seven 2 SAK 1.iku 2.Sangen 3.Rugasak 1 4.Bari 5.Budua 1.Boikulu 2.Kamasina 3.Ambu	269 547 0 849 490 35 324 1,042 298 211 353 179 1,626 515 520 591 2,382 600 292 434 602 434 602 434 602 454	Bunapas HC Bunapas HC Bunapas HC Bogia HC2 Bogia HC2 Bogia HC2 Bogia HC2 Bogia HC2 Bogia HC2 Bogia HC2 Bunapas HC Bunapas HC Bunapas HC Bunapas HC Bunapas HC Bunapas HC2 Bogia HC2 Bogia HC2 Bogia HC2 Bogia HC2 Bogia HC2 Bogia HC2 Bogia HC2	5777 286 504 812 406 138 268 1,009 351 194 382 82 1,842 612 638 592 2,371 631 431 431 474 497 338 1,672 500 234 212	143 58 100 151 80 21 50 122 50 30 29 13 363 115 119 129 494 115 95 97 100 87 293 86 42 29	383 278 132 252 396 68 130 450 176 88 130 450 176 88 150 36 869 287 296 286 286 1,138 295 203 226 239 175 813 242 109	02.11.17 23.11.17 23.11.17 23.11.17 06.11.17 06.11.17 06.11.17 06.11.17 06.11.17 06.11.17 06.11.17 26.11.17 26.11.17 07.11.17 07.11.17 06.11.17 06.11.17 06.11.17	0 0 0 3 1 1 1 1 1 1 1 1 0 0 0 0 0 0 5 1 1 1 1 1	0 0 0 0 0 0 0 0 0 0 0 0 0 0 0 0 0 0 0	0 0 0 0 0 0 0 0 0 0 0 0 0 0 0 0 0 0 0	0 0 0 5 0 0 0 0 0 0 0 0 0 0 0 0 0 0 0 0	Radio Madan Radio Madan Radio Madan Radio Madan Radio Madan Radio Madan Garamut FM Radio Madan Radio Madan Radio Madan Radio Madan Radio Madan Radio Madan	Road/Boat Road Road Road Road/Boat Included under Bunapak Road Road Road Road Road Road Road Road
99	NUBIA BIRAP	4.Bunapak 5.Bosmun Com.sch 1.Awar 2.Awar Comm. Sch 3.Awar Plantation 1.Nubia 2.Sisimangun 3.Nubia Plantation 4.Bareng Plantation 1.Birap 2.Seven 1 3.Seven 2 SAK 1.iku 2.Sangen 3.Rugasak 1 4.Bari 5.Budua 1.Boikulu 2.Kamasina	269 547 0 849 490 35 324 1,042 298 211 353 179 1,626 515 520 591 2,382 600 292 434 602 434 602 454 1,804	Bunapas HC Bunapas HC Bunapas HC Bogia HC2 Bogia HC2 Bogia HC2 Bogia HC2 Bogia HC2 Bogia HC2 Bogia HC2 Bunapas HC Bunapas HC Bunapas HC Bunapas HC Bunapas HC Bunapas HC2 Bogia HC2 Bogia HC2 Bogia HC2 Bogia HC2 Bogia HC2	577 286 504 812 406 138 268 1,009 351 194 382 82 1,842 612 638 592 2,371 631 431 474 497 338 1,672 500 234	143 58 100 151 80 21 50 122 50 30 29 13 363 115 119 129 494 115 95 97 100 87 293 86 42	383 278 132 252 396 198 68 130 450 176 88 130 450 176 88 150 36 869 287 296 286 1,138 295 203 226 239 175 813 242 109	02.11.17 23.11.17 23.11.17 23.11.17 06.11.17 06.11.17 06.11.17 06.11.17 06.11.17 06.11.17 06.11.17 24.11.17 26.11.17 26.11.17 07.11.17 07.11.17 06.11.17 06.11.17	0 0 0 3 1 1 1 1 4 1 1 1 1 0 0 0 0 0 0 5 1 1 1 1 1 1 1 1 1	0 0 0 0 0 0 0 0 0 0 0 0 0 0 0 0 0 0 0	0 0 0 0 0 0 0 0 0 0 0 0 0 0 0 0 0 0 0	0 0 0 5 0 0 0 0 0 0 0 0 0 0 0 0 0 0 0 0	Radio Madan Radio Madan Radio Madan Radio Madan Radio Madan Radio Madan Garamut FM Radio Madan Radio Madan Radio Madan Radio Madan	Road/Boat Road Road Road/Boat Included under Bunapak Road Road Road Road Road Road Road Road

LLG	WARD	VILLAGE	Estimated 2017 Data Based On 2014 Data	Health Centre	Population Surveyed	House Holds Surveyed	Nets Issued	Date Of Distribution		Bmobile		Houses With Radios	Radio Networks	Comment
		1.Masawura	178	Bogia HC2	152	29	69	07.11.17	1	0	0	0	Radio Madan	Road/Coastal
		2.Sepa	509	Bogia HC2	436	100	223	07.11.17	1	0	0	0	Radio Madan	Road/Coastal
		3.Simaia	135	Bogia HC2	104	19	48	07.11.17	1	0	0	0	Radio Madan	Road/Coastal
		4.Catholic Mission	20	Bogia HC2	121	19	65	07.11.17	1	0	0	0	Radio Madan	Road/Coastal
13	RUGU		3,176		2,643	527	1,264		5	0	0	25		
		1.Ariap	823	Igos HC	858	139	409	08.11.17	1	0	0	2	Garamut FM	Road
		2.Tiap	538	Igos HC	531	108	262	08.11.17	1	0	0	12	Garamut FM	Road
		3.Tongbur	507	Igos HC	473	88	223	08.11.17	1	0	0	0	Garamut FM	Road
		4.Niapak	925	Igos HC	398	128	187	09.11.17	1	0	0	9	Garamut FM	Road
		5.Warames	382	Igos HC	383	64	183	09.11.17	1	0	0	2	Garamut FM	Road
14	BANAG	G	280		676	110	316		3	0	0	27		
		1.Mikera	172	Igos HC	170	26	80	07.11.17	1	0	0	11	Garamut FM	Trek 2 Hrs
		2. Banag	109	Igos HC	102	20	47	07.11.17	1	0	0	4	Garamut FM	Trek 2 Hrs
		3.Wakema	NEW	Igos HC	404	64	189	07.11.17	1	0	0	12	Garamut FM	Road
15	GIRI TI	UNG	1,723	Ű	1,900	382	900		0	0	0	0		
-	-	1.Giri 1	311	Bunapas HC	255	50	125	25.11.17	0	0	0	0		Road
		2.Giri 2	654	Bunapas HC	820	162	384	25.11.17	0	0	0	0		Road
	1	3.Tung	138	Bunapas HC	152	35	74	25.11.17	0	0	0	0		Road
	1	4.Garaty	423	Bunapas HC	444	92	201	25.11.17	0	0	0	0		Road
	-	4.Garaty 5.Regene	423	Bunapas HC Bunapas HC	229	92 43	116	25.11.17	0	0	0	0		Road
10		÷	1,891		229	43 389	951	20.11.17	0	0	0	0		Nuau
10	, DAIVIAľ			Runness LIC				DE 44 47	-			-		Deet
		1.Damangap	199	Bunapas HC	331	50	161	25.11.17	0	0	0	0		Boat
	+	2.Humkanan	556	Bunapas HC	560	100	267	02.11.17	0	0	0	0		Boat
	+	3.Jerikin	289	Bunapas HC	298	72	159	25.11.17	0	0	0	0		Boat
		4.Kukum	451	Bunapas HC	591	117	239	02.11.17	0	0	0	0		Boat
		5.Mbatnemb	245	Bunapas HC	250	50	125	25.11.17	0	0	0	0		Boat
		6.Abbu Comm.sch	151	Bunapas HC					0	0	0	0		Included under Damangap
17	KUMN	UNG	468		1,431	273	691		0	0	0	0		
		1.Akukum	266	Bunapas HC	256	46	136	26.11.17	0	0	0	0		Bunapas HC
		2.kumnung	202	Bunapas HC	733	146	348	26.11.17	0	0	0	0		Bunapas HC
		3.Wanrnung	0	Bunapas HC	442	81	207	26.11.17	0	0	0	0		Bunapas HC
18	MINUN	NG	851		1,630	316	774		0	0	0	0		
		1.Minung	319	Igos HC	393	83	171	28.11.17	0	0	0	0		Boat
		2.Pir 2	277	Igos HC	800	150	395	28.11.17	0	0	0	0		Boat
		3.Temnung	256	Igos HC	437	83	208	28.11.17	0	0	0	0		Boat
19	KORA	*	395	Ŭ	373	70	175		1	0	0	20		
		1.Korak	395	Igos HC	373	70	175	05.11.17	1	0	0	20	Garamut FM	2-3 Hr Trek
		2.Akuiuic	0	Ű.										Non Existant
20	MIKAR		2,270	igeeine	2,076	357	959		5	0	0	134		
		1.lgos	501	Igos HC	409	64	191	09.11.17	1	0	0	8	Garamut FM	Road
		2.Iruari	563	Igos HC	571	117	277	09.11.17	1	0	0	19	Garamut FM	Road
		3.Mikarew	644	Igos HC	558	78	238	09.11.17	1	0	0	27	Garamut FM	Road
		4.Wazangbang	499	Igos HC	513	93	242	09.11.17	1	0	0	77	Garamut FM	Road/Trek
		5.Mikarew C/Sch	63	Igos HC	25	5	11	09.11.17	1	0	0	3	Garamut FM	Road
21	ABEGI		1,288		1,372		641	09.11.17	3		0	57	Garamut i M	Ruau
21	ABEGI				462	223 81		07.11.17		0				C .
		1.Abegini	319	<u>,</u>			217		1		0	18	Garamut FM	Road
		2.lkemen	603	Igos HC	595	92	280	07.11.17	1	0	0	27	Garamut FM	Road
		3.Zum	366	Igos HC	315	50	144	07.11.17	1	0	0	12	Garamut FM	Road
22	DINAM		1,874		1,978	330	921		5	0	0	92	-	
	1	1.Adui	273	Igos HC	386	58	183	06.11.17	1	0	0	29	Garamut FM	Road
		2.Dinam	467	Igos HC	175	31	85	06.11.17	1	0	0	10	Garamut FM	Road/Trek
	<u> </u>	3.Warekam	708	Igos HC	559	94	262	06.11.17	1	0	0	23	Garamut FM	Road
	<u> </u>	4.Kum	427	Igos HC	421	81	197	06.11.17	1	0	0	2	Garamut FM	Road/Trek
	I	5.Dinum Community	0	0	437	66	194	06.11.17	1	0	0	28	Garamut FM	Road
23	APENO		822		745	140	355		2	0	0	0		
	1	1.Apengan 1	457	Bogia HC2	408	75	190	07.11.17	1	0	0	0	Radio Madan	Road
		2.Apengan 2	366	÷	337	65	165	07.11.17	1	0	0	0	Radio Madan	Road
24	ARIAN	IGON	2,325		2,280	416	1,108		4	0	0	0		
		1.Ariagon	1,312	Ariagon HC2	1,052	191	506	04.11.17	1	0	0	0		Road
		2.Puk	519	Ariagon HC2	511	90	252	03.11.17	1	0	0	0		Road
_		3.Ariagon sub H/cntr	0	Ariagon HC2	261	45	130	04.11.17	1	0	0	0		Road
	1	4.Mari	494		456	90	220	04.11.17	1	0	0	0		Road
		T.IVICITI		Ŭ	1,667	394	834		2	0	0	0		
25			1,730		1,007	394								
25	AMBER		1,730 1,154		1,304	394	652	04.11.17	1	0	0	0		4 Hr Trek
25	AMBEF	R AREP 1.Amber		Ariagon HC2	1,304						0	0		4 Hr Trek 4 Hr Trek
		R AREP 1.Amber 2.Arep	1,154 575	Ariagon HC2	-	300	652	04.11.17 04.11.17	1 1 3	0 0 0				
		R AREP 1.Amber 2.Arep SEN GUN	1,154 575 1,461	Ariagon HC2 Ariagon HC2	1,304 363 1,465	300 94 295	652 182 708	04.11.17	1	0	0	0	Garamut FM	4 Hr Trek
		R AREP 1.Amber 2.Arep SEN GUN 1.Aringen	1,154 575 1,461 635	Ariagon HC2 Ariagon HC2 Igos HC	1,304 363 1,465 608	300 94 295 102	652 182 708 289	04.11.17 05.11.17	1 3 1	0 0 0	0 0 0	0 41 0		4 Hr Trek 3 Hr Trek
		R AREP 1.Amber 2.Arep SEN GUN 1.Aringen 2.Bekun	1,154 575 1,461 635 384	Ariagon HC2 Ariagon HC2 Igos HC Igos HC	1,304 363 1,465 608 425	300 94 295 102 96	652 182 708 289 211	04.11.17 05.11.17 05.11.17	1 3 1 1	0 0 0	0 0 0	0 41 0 1	Garamut FM	4 Hr Trek 3 Hr Trek 3 Hr Trek
26	ARING	R AREP 1.Amber 2.Arep SEN GUN 1.Aringen 2.Bekun 3.Gun No.1	1,154 575 1,461 635 384 443	Ariagon HC2 Ariagon HC2 Igos HC Igos HC Igos HC	1,304 363 1,465 608 425 432	300 94 295 102 96 97	652 182 708 289 211 208	04.11.17 05.11.17	1 3 1 1 1	0 0 0 0	0 0 0 0	0 41 0 1 40		4 Hr Trek 3 Hr Trek
26		R AREP 1.Amber 2.Arep SEN GUN 1.Aringen 2.Bekun 3.Gun No.1 SIRIN	1,154 575 1,461 635 384 443 1,352	Ariagon HC2 Ariagon HC2 Igos HC Igos HC Igos HC	1,304 363 1,465 608 425 432 1,352	300 94 295 102 96 97 259	652 182 708 289 211 208 668	04.11.17 05.11.17 05.11.17 05.11.17	1 3 1 1 1 2	0 0 0 0 0 0	0 0 0 0 0 0	0 41 0 1 40 0	Garamut FM	4 Hr Trek 3 Hr Trek 3 Hr Trek 3 Hr Trek 3 Hr Trek
26	ARING	R AREP 1.Amber 2.Arep SEN GUN 1.Aringen 2.Bekun 3.Gun No.1 (SIRIN 1.Sirin	1,154 575 1,461 635 384 443 1,352 741	Ariagon HC2 Ariagon HC2 Igos HC Igos HC Igos HC Igos HC Ariagon HC2	1,304 363 1,465 608 425 432 1,352 768	300 94 295 102 96 97 259 144	652 182 708 289 211 208 668 358	04.11.17 05.11.17 05.11.17 05.11.17 03.11.17	1 3 1 1 1 2 1	0 0 0 0 0 0	0 0 0 0 0 0 0	0 41 0 1 40 0 0	Garamut FM	4 Hr Trek 3 Hr Trek 3 Hr Trek 3 Hr Trek Road
26	ARING	R AREP 1.Amber 2.Arep SEN GUN 1.Aringen 2.Bekun 3.Gun No.1 K SIRIN 1.Sirin 2.Dimuk	1,154 575 1,461 635 384 443 1,352 741 610	Ariagon HC2 Ariagon HC2 Igos HC Igos HC Igos HC Ariagon HC2 Ariagon HC2	1,304 363 1,465 608 425 432 1,352 768 584	300 94 295 102 96 97 259 144 115	652 182 708 289 211 208 668 358 310	04.11.17 05.11.17 05.11.17 05.11.17	1 3 1 1 2 1 1 1	0 0 0 0 0 0 0 0	0 0 0 0 0 0 0 0	0 41 0 1 40 0 0 0	Garamut FM	4 Hr Trek 3 Hr Trek 3 Hr Trek 3 Hr Trek 3 Hr Trek
26	ARING	R AREP 1.Amber 2.Arep EN GUN 1.Aringen 2.Bekun 3.Gun No.1 (SIRIN 1.Sirin 2.Dimuk WAZAMB	1,154 575 1,461 635 384 443 1,352 741 610 1,876	Ariagon HC2 Ariagon HC2 Igos HC Igos HC Igos HC Ariagon HC2 Ariagon HC2	1,304 363 1,465 608 425 432 1,352 768 584 1,998	300 94 295 102 96 97 259 144 115 418	652 182 708 289 211 208 668 358 310 997	04.11.17 05.11.17 05.11.17 05.11.17 03.11.17 03.11.17	1 3 1 1 2 1 1 3	0 0 0 0 0 0 0 0 0	0 0 0 0 0 0 0 0 0 0	0 41 0 1 40 0 0 0 0 0	Garamut FM	4 Hr Trek 3 Hr Trek 3 Hr Trek 3 Hr Trek Road Road
26	ARING	R AREP 1.Amber 2.Arep EN GUN 1.Aringen 2.Bekun 3.Gun No.1 (SIRIN 1.Sirin 2.Dimuk WAZAMB 1.Beiamp	1,154 575 1,461 635 384 443 1,352 741 610 1,876 1,025	Ariagon HC2 Ariagon HC2 Igos HC Igos HC Igos HC Ariagon HC2 Ariagon HC2 Ariagon HC2	1,304 363 1,465 608 425 432 1,352 768 584 1,998 1,017	300 94 295 102 96 97 259 144 115 418 200	652 182 708 289 211 208 668 358 310 997 511	04.11.17 05.11.17 05.11.17 05.11.17 03.11.17 05.11.17 05.11.17	1 3 1 1 1 2 1 1 3 1	0 0 0 0 0 0 0 0 0 0	0 0 0 0 0 0 0 0 0 0 0 0	0 41 0 1 40 0 0 0 0 0 0	Garamut FM	4 Hr Trek 3 Hr Trek 3 Hr Trek 3 Hr Trek Road Road Road
26	ARING	R AREP 1.Amber 2.Arep EN GUN 1.Aringen 2.Bekun 3.Gun No.1 (SIRIN 1.Sirin 2.Dimuk WAZAMB 1.Beiamp 2.Giar	1,154 575 1,461 635 384 443 1,352 741 610 1,876 1,025 482	Ariagon HC2 Ariagon HC2 Igos HC Igos HC Igos HC Ariagon HC2 Ariagon HC2 Ariagon HC2 Ariagon HC2	1,304 363 1,465 608 425 432 1,352 768 584 1,998 1,017 635	300 94 295 102 96 97 259 144 115 418 200 148	652 182 708 289 211 208 668 358 310 997 511 319	04.11.17 05.11.17 05.11.17 05.11.17 05.11.17 05.11.17 05.11.17 05.11.17	1 3 1 1 1 2 1 1 3 1 1 1	0 0 0 0 0 0 0 0 0 0 0 0	0 0 0 0 0 0 0 0 0 0 0 0 0	0 41 0 1 40 0 0 0 0 0 0 0 0 0	Garamut FM	4 Hr Trek 3 Hr Trek 3 Hr Trek 3 Hr Trek Road Road Road Road
26 27 28	ARING	R AREP 1.Amber 2.Arep EN GUN 1.Aringen 2.Bekun 3.Gun No.1 (SIRIN 1.Sirin 2.Dimuk WAZAMB 1.Beiamp 2.Giar 3.Wazamb	1,154 575 1,461 635 384 443 1,352 741 610 1,876 1,025 482 369	Ariagon HC2 Ariagon HC2 Igos HC Igos HC Igos HC Ariagon HC2 Ariagon HC2 Ariagon HC2 Ariagon HC2 Ariagon HC2 Ariagon HC2	1,304 363 1,465 608 425 432 1,352 768 584 1,998 1,017 635 346	300 94 295 102 96 97 259 144 115 418 200 148 70	652 182 708 289 211 208 668 358 310 997 511 319 167	04.11.17 05.11.17 05.11.17 05.11.17 03.11.17 05.11.17 05.11.17	1 3 1 1 1 2 1 1 3 1 1 1 1	0 0 0 0 0 0 0 0 0 0 0 0 0 0 0	0 0 0 0 0 0 0 0 0 0 0 0	0 41 0 1 40 0 0 0 0 0 0 0 0 0 0 0 0	Garamut FM	4 Hr Trek 3 Hr Trek 3 Hr Trek 3 Hr Trek Road Road Road
26 27 28	ARING	R AREP 1.Amber 2.Arep EN GUN 1.Aringen 2.Bekun 3.Gun No.1 (SIRIN 1.Sirin 2.Dimuk WAZAMB 1.Beiamp 2.Giar	1,154 575 1,461 635 384 443 1,352 741 610 1,876 1,025 482	Ariagon HC2 Ariagon HC2 Igos HC Igos HC Igos HC Ariagon HC2 Ariagon HC2 Ariagon HC2 Ariagon HC2 Ariagon HC2 Ariagon HC2	1,304 363 1,465 608 425 432 1,352 768 584 1,998 1,017 635	300 94 295 102 96 97 259 144 115 418 200 148	652 182 708 289 211 208 668 358 310 997 511 319	04.11.17 05.11.17 05.11.17 05.11.17 05.11.17 05.11.17 05.11.17 05.11.17	1 3 1 1 1 2 1 1 3 1 1 1	0 0 0 0 0 0 0 0 0 0 0 0	0 0 0 0 0 0 0 0 0 0 0 0 0	0 41 0 1 40 0 0 0 0 0 0 0 0 0	Garamut FM	4 Hr Trek 3 Hr Trek 3 Hr Trek 3 Hr Trek Road Road Road Road
26 27 28	ARING	R AREP 1.Amber 2.Arep EN GUN 1.Aringen 2.Bekun 3.Gun No.1 (SIRIN 1.Sirin 2.Dimuk WAZAMB 1.Beiamp 2.Giar 3.Wazamb	1,154 575 1,461 635 384 443 1,352 741 610 1,876 1,025 482 369	Ariagon HC2 Ariagon HC2 Igos HC Igos HC Igos HC Ariagon HC2 Ariagon HC2 Ariagon HC2 Ariagon HC2 Ariagon HC2 Ariagon HC2	1,304 363 1,465 608 425 432 1,352 768 584 1,998 1,017 635 346	300 94 295 102 96 97 259 144 115 418 200 148 70	652 182 708 289 211 208 668 358 310 997 511 319 167	04.11.17 05.11.17 05.11.17 05.11.17 05.11.17 05.11.17 05.11.17 05.11.17	1 3 1 1 1 2 1 1 3 1 1 1 1	0 0 0 0 0 0 0 0 0 0 0 0 0 0 0	0 0 0 0 0 0 0 0 0 0 0 0 0 0 0	0 41 0 1 40 0 0 0 0 0 0 0 0 0 0 0 0	Garamut FM	4 Hr Trek 3 Hr Trek 3 Hr Trek 3 Hr Trek Road Road Road Road

LLG	WARD	VILLAGE	Estimated 2017 Data Based On 2014 Data	Health Centre	Population Surveyed	House Holds Surveyed	Nets Issued	Date Of Distribution	Digicel	Bmobile	Citifon	Houses With Radios	Radio Networks	Comment
30	DUAPN	/UNG	1,209		1,058	191	505		2	0	0	0		
		1.Duapmung	574	Ariagon HC2	492	91	238	06.11.17	1	0	0	0		Road/3 Hr Trek
		2.Mangigum	635	Ariagon HC2	566	100	267	06.11.17	1	0	0	0		Road/3 Hr Trek
31	ANDAF	RUM	1,311		1,341	235	689		4	0	0	0		
		1.Andarum	422	Ariagon HC2	460	76	223	07.11.17	1	0	0	0		Road/3 Hr Trek
		2.Raptuk	404	Ariagon HC2	424	71	226	07.11.17	1	0	0	0		Road/3 Hr Trek
		3.Pauvrit	110	Ariagon HC2	134	24	73	07.11.17	1	0	0	0		Road/3 Hr Trek
		4.Sokumu	376	Ariagon HC2	323	64	167	07.11.17	1	0	0	0		Road/3 Hr Trek
32	WARD	THIRTY THREE	1,067		1,023	223	520		3	0	0	0		
		1.Ingamuk	237	Ariagon HC2	238	50	121	04.11.17	1	0	0	0		Road/3 Hr Trek
		2.Isingen	496	Ariagon HC2	446	99	228	04.11.17	1	0	0	0		Road/3 Hr Trek
		3.Isung	334	Ariagon HC2	339	74	171	04.11.17	1	0	0	0		Road/3 Hr Trek
33	BARITI	JMBO	2,028		1,774	306	875		3	0	0	0		
		1.Barit	540	Ariagon HC2	506	100	249	07.11.17	1	0	0	0		Road/3 Hr Trek
		2.Reng	892	Ariagon HC2	828	106	413	06.11.17	1	0	0	0		Road/3 Hr Trek
		3.Umbo	597	Ariagon HC2	440	100	213	07.11.17	1	0	0	0		Road/3 Hr Trek
34	KAYON	ЛА	3,596		3,916	612	1,823		2	0	0	159		
		1.Wankin	579	Kayoma HC	514	92	246	15.11.17	0	0	0	91	NBC	Boat
		2.Dakit	976	Kayoma HC	1,010	147	496	15.11.17	0	0	0	3	NBC	Boat
		3.Yamu	1,013	Kayoma HC	1,320	200	621	14.11.17	1	0	0	12	NBC	Boat
		4.zukin	765	Kayoma HC	859	139	356	14.11.17	0	0	0	20	NBC	Boat
		5.kayoma	216	Kayoma HC	213	34	104	14.11.17	1	0	0	33	NBC	Boat
		6.Kayoma Sub H/cntr	47	Kayoma HC										Included under Kayoma
35	BANG	WOKAM	2,929		2,868	410	1,350		1	0	0	79		•
		1.Bangapela	2,023	Kayoma HC	2,032	259	950	14.11.17	1	0	0	76	NBC	Boat
		2.Wokam	905	Kayoma HC	836	151	400	14.11.17	0	0	0	3	NBC	Boat
36	SANAI	TARINGI	786		952	151	433		0	0	0	0		
		1.Taringi	786	Bunapas HC	952	151	433	24.11.17	0	0	0	0		Boat/Trek
37	NAUPI		1,016		1,160	204	537		2	0	0	20		
		1.Naupi 1	311	Bogia HC2	420	80	183	07.11.17	1	0	0	20	Radio Madan	Boat/Trek
		2.Wanam	706	Bogia HC2	740	124	354	07.11.17	1	0	0	0	Radio Madan	Boat/Trek
38	GWAIA	AKURAI	1,583	-	2,317	396	1,099		0	0	0	0		
		1.Gwaia	1,053	Bunapas HC	1,175	229	563	26.11.17	0	0	0	0		Boat/Trek
		2.Akurai	529	Bunapas HC	616	100	294	26.11.17	0	0	0	0		Boat/Trek
		3Amarong	0	Bunapas HC	526	67	242	26.11.17	0	0	0	0		Boat/Trek
39	BOGIA	URBAN	863	·	813	120	393		1	0	0	0		
	1	1.Bogia Urban	863	Bogia HC2	813	120	393	07.11.17	1	0	0	0	Radio Madan	Bogia HC

ANNEX TWO

MADANG PROVINCE MADANG DISTRICT POPULATION 2017 LLIN DISTRIBUTION SUMMARY SHEET

		VILLAGE	Estimated 2017 Data Based On 2014 Data	Health Centre	Surveyed	House Holds Surveyed		Date Of Distribution	Ĩ	Bmobile		Houses With Radios	Radio Networks	Comment
	ANG		162,901		165,788	28,473	80,123		262	207	0	6,116	227	
	ENOB I		98,321		97,646	18,190	47,313		153 7	109	0	5,206	143	
1	WARD	1.Foran&Sissiak (019)	9,676 6,684	Sisiak HC	4,945 2044	1,034 407	2,601 1,068	29-30.10.17	1	7 1	0	106	NBC	Road
		2.Mirkuk	313	Sisiak HC Sisiak HC	474	81	238	30-31.10.17	1	1	0	26	NBC	Road
		3.Panim	820	Sisiak HC	1038	237	560	30.10.17	1	1	0	20	NBC	Road
		4.Yahil	557	Sisiak HC	411	92	214	30-31.10.17	1	1	0	26	NBC	Road
		5.Basi	0				2					20		Same as Furan
		6.Beon Correctv Inst.	776	Sisiak HC	494	135	276	30.10.17	1	1	0	29	NBC	Road
		7.Rv-Yawat	159	Sisiak HC	298	43	149		1	1	0		NBC	Book not returned
		8.Mengku	367	Sisiak HC	186	39	96	30-31.10.17	1	1	0	25	NBC	Road
2	WARD	3	2,188		1,939	316	935		6	6	0	83		
		1.Korog 1	382	Sisiak HC	349	61	172	19-20.10.17	1	1	0	14	NBC	Road/Trek
		2.Korog 2	146		109	17	50	19-20.10.17	1	1	0		NBC	Road/Trek
		3.Opi	398	Sisiak HC	313	38	156	19-20.10.17	1	1	0	20	NBC	Road/Trek
		4.Urugun	299	Sisiak HC	277	50	134	19-20.10.17	1	1	0	13	NBC	Road/Trek
		5.Barhim 1	638	Sisiak HC	588	100	276	19-20.10.17	1	1	0	15	NBC	Road/Trek
~	WARD	6.Barhim 2	324	Sisiak HC	303 6,512	50 1,224	147 3,185	19-20.10.17	1 6	1 6	0	21 529	NBC	Road/Trek
3	WARD	1.Butelgut	5,992 457	Sisiak HC	6,512 428	92	3,185 207	15-17.10.17	1	6 1	0	529 14	NBC	Road
		2.Kamba	457	Sisiak HC Sisiak HC	1189	269	604	23.10.17	1	1	0	60	NBC	Road
		3.Kauris	810	Sisiak HC	808	151	379	23.10.17	1	1	0	66	NBC	Road
		4.Mis	1,992	Sisiak HC	2329	394	1123	17-18.10.17	1	1	0	289	NBC	Road
		5.Silibob	743	Sisiak HC	697	121	350	17.10.17	1	1	0	100	NBC	Road
		6.Sagalau	785	Sisiak HC	1061	197	522	17-18.10.17	1	1	0		NBC	Road
4	WARD	5	4,694		4,983	894	2,369		7	7	0	167		
		1.Siar	0	Baitabag HC										Main ward name
		2.Siar Plantation	896	Baitabag HC	1,010	197	481	27.10.17	1	1	0	30	FM;NBC	Road
		4.Siar Central	1,135	Baitabag HC	1,256	232	600	27.10.17	1	1	0	31	FM;NBC	Road
		5.Siar Nirau	356	Baitabag HC	578	96	273	27.10.17	1	1	0	21	FM;NBC	Road
		6.Siar Ulden/Damon	643	Baitabag HC	791	91	369	27.10.17	1	1	0	42	FM;NBC	Road
		7.Siar Dala/Lipan	528	Baitabag HC	640	159	310	27.10.17	1	1	0	4	FM;NBC	Road
		8.Siar Island	633	Baitabag HC	358	69	178	27.10.17	1	1	0	2	FM;NBC	Boat
		9.Siar Libdamon 10.Siar Plantation	264 240	Baitabag HC	350	50	450	27.10.17	1	1	0	37	FM:NBC	Non Existant Road
5	WARD		8,227	Baitabag HC	10,328	1,962	158 4,963	27.10.17	6	6	0	613	FIVI,INDC	Ruau
5	WARD	1.Malamal	1,300	Baitabag HC	1,597	347	765	31.10.17	1	1	0	101	FM;NBC	Road
		2.Riwo	3,536	Baitabag HC	3,891	849	1,875	31.10.17	1	1	0	101	FM;NBC	Road
		3.Nagada Pltn/kristen	1,412	Baitabag HC	1,000	177	483	25.10.17	1	1	0	176	FM,NBC	Road
		4.Nagada Block/Daleb	1,486	Baitabag HC	2,037	291	977	25.10.17	1	1	0	88	FM,NBC	Road
		4.Nagada village	NEW	Baitabag HC	1,310	200	626	25.10.17	1	1	0	119	FM,NBC	Road
		5.Pau	492	Baitabag HC	493	98	237	31.10.17	1	1	0	20	FM;NBC	Road
6	WARD	07	5,674		9,037	1,680	4,303		14	14	0	336		
		1.Ambarina Com.Sch	111	•	343	68	159	25.10.17	1	1	0	29	FM,NBC	Road
		2.Ambron	858	Baitabag HC	771	150	362	25.10.17	1	1	0	4	FM,NBC	Road
		3.Balepa	166	÷	249	50	125	25.10.17	1	1	0	11	FM,NBC	Road
		4.Baitap	1,732	Baitabag HC	1,559 223	242	743	25.10.17	1	1	0	40	FM,NBC	Road
		5.Bitep 6.Damaika	197 107	Baitabag HC Baitabag HC	223	50 49	107 130	25.10.17 25.10.17	1	1	0	32 18	FM,NBC FM,NBC	Road Road
		7.Gamoi	875	Ŭ	1,896	352	905	25.10.17	1	1	0	41	FM,NBC	Road
		8.Guntabag	372	<u>,</u>	227	50	107	25.10.17	1	1	0	6	FM,NBC	Road
		9.Nabonob	173	-							Ű	ÿ		Non Existant
		10.Amron Luth.Miss	261	Baitabag HC	271	50	128	25.10.17	1	1	0	12	FM,NBC	Road
		11.Baitabag Luth.Miss	258	Baitabag HC	232	36	110	25.10.17	1	1	0	11	FM,NBC	Road
	1			Baitabag HC	494	106	236	25.10.17	1	1	0	22	FM,NBC	Road
		12. Baitabag	564	Dallabay IIC	101						0	21	FM,NBC	Road
		12. Baitabag 13. Gatba	564 NEW	Baitabag HC	380	77	179	25.10.17	1	1				
		13. Gatba 14. Matupi	NEW NEW	Baitabag HC Baitabag HC	380 1,280	250	612	25.10.17	1	1	0	65	FM,NBC	Road
		13. Gatba 14. Matupi 15. Pau 2	NEW NEW NEW	Baitabag HC	380 1,280 843	250 150	612 400		1 1	1 1	0	24	FM,NBC FM,NBC	Road Road
7	WARD	13. Gatba 14. Matupi 15. Pau 2 8	NEW NEW NEW 4,350	Baitabag HC Baitabag HC Baitabag HC	380 1,280 843 4,001	250 150 690	612 400 1,963	25.10.17 25.10.17	1 1 9	1 1 9	0 0	24 57	FM,NBC	Road
7	WARD	13. Gatba 14. Matupi 15. Pau 2 8 1.Budad	NEW NEW 4,350 633	Baitabag HC Baitabag HC Baitabag HC Alexishafen HC	380 1,280 843 4,001 811	250 150	612 400	25.10.17	1 1	1 1	0	24		Road
7	WARD	13. Gatba 14. Matupi 15. Pau 2 8 1.Budad 2.Hapurpi	NEW NEW 4,350 633 268	Baitabag HC Baitabag HC Baitabag HC Baitabag HC Alexishafen HC Alexishafen HC	380 1,280 843 4,001 811	250 150 690 148	612 400 1,963 398	25.10.17 25.10.17 02.11.17	1 1 9 1	1 1 9 1	0 0 0	24 57 7	FM,NBC BC MADAN	Road Road Covered under ward 9
7	WARD	13. Gatba 14. Matupi 15. Pau 2 8 1.Budad 2.Hapurpi 3.Haven	NEW NEW NEW 4,350 633 268 860	Baitabag HC Baitabag HC Baitabag HC Alexishafen HC Alexishafen HC Alexishafen HC	380 1,280 843 4,001 811 2 761	250 150 690 148 150	612 400 1,963 398 373	25.10.17 25.10.17 02.11.17 03.11.17	1 1 9 1 1	1 1 9 1 1	0 0 0	24 57 7 6	FM,NBC BC MADAN BC MADAN	Road Road Covered under ward 9 Road
7	WARD	13. Gatba 14. Matupi 15. Pau 2 8 1.Budad 2.Hapurpi 3.Haven 4.Mebat	NEW NEW 4,350 633 268 860 1,086	Baitabag HC Baitabag HC Baitabag HC Alexishafen HC Alexishafen HC Alexishafen HC Alexishafen HC	380 1,280 843 4,001 811 761 802	250 150 690 148 150 122	612 400 1,963 398 373 393	25.10.17 25.10.17 02.11.17 03.11.17 03.11.17	1 1 9 1 1 1 1	1 1 9 1 1 1 1	0 0 0 0	24 57 7 6 33	FM,NBC BC MADAN BC MADAN BC MADAN	Road Road Covered under ward 9 Road Road
7	WARD	13. Gatba 14. Matupi 15. Pau 2 8 1.Budad 2.Hapurpi 3.Haven 4.Mebat 5.Bagawa	NEW NEW 4,350 633 268 860 1,086 695	Baitabag HC Baitabag HC Baitabag HC Alexishafen HC Alexishafen HC Alexishafen HC Alexishafen HC Alexishafen HC	380 1,280 843 4,001 811 761 802 513	250 150 690 148 150 122 74	612 400 1,963 398 373 393 252	25.10.17 25.10.17 02.11.17 03.11.17 03.11.17	1 9 1 1 1 1 1	1 9 1 1 1 1 1	0 0 0 0 0 0	24 57 7 6 33 0	FM,NBC BC MADAN BC MADAN BC MADAN BC MADAN	Road Road Covered under ward 9 Road Road Road
7	WARD	13. Gatba 14. Matupi 15. Pau 2 8 1.Budad 2.Hapurpi 3.Haven 4.Mebat	NEW NEW 4,350 633 268 860 1,086 695 0	Baitabag HC Baitabag HC Baitabag HC Alexishafen HC Alexishafen HC Alexishafen HC Alexishafen HC Alexishafen HC Alexishafen HC	380 1,280 843 4,001 811 761 802 513 150	250 150 690 148 150 122 74 27	612 400 1,963 398 373 393	25.10.17 25.10.17 02.11.17 03.11.17 03.11.17 03.11.17 03.11.17	1 1 9 1 1 1 1	1 1 9 1 1 1 1	0 0 0 0	24 57 7 6 33 0 0	FM,NBC BC MADAN BC MADAN BC MADAN BC MADAN BC MADAN	Road Road Covered under ward 9 Road Road
7	WARD	13. Gatba 14. Matupi 15. Pau 2 8 1.Budad 2.Hapurpi 3.Haven 4.Mebat 5.Bagawa 6.Hibirdiuk	NEW NEW 4,350 633 268 860 1,086 695 0 0 293	Baitabag HC Baitabag HC Baitabag HC Alexishafen HC Alexishafen HC Alexishafen HC Alexishafen HC Alexishafen HC	380 1,280 843 4,001 811 761 802 513 150 139	250 150 690 148 150 122 74	612 400 1,963 398 373 393 252 74	25.10.17 25.10.17 02.11.17 03.11.17 03.11.17	1 9 1 1 1 1 1 1	1 9 1 1 1 1 1 1 1	0 0 0 0 0 0 0	24 57 7 6 33 0 0 8	FM,NBC BC MADAN BC MADAN BC MADAN BC MADAN	Road Road Covered under ward 9 Road Road Road Road
7	WARD	13. Gatba 14. Matupi 15. Pau 2 8 1.Budad 2.Hapurpi 3.Haven 4.Mebat 5.Bagawa 6.Hibirdiuk 7.Motanau	NEW NEW 4,350 633 268 860 1,086 695 0 293 288	Baitabag HC Baitabag HC Baitabag HC Alexishafen HC Alexishafen HC Alexishafen HC Alexishafen HC Alexishafen HC Alexishafen HC Alexishafen HC	380 1,280 843 4,001 811 761 802 513 150 139 133	250 150 690 148 150 122 74 27 31	612 400 1,963 398 373 393 252 74 68	25.10.17 25.10.17 02.11.17 03.11.17 03.11.17 03.11.17 03.11.17 05.11.17	1 9 1 1 1 1 1 1 1 1	1 9 1 1 1 1 1 1 1 1	0 0 0 0 0 0 0 0 0	24 57 7 6 33 0 0 8 0	FM,NBC BC MADAN BC MADAN BC MADAN BC MADAN BC MADAN BC MADAN	Road Road Covered under ward 9 Road Road Road Road Road Road
7	WARD	13. Gatba 14. Matupi 15. Pau 2 8 1.Budad 2.Hapurpi 3.Haven 4.Mebat 5.Bagawa 6.Hibirdiuk 7.Motanau 8.Street Fidelis Clige	NEW NEW 4,350 633 268 860 1,086 695 0 293 288	Baitabag HC Baitabag HC Baitabag HC Alexishafen HC Alexishafen HC Alexishafen HC Alexishafen HC Alexishafen HC Alexishafen HC Alexishafen HC	380 1,280 843 4,001 811 761 802 513 150 139 133 289	250 150 690 148 150 122 74 27 31 8	612 400 1,963 398 373 393 252 74 68 65	25.10.17 25.10.17 02.11.17 03.11.17 03.11.17 03.11.17 03.11.17 05.11.17 03.11.17	1 9 1 1 1 1 1 1 1 1 1	1 9 1 1 1 1 1 1 1 1 1 1	0 0 0 0 0 0 0 0 0 0	24 57 7 6 33 0 0 8 0	FM,NBC BC MADAN BC MADAN BC MADAN BC MADAN BC MADAN BC MADAN BC MADAN	Road Road Covered under ward 9 Road Road Road Road Road Road Road
	WARD	13. Gatba 14. Matupi 15. Pau 2 15. Pau 2 18. 1.Budad 2.Hapurpi 3.Haven 4.Mebat 5.Bagawa 6.Hibirdiuk 7.Motanau 8.Street Fidelis Clige Narai Maren	NEW NEW 4,350 633 268 860 1,086 695 0 0 293 288 227	Baitabag HC Baitabag HC Baitabag HC Alexishafen HC Alexishafen HC Alexishafen HC Alexishafen HC Alexishafen HC Alexishafen HC Alexishafen HC Alexishafen HC	380 1,280 843 4,001 811 761 802 513 150 139 133 289	250 150 690 148 150 122 74 27 31 8 46	612 400 1,963 398 373 393 252 74 68 65 142	25.10.17 25.10.17 02.11.17 03.11.17 03.11.17 03.11.17 03.11.17 03.11.17 03.11.17	1 9 1 1 1 1 1 1 1 1 1 1	1 9 1 1 1 1 1 1 1 1 1 1 1	0 0 0 0 0 0 0 0 0 0 0 0	24 57 7 6 333 0 0 8 0 1	FM,NBC BC MADAN BC MADAN BC MADAN BC MADAN BC MADAN BC MADAN BC MADAN	Road Road Covered under ward 9 Road Road Road Road Road Road Road Road
		13. Gatba 14. Matupi 15. Pau 2 15. Pau 2 18. 1.Budad 2.Hapurpi 3.Haven 4.Mebat 5.Bagawa 6.Hibirdiuk 7.Motanau 8.Street Fidelis Clige Narai Maren	NEW NEW 4,350 633 268 860 1,086 695 0 0 293 293 2288 2277 NEW	Baitabag HC Baitabag HC Baitabag HC Alexishafen HC Alexishafen HC Alexishafen HC Alexishafen HC Alexishafen HC Alexishafen HC Alexishafen HC Alexishafen HC	380 1,280 843 4,001 811 761 802 513 150 139 133 289 403 1,301	250 150 690 148 150 122 74 27 31 8 8 46 84	612 400 1,963 393 373 393 252 74 68 65 142 198	25.10.17 25.10.17 02.11.17 03.11.17 03.11.17 03.11.17 03.11.17 03.11.17 03.11.17	1 9 1 1 1 1 1 1 1 1 1 1 1 1 1	1 9 1 1 1 1 1 1 1 1 1 1	0 0 0 0 0 0 0 0 0 0 0 0 0	24 57 7 6 33 0 0 8 0 8 0 1 2	FM,NBC BC MADAN BC MADAN BC MADAN BC MADAN BC MADAN BC MADAN BC MADAN	Road Road Covered under ward 9 Road Road Road Road Road Road Road Road
		13. Gatba 14. Matupi 15. Pau 2 15. Pau 2 18. 1.Budad 2.Hapurpi 3.Haven 4.Mebat 5.Bagawa 6.Hibirdiuk 7.Motanau 8.Street Fidelis Clige Narai Maren 9	NEW NEW NEW 4,350 633 268 860 1,086 695 0 0 293 288 2027 NEW 1,577 277	Baitabag HC Baitabag HC Baitabag HC Alexishafen HC Alexishafen HC Alexishafen HC Alexishafen HC Alexishafen HC Alexishafen HC Alexishafen HC Alexishafen HC Alexishafen HC	380 1,280 843 4,001 811 761 802 513 150 133 150 133 289 403 1,301 242	250 150 690 148 150 122 74 27 31 8 8 46 84 46 84 250	612 400 1,963 398 373 393 252 74 68 65 142 198 621	25.10.17 25.10.17 02.11.17 03.11.17 03.11.17 03.11.17 03.11.17 03.11.17 03.11.17 03.11.17	1 1 9 1 1 1 1 1 1 1 1 1 1 1 4	1 9 1 1 1 1 1 1 1 1 1 4	0 0 0 0 0 0 0 0 0 0 0 0 0 0 0	24 57 7 6 333 0 0 8 8 0 1 2 58	FM,NBC BC MADAN BC MADAN BC MADAN BC MADAN BC MADAN BC MADAN BC MADAN BC MADAN	Road Road Covered under ward 9 Road Road Road Road Road Road Road Road
		13. Gatba 14. Matupi 15. Pau 2 15. Pau 2 18. 1.Budad 2.Hapurpi 3.Haven 4.Mebat 5.Bagawa 6.Hibirdiuk 7.Motanau 8.Street Fidelis Clige Narai Maren 9 1.Gegeri	NEW NEW NEW 4,350 633 268 860 1,086 695 0 0 293 288 2277 NEW 1,577 2777	Baitabag HC Baitabag HC Baitabag HC Alexishafen HC	380 1,280 843 4,001 811 761 802 513 150 139 133 289 403 1,301 242	250 150 690 148 150 122 74 27 31 8 8 46 84 46 84 250	612 400 1,963 398 373 393 252 74 68 65 142 198 621	25.10.17 25.10.17 02.11.17 03.11.17 03.11.17 03.11.17 03.11.17 03.11.17 03.11.17 03.11.17	1 1 9 1 1 1 1 1 1 1 1 1 1 1 4	1 9 1 1 1 1 1 1 1 1 1 4	0 0 0 0 0 0 0 0 0 0 0 0 0 0 0	24 57 7 6 333 0 0 8 8 0 1 2 58	FM,NBC BC MADAN BC MADAN BC MADAN BC MADAN BC MADAN BC MADAN BC MADAN BC MADAN	Road Road Covered under ward 9 Road Road Road Road Road Road Road Road

			Estimated 2017 Data Based On 2014 Data	Health Centre	Population Surveyed	House Holds Surveyed	Nets Issued	Date Of Distribution	Digicel	Bmobile	Citifon	Houses With Radios	Radio Networks	Comment
LLG	WARD	VILLAGE	Lotribula											
		5.Wangar	218	Alexishafen HC										Included Under Hupurpi
		6.Belan		Alexishafen HC		50	126	04.11.17	1	1	0		BC MADAN	Trek
		Hapurpi	NEW	Alexishafen HC	241	50	109	04.11.17	1	1	0		BC MADAN	Trek
9	WARD	1.Mabenob	6,167	Alexishafen HC	6,740 672	1,300 150	3,285 329	02.11.17	10	10 1	0	217 26	BC MADAN	Road
		2.Sek		Alexishafen HC	351	50	171	02.11.17	1	1	0	20	BC MADAN	Road
		3.Dapu	626	Alexishafen HC	758	150	371	02.11.17	1	1	0		BC MADAN	Road
		4.Alexishafen Cath.Miss	504	Alexishafen HC	336	50	165	02.11.17	1	1	0	23	BC MADAN	Road
		5.Susu Banis	670	Alexishafen HC	731	118	358	02.11.17	1	1	0	0	BC MADAN	Road
		6.Vidar	582	Alexishafen HC	1044	193	511	02.11.17	1	1	0	49	BC MADAN	Road
		7.Danip	241	Alexishafen HC	470	94	217	02.11.17	1	1	0	11	BC MADAN	Road
		8.Kananam	1,622	Alexishafen HC	1283	323	631	02.11.17	1	1	0	69	BC MADAN	Road
		9.Tagog Community	231	Alexishafen HC		400	070	00 44 47	4		0			Abandoned due toTribal Fight Road
		10.Biges 11.Iduan Island	390	Alexishafen HC Alexishafen HC	528	100 72	278 254	02.11.17 07.11.17	1	1	0	0	BC MADAN BC MADAN	Boat
10	WARD		304		933	141	450	07.11.17	0	0	0	2		Doat
10	W/ WO	1.Bagupi		Alexishafen HC						-	-	_		Non Existant
		2.Itapi		Alexishafen HC		39	124	07.11.17	0	0	0	2	BC MADAN	1 Day Trek
		3.Nake	176	Utu HC	369	54	177	09.10.17	0	0				Covered Under Utu HC
		4.Saruga	63	Utu HC	311	48	149	10.10.17	0	0				Covered Under Utu HC
11	WARD		574		906	183	448		6	6	0	128		
		1.Abar		Alexishafen HC		12	27	06.11.17	1	1	0	10	BC MADAN	Trek
		2.Aluak		Alexishafen HC	272	50	135	06.11.17	1	1	0		BC MADAN	Road
	<u> </u>	3.Garigut		Alexishafen HC Alexishafen HC	167 127	36 26	82 63	06.11.17	1	1	0		BC MADAN BC MADAN	Trek Trek
		4.Lapting Haimo	126 NEW	Alexishafen HC	262	26 50	63 129	06.11.17 06.11.17	1	1	0	20	BC MADAN BC MADAN	(New Village) Trek
		Gog	NEW	Alexishafen HC		<u> </u>	129	06.11.17	1	1	0	26	BC MADAN	(New Village) Trek
12	WARD	÷	1,623	lioxionaron ne	1,779	387	869		3	3	ů 0	176	50 11/12/	(
		1.Baiteta		Alexishafen HC	920	221	451	04.11.17	1	1	0	101	BC MADAN	Road
		2.Budip	283	Alexishafen HC	389	75	191	04.11.17	1	1	0	37	BC MADAN	Trek
		3.Hipondik	<mark>518</mark>	Alexishafen HC	470	91	227	04.10.17	1	1	0	38	BC MADAN	Trek
13	WARD		2,548		2,940	764	1,386		4	0	0	348		
		1.Balima	1,121	Yagaum HC	786	364	387	16.10.17	1	0	0	120	FM	Road
		2.Dogia	836	Yagaum HC	836	151	375	16.10.17	1	0	0	124	FM	Road
		3.Maraga	452	Yagaum HC	501	100	239	16.10.17	1	0	0	11	FM	Road
14	WARD	4.Kusubur	140 3,772	Yagaum HC	817 3,415	149 767	385 1,678	16.10.17	1 9	0 4	0	93 421	FM	Road
14	WARD	1.Aiha	895	Yagaum HC	588	206	292	15.10.17	1	4 0	0	77	adio Madar	Road
		2.Aiyap	656	Yagaum HC	284	72	181	14.10.17	1	1	0	48	adio Madar	Road
		3.Medo	325	Yagaum HC	372	93	191	14.10.17	1	0	0	52	adio Madar	Road
		4.Haiya	231	Yagaum HC	349	77	163	14.10.17	1	1	0	73	adio Madar	Road
		5.Mirhanak	156	Yagaum HC	280	50	133	15.10.17	1	0	0	38	adio Madar	Road
		6.Salugu	501	Yagaum HC	711	141	338	14.10.17	1	0	0	97	adio Madar	Road
		7.Hilolo	354	Yagaum HC	351	50	165	14.10.17	1	0	0	9	adio Madar	Road
		8.Hilu	54	Yagaum HC	205	34	95	15.10.17	1	1	0	1	adio Madar	Road
45	WARD	9.Malac	599 4,645	Yagaum HC	275 5,430	44 824	120 2,525	14.10.17	1 5	1 2	0	26 313	adio Madar	Road
15	WARD	1.Aguru	4,645	Yagaum HC	1,085	190	516	15.10.17	1	1	0	127	adio Madar	Road
		2.Banup	1,348	÷	2,122	294	1,020	15.10.17	1	0	0	69	adio Madar	Road
		3.Ohuru	1,335	Yagaum HC	1,269	227	586	15.10.17	1	0	0	49	adio Madar	Road
		4.Sein	476	Yagaum HC	712	84	290	15.10.17	1	1	0	61	adio Madar	Road
		5.Yagaum Hospital	262	Yagaum HC	242	29	113	15.10.17	1	0	0	7	adio Madar	Road
16	WARD	17	6,333		5,266	952	2,612		9	8	0	355		
		1.Bahor	329	Yagaum HC	408	70	168	14.10.17	1	1	0	6	FM	Road
		2.Bilbil	1,374		1,231	214	598	14.10.17	1	1	0	21	adio Madar	Road
		3.Hudini	700	Yagaum HC	720	140	345	15.10.17	1	1	0	91	adio Madar	Road
		4.Ord	472	Yagaum HC	312	52	158	45 40	1	1	0	40	adio Madar	Road
		5.So 6 Umuin	345	Ŭ	314 869	41	144 550	15.10.17	1	0	0	16 55	adio Madar adio Madar	Road Road
		6.Umuin 7.Waguk	1,100 859	Yagaum HC Yagaum HC	286	205 51	550 127	18.10.17 14.10.17	1	1	0	55 47	adio Madar adio Madar	
		8.Mahaban	831	Yagaum HC	884	135	409	17.10.17	1	1	0	35	adio Madar	Road
		9.Sahgala	322	Yagaum HC	242	44	113	14.10.17	1	1	0	44	FM	Road
17	WARD	*	3,136		3,433	605	1,606		6	4	0	332		
		1.Hilu	0	Yagaum HC	197	50	100	17.10.17	1	1	0	8	adio Madar	Road
		2.Kesup	1,844	Yagaum HC	1,423	219	637	14.10.17	1	1	0	55	adio Madar	Road
		3.Yelso	680	Yagaum HC	1,033	195	494	14.10.17	1	0	0	152	adio Madar	Road
		4.Danben Station	612	0	348	55	169	14.10.17	1	1	0	31	FM	Road
		5.Pindiu	0	Yagaum HC	000									Covred by OA
		6.Huben	NEW	Yagaum HC	298	50	133	14.10.17	1	1	0	50	adio Madar	Road
10		7. Wafen	NEW 5 129	Yagaum HC	134	36	73	14.10.17	1 7	0	0	36	adio Madar	Road
18	WARD		5,129	Vagaum LIC	4,183 250	734	1,977	1/ 10 17		0	0	430 21	adio Mada	Pood
		1.Amele 2.Moilsehu	255 665		250 810	55 113	119 376	14.10.17 16.10.17	1	0	0	31 59	adio Madar adio Madar	Road Road
		3.Ohu	1,357	Yagaum HC Yagaum HC	1,252	219	607	15.10.17	1	0	0	59 174	adio Madar adio Madar	Road
		0.010	1,557		774	183	366	14.10.17	1	0	0	70	adio Madar	Road
		4 Omuru	049	Yanaum UC		103	000	17.10.17		U	U	10	auro maudi	Noau
		4.Omuru 5.Sah	948			50	183	14 10 17	1	0	0	50	adio Madar	Road
		5.Sah	220	Yagaum HC	422	50	183	14.10.17	1	0	0	50	adio Madar	Road Included under moilsehu
				Yagaum HC Yagaum HC		50 83	183 241	14.10.17	1	0	0	50 17	adio Madar adio Madar	
		5.Sah 6.Suah	220 584	Yagaum HC Yagaum HC Yagaum HC	422									Included under moilsehu

LLG	WAR	DVILLAGE	Estimated 2017 Data Based On 2014 Data	Health Centre	Surveyed	House Holds Surveyed	Nets Issued	Date Of Distribution		Bmobile		Houses With Radios	Radio Networks	Comment
	_	1.Bau	887	Ŭ	612	129	288	16.10.17	1	0	0	4	FM	Road
		2.Dalam	490	Yagaum HC	798	145	382	14.10.17	1	1	0	56	adio Madar	Road
		3.Guman	526	Yagaum HC	596	99	287	14.10.17	1	0	0	1	adio Madar	Road
		4.Dae	266	Yagaum HC	120	20	53	14.10.17	1	0	0	4	adio Madar	Road
		5.Bagu	499	Yagaum HC	375	62	173	16.10.17	1	0	0	7	adio Madar	Road
		6.Umun	1,086	Yagaum HC	935	179	444	14.10.17	1	0	0	6	adio Madar	Road
		7.Bau com.sch&voc.cntr	0	Yagaum HC										Included under Bau
		NEW Bufalo	488	Yagaum HC	473	100	236	14.10.17	1	0	0	27	adio Madar	Road
20	WAR	D 21	3,892	, ,	3,745	663	1,774		5	1	0	374		
		1.Bemahal	748		942	178	445	19.10.17	1	0	0	63	adio Madar	Road
	1	2.Bauk	529	Ŭ	456	94	216	18.10.17	1	0	0	45	adio Madar	Road
		3.Lagaha	286	Ŭ	331	50	147	18.10.17	1	0	0	45	adio Madar	Road
		4.Dolonu	535	Ŭ	418	98	195	16.10.17	0	0	0	50	FM	Road
		5.Efu	880	Ŭ	912	93	417	16.10.17	1	1	0	89	FM	Road
	-			Ŭ	686						-		FIVI	
	-	6.Fulumu	913	Ŭ	000	150	354	18.10.17	1	0	0	82		Road
		7.Bemahal com.sch	0	Yagaum HC						-	-			Included under Bemahal
21	WAR		1,677		1,518	285	712		8	0	0	0		
		1.Arar	181	Utu HC	154	27	71	16.10.17	1	0				Road
		2.Autabak	185	Utu HC	175	39	92	17.10.17	1	0				Road
		3.Bidimai	248	Utu HC	185	34	88	17.10.17	1	0				Road
		4.Gal 1	379	Utu HC	409	76	190	17.10.17	1	0				Road
	Γ	5.Gal 2	259	Utu HC	156	32	71	16.10.17	1	0				Road
	1	6.Matepi	222	Utu HC	215	35	97	17.10.17	1	0				Road
	1	7.Sanepi	203	Utu HC	175	30	81	16.10.17	1	0				Road
		8.Maneb	203		49	12	22	17.10.17	1	0				Road
~	14/10							17.10.17		-	•	•		RUdu
22	2 WAR		2,673		2,489	405	1,183	44.40.1=	4	0	0	0		
	1	1.Asikan	670	Utu HC	324	49	152	11.10.17	0	0				Road
		2.Guteb	231	Utu HC	173	26	82	08.10.17	0	0				Road
		3.Silopi	322	Utu HC	326	63	153	12.10.17	1	0				Road
		4.Utu	1,450	Utu HC	1081	175	509	08.10.17	1	0				Road
		5.Giroro		Utu HC	249	46	126	11.10.17	1	0				
		6.Maroro		Utu HC	336	46	161	13.10.17	1	0				
23		ANG URBAN	9,229	otario	7,914	1,396	4,005	10110111	11	11	0	56		
20				Madilan Llan			-	47 40 47			-	50	NDC	Pood
	+	1.Yomba no.2 VIIge	241		521	124	278	17.10.17	1	1	0		NBC	Road
		2.Yomba no.2&Dump	488		217	40	112	17.10.17	1	1	0	39	NBC	Road
	-	3.Jomba Is.Yabob VIIge	1,178		997	175	504	23-24.10.17	1	1	0		NBC	Road
	1	4.Wasilo Settlement	598	Modilon Hos	497	84	244	24.10.17	1	1	0		NBC	Road
		5.Balab VIIge	270	Modilon Hos	298	41	146	27.10.17	1	1	0		NBC	Road
_		6.Gusin	1,622	Modilon Hos	517	100	266	27-29.10.17	1	1	0		NBC	Road
		7.Sisiak VIIge	0	Sisiak HC					1	1	0		NBC	Under Ward#2 Furan
_		8.Kranket island	2,085	Modilon Hos	1972	396	1012	16-17.10.17	1	1	0		NBC	Boat
		9.Bilia Is./Mainland	1,559	Modilon Hos	1663	243	826	25.10.17	1	1	0			
	1												NBC	Road
	_	10 Kranket Is									0	17	NBC NBC	Road Boat
		10.Kranket Is 11 Rai Coast S/ment	545	Modilon Hos	666	93	337	18.10.17	1	1	0	17	NBC	Boat
		11.Rai Coast S/ment	545 0	Modilon Hos Modilon Hos	666 0	93 0	337 0	18.10.17	1 0	1 0	0	17	NBC NBC	Boat included under Kranget
			545 0 643	Modilon Hos Modilon Hos Modilon Hos	666	93	337		1	1		17	NBC	Boat
		11.Rai Coast S/ment 12.Pana/Ulifun Island	545 0 643 0	Modilon Hos Modilon Hos Modilon Hos	666 0 566	93 0 100	337 0 280	18.10.17	1 0 1	1 0 1	0		NBC NBC NBC	Boat included under Kranget
		11.Rai Coast S/ment 12.Pana/Ulifun Island URBAN	545 0 643 0 34,752	Modilon Hos Modilon Hos Modilon Hos	666 0 566 39,365	93 0 100 5,473	337 0 280 19,190	18.10.17	1 0 1 56	1 0 1 98	0 0 0	335	NBC NBC	Boat included under Kranget
		11.Rai Coast S/ment 12.Pana/Ulifun Island URBAN ANG URBAN	545 0 643 0 34,752 34,752	Modilon Hos Modilon Hos Modilon Hos	666 0 566 39,365 39,365	93 0 100 5,473 5,473	337 0 280 19,190 19,190	18.10.17 17-18.10.17	1 0 1 56 56	1 0 1 98 98	0 0 0 0	<mark>335</mark> 335	NBC NBC NBC 60	Boat included under Kranget Boat
		11.Rai Coast S/ment 12.Pana/Ulifun Island URBAN ANG URBAN 1.Aburon Road	545 0 643 0 34,752 34,752 36	Modilon Hos Modilon Hos Modilon Hos Modilon Hos2	666 0 566 39,365 39,365 301	93 0 100 5,473 5,473 50	337 0 280 19,190 19,190	18.10.17 17-18.10.17 26-27.10.17	1 0 1 56 56 1	1 0 1 98 98 1	0 0 0 0 0	335 335 50	NBC NBC NBC 60 NBC	Boat included under Kranget Boat Road
		11.Rai Coast S/ment 12.Pana/Ulifun Island URBAN ANG URBAN 1.Aburon Road 2.Yabob Road	545 00 643 0 0 34,752 34,752 36 92	Modilon Hos Modilon Hos Modilon Hos Modilon Hos2 Modilon Hos2	666 0 566 39,365 39,365 301 213	93 0 100 5,473 5,473 50 37	337 0 280 19,190 19,190 150 109	18.10.17 17-18.10.17 26-27.10.17 26-29.10.17	1 0 1 56 56	1 0 1 98 98 1 1	0 0 0 0 0 0	<mark>335</mark> 335	NBC NBC NBC 60 NBC NBC	Boat included under Kranget Boat Road Road
		11.Rai Coast S/ment 12.Pana/Ulifun Island URBAN ANG URBAN 1.Aburon Road	545 00 643 0 0 34,752 34,752 36 92	Modilon Hos Modilon Hos Modilon Hos Modilon Hos2	666 0 566 39,365 39,365 301	93 0 100 5,473 5,473 50	337 0 280 19,190 19,190	18.10.17 17-18.10.17 26-27.10.17	1 0 1 56 56 1	1 0 1 98 98 1	0 0 0 0 0	335 335 50	NBC NBC NBC 60 NBC	Boat included under Kranget Boat Road
		11.Rai Coast S/ment 12.Pana/Ulifun Island URBAN ANG URBAN 1.Aburon Road 2.Yabob Road	545 0 643 0 0 34,752 34,752 36 92 799	Modilon Hos Modilon Hos Modilon Hos Modilon Hos2 Modilon Hos2	666 0 566 39,365 39,365 301 213	93 0 100 5,473 5,473 50 37	337 0 280 19,190 19,190 150 109	18.10.17 17-18.10.17 26-27.10.17 26-29.10.17	1 0 1 56 56 1 1	1 0 1 98 98 1 1	0 0 0 0 0 0	335 335 50	NBC NBC NBC 60 NBC NBC	Boat included under Kranget Boat Road Road
		11.Rai Coast S/ment 12.Pana/Ulifun Island URBAN ANG URBAN 1.Aburon Road 2.Yabob Road 3.Jant Compound	545 00 643 0 34,752 34,752 34,752 36 92 799 680	Modilon Hos Modilon Hos Modilon Hos Modilon Hos2 Modilon Hos2 Modilon Hos2	666 0 566 39,365 39,365 301 213 1586	93 0 100 5,473 5,473 50 37 208	337 0 280 19,190 19,190 150 109 773	18.10.17 17-18.10.17 26-27.10.17 26-29.10.17 25-27.10.17	1 0 1 56 56 1 1 1	1 0 1 98 98 1 1 1	0 0 0 0 0 0 0	335 335 50	NBC NBC NBC 60 NBC NBC NBC NBC	Boat included under Kranget Boat Road Road Road Road
		11.Rai Coast S/ment 12.Pana/Ulifun Island URBAN ANG URBAN 1.Aburon Road 2.Yabob Road 3.Jant Compound 4.Finch/Simbai Sttlmnt	545 00 643 0 34,752 34,752 34,752 36 92 799 680	Modilon Hos Modilon Hos Modilon Hos Modilon Hos2 Modilon Hos2 Modilon Hos2 Modilon Hos2 Modilon Hos2	666 0 566 39,365 39,365 301 213 1586	93 0 100 5,473 5,473 50 37 208	337 0 280 19,190 19,190 150 109 773	18.10.17 17-18.10.17 26-27.10.17 26-29.10.17 25-27.10.17	1 0 1 56 56 1 1 1	1 0 1 98 98 1 1 1	0 0 0 0 0 0 0	335 335 50	NBC NBC NBC 60 NBC NBC NBC NBC	Boat included under Kranget Boat Road Road Road Road Road
		11.Rai Coast S/ment 12.Pana/Ulifun Island URBAN ANG URBAN 1.Aburon Road 2.Yabob Road 3.Jant Compound 4.Finct/Simbai SttImnt 5.Bung PI Sec:105 6.Sung PI Sec:125/126	545 0 643 0 34,752 346 92 799 680 356 1,869	Modilon Hos Modilon Hos Modilon Hos Modilon Hos2 Modilon Hos2 Modilon Hos2 Modilon Hos2	666 0 566 39,365 39,365 301 213 1586	93 0 100 5,473 5,473 50 37 208 148	337 0 280 19,190 19,190 150 109 773	18.10.17 17-18.10.17 26-27.10.17 26-29.10.17 25-27.10.17 23-24.10.17	1 0 1 56 56 1 1 1	1 0 1 98 98 1 1 1	0 0 0 0 0 0 0	335 335 50	NBC NBC NBC 60 NBC NBC NBC NBC	Boat included under Kranget Boat Road Road Road Road Road Covered by Finch Simbai
		11.Rai Coast S/ment 12.Pana/Ulifun Island URBAN ANG URBAN 1.Aburon Road 2.Yabob Road 3.Jant Compound 4.Finct/Simbai SttImnt 5.Bung PI Sec:105 6.Sung PI Sec:125/126 7.Luan/Wadu Street	545 00 643 00 34,752 34,752 36 92 799 680 356 1,869 444	Modilon Hos Modilon Hos Modilon Hos2 Modilon Hos2 Modilon Hos2 Modilon Hos2 Modilon Hos2 Modilon Hos2	666 0 566 39,365 39,365 301 213 1586 1162 764	93 0 100 5,473 5,473 50 37 208 148 82	337 0 280 19,190 19,190 150 109 773 554 	18.10.17 17-18.10.17 26-27.10.17 26-29.10.17 25-27.10.17 23-24.10.17 26-27.10.17	1 0 1 56 1 1 1 1 1 1	1 0 1 98 98 1 1 1 1 1	0 0 0 0 0 0 0 0 0	335 335 50	NBC NBC 60 NBC NBC NBC NBC NBC NBC	Boat included under Kranget Boat Road Road Road Road Road Covered by Finch Simbai Covered by Jant Compund Road
		11.Rai Coast S/ment 12.Pana/Ulifun Island URBAN ANG URBAN 1.Aburon Road 2.Yabob Road 3.Jant Compound 4.Finch/Simbai SttImnt 5.Bung PI Sec:105 6.Sung PI Sec:125/126 7.Luan/Wadu Street 8.Gaudidi Rd S:113/114	545 0 643 0 34,752 34,752 36 92 799 680 356 1,869 444 1,354	Modilon Hos Modilon Hos Modilon Hos2 Modilon Hos2 Modilon Hos2 Modilon Hos2 Modilon Hos2 Modilon Hos2 Modilon Hos2	666 0 566 39,365 301 213 1586 1162 764 1726	93 0 100 5,473 5,473 50 37 208 148 148 82 265	337 0 280 19,190 150 109 773 554 	18.10.17 17-18.10.17 26-27.10.17 25-27.10.17 23-24.10.17 26-27.10.17 26-27.10.17 27.29.10.17	1 0 1 56 1 1 1 1 1 1 1	1 0 1 98 98 1 1 1 1 1 1	0 0 0 0 0 0 0 0 0 0 0	335 335 50	NBC NBC ONBC NBC NBC NBC NBC NBC NBC NBC	Boat included under Kranget Boat Road Road Road Road Covered by Finch Simbai Covered by Jant Compund Road Road
		11.Rai Coast S/ment 12.Pana/Ulifun Island URBAN ANG URBAN 1.Aburon Road 2.Yabob Road 3.Jant Compound 4.Finch/Simbai Sttlmnt 5.Bung PI Sec:105 6.Sung PI Sec:125/126 7.Luan/Wadu Street 8.Gaudidi Rd S:113/114 9.Honpain Cres	545 0 643 0 34,752 34,752 36 92 799 680 356 1,869 444 1,354	Modilon Hos Modilon Hos Modilon Hos Modilon Hos2 Modilon Hos2 Modilon Hos2 Modilon Hos2 Modilon Hos2 Modilon Hos2 Modilon Hos2 Modilon Hos2	666 0 566 39,365 39,365 301 213 1586 1162 764 1726 388	93 0 100 5,473 50 37 208 148 82 265 50	337 0 280 19,190 150 109 773 554 554 361 807 191	18.10.17 17-18.10.17 26-27.10.17 25-27.10.17 23-24.10.17 26-29.10.17 26-27.10.17 27.29.10.17 25-27.10.17	1 0 1 56 56 1 1 1 1 1 1 1 1 1	1 0 1 98 98 1 1 1 1 1 1 1 1 1	0 0 0 0 0 0 0 0 0 0 0 0 0 0 0 0	335 335 50	NBC NBC NBC NBC NBC NBC NBC NBC NBC NBC	Boat included under Kranget Boat Road Road Road Road Covered by Finch Simbai Covered by Jant Compund Road Road Road Road
		11.Rai Coast S/ment 12.Pana/Ulifun Island URBAN ANG URBAN 1.Aburon Road 2.Yabob Road 3.Jant Compound 4.Finch/Simbai SttImnt 5.Bung PI Sec:105 6.Sung PI Sec:125/126 7.Luan/Wadu Street 8.Gaudidi Rd S:113/114 9.Honpain Cres 10.Modilon Rd	545 0 643 0 34,752 34,752 36 92 799 680 356 1,869 444 1,354 603 555	Modilon Hos Modilon Hos Modilon Hos2 Modilon Hos2 Modilon Hos2 Modilon Hos2 Modilon Hos2 Modilon Hos2 Modilon Hos2 Modilon Hos2 Modilon Hos2 Modilon Hos2	666 0 566 39,365 39,365 301 213 1586 1162 764 1726 388 302	93 0 100 5,473 50 37 208 148 82 265 50 50	337 0 280 19,190 150 109 773 554 361 807 191 147	18.10.17 17-18.10.17 26-27.10.17 25-27.10.17 23-24.10.17 27.29.10.17 27.29.10.17 25-27.10.17 23-24.10.17	1 0 1 56 1 1 1 1 1 1 1 1 1 1	1 0 1 98 98 1 1 1 1 1 1 1 1 1 1	0 0 0 0 0 0 0 0 0 0 0 0 0 0 0 0 0	335 335 50	NBC NBC NBC NBC NBC NBC NBC NBC NBC NBC	Boat included under Kranget Boat Road Road Road Covered by Finch Simbai Covered by Jant Compund Road Road Road Road Road Road Road
		11.Rai Coast S/ment 12.Pana/Ulifun Island URBAN ANG URBAN 1.Aburon Road 2.Yabob Road 3.Jant Compound 4.Finch/Simbai SttImnt 5.Bung PI Sec:105 6.Sung PI Sec:125/126 7.Luan/Wadu Street 8.Gaudidi Rd S:113/114 9.Honpain Cres 10.Modilon Rd 11.Kibilak Cress	545 0 643 0 34,752 36 92 799 680 356 1,869 444 1,354 603 555 985	Modilon Hos Modilon Hos Modilon Hos2 Modilon Hos2	6666 0 566 39,365 39,365 301 213 1586 1162 764 1726 388 302 406	93 0 100 5,473 50 37 208 148 48 265 50 50 50 50	337 0 280 19,190 150 109 773 554 361 807 191 147 203	18.10.17 17-18.10.17 26-27.10.17 26-29.10.17 25-27.10.17 23-24.10.17 27.29.10.17 25-27.10.17 25-27.10.17 23-24.10.17 23-24.10.17	1 0 1 56 1 1 1 1 1 1 1 1 1 1 1 1	1 0 1 98 98 1 1 1 1 1 1 1 1 1 1 1	0 0 0 0 0 0 0 0 0 0 0 0 0 0 0 0 0 0	335 335 50	NBC NBC NBC NBC NBC NBC NBC NBC NBC NBC	Boat included under Kranget Boat Road Road Road Road Covered by Finch Simbai Covered by Jant Compund Road Road Road Road Road Road Road
		11.Rai Coast S/ment 12.Pana/Ulifun Island URBAN ANG URBAN 1.Aburon Road 2.Yabob Road 3.Jant Compound 4.Finch/Simbai SttImnt 5.Bung PI Sec:105 6.Sung PI Sec:105 6.Sung PI Sec:125/126 7.Luan/Wadu Street 8.Gaudidi Rd S:113/114 9.Honpain Cres 10.Modilon Rd 11.Kibilak Cress 12.Kuperu Rd	545 0 643 0 34,752 36 92 799 680 356 1,869 444 1,354 603 555 985 230	Modilon Hos Modilon Hos Modilon Hos Modilon Hos2 Modilon Hos2	6666 0 566 39,365 39,365 301 213 1586 1162 764 1726 388 302 406 271	93 0 100 5,473 50 37 208 148 208 148 82 265 50 50 50 50 50 36	337 0 280 19,190 150 109 773 554 361 807 191 147 203 139	18.10.17 17-18.10.17 26-27.10.17 25-27.10.17 23-24.10.17 27.29.10.17 27.29.10.17 25-27.10.17 23-24.10.17 23-24.10.17 23-24.10.17 20-21.10.17	1 0 1 56 1 1 1 1 1 1 1 1 1 1 1 1	1 0 1 98 98 1 1 1 1 1 1 1 1 1 1	0 0 0 0 0 0 0 0 0 0 0 0 0 0 0 0 0 0 0	335 335 50	NBC NBC NBC NBC NBC NBC NBC NBC NBC NBC	Boat included under Kranget Boat Road Road Road Road Covered by Finch Simbai Covered by Jant Compund Road
		11.Rai Coast S/ment 12.Pana/Ulifun Island URBAN ANG URBAN 1.Aburon Road 2.Yabob Road 3.Jant Compound 4.Finch/Simbai SttImnt 5.Bung PI Sec:105 6.Sung PI Sec:125/126 7.Luan/Wadu Street 8.Gaudidi Rd S:113/114 9.Honpain Cres 10.Modilon Rd 11.Kibilak Cress	545 0 643 0 34,752 36 92 799 680 356 1,869 444 1,354 603 555 985 230	Modilon Hos Modilon Hos Modilon Hos2 Modilon Hos2	6666 0 566 39,365 39,365 301 213 1586 1162 764 1726 388 302 406	93 0 100 5,473 50 37 208 148 48 265 50 50 50 50	337 0 280 19,190 150 109 773 554 361 807 191 147 203	18.10.17 17-18.10.17 26-27.10.17 26-29.10.17 25-27.10.17 23-24.10.17 27.29.10.17 25-27.10.17 25-27.10.17 23-24.10.17 23-24.10.17	1 0 1 56 1 1 1 1 1 1 1 1 1 1 1 1	1 0 1 98 98 1 1 1 1 1 1 1 1 1 1 1	0 0 0 0 0 0 0 0 0 0 0 0 0 0 0 0 0 0	335 335 50	NBC NBC NBC NBC NBC NBC NBC NBC NBC NBC	Boat included under Kranget Boat Road Road Road Road Covered by Finch Simbai Covered by Jant Compund Road Road Road Road Road Road Road
		11.Rai Coast S/ment 12.Pana/Ulifun Island URBAN ANG URBAN 1.Aburon Road 2.Yabob Road 3.Jant Compound 4.Finch/Simbai SttImnt 5.Bung PI Sec:105 6.Sung PI Sec:105 6.Sung PI Sec:125/126 7.Luan/Wadu Street 8.Gaudidi Rd S:113/114 9.Honpain Cres 10.Modilon Rd 11.Kibilak Cress 12.Kuperu Rd	545 0 643 0 34,752 34,752 36 92 799 680 356 1,869 444 1,354 603 555 985 230	Modilon Hos Modilon Hos Modilon Hos Modilon Hos2 Modilon Hos2	6666 0 566 39,365 39,365 301 213 1586 1162 764 1726 388 302 406 271	93 0 100 5,473 50 37 208 148 208 148 82 265 50 50 50 50 50 36	337 0 280 19,190 150 109 773 554 361 807 191 147 203 139	18.10.17 17-18.10.17 26-27.10.17 25-27.10.17 23-24.10.17 27.29.10.17 27.29.10.17 25-27.10.17 23-24.10.17 23-24.10.17 23-24.10.17 20-21.10.17	1 0 1 56 1 1 1 1 1 1 1 1 1 1 1 1 1 1 1	1 0 1 98 98 1 1 1 1 1 1 1 1 1 1 1 1	0 0 0 0 0 0 0 0 0 0 0 0 0 0 0 0 0 0 0	335 335 50	NBC NBC NBC NBC NBC NBC NBC NBC NBC NBC	Boat included under Kranget Boat Road Road Road Road Covered by Finch Simbai Covered by Jant Compund Road
		11.Rai Coast S/ment 12.Pana/Ulifun Island URBAN ANG URBAN 1.Aburon Road 2.Yabob Road 3.Jant Compound 4.Finch/Simbai SttImnt 5.Bung PI Sec:105 6.Sung PI Sec:125/126 7.Luan/Wadu Street 8.Gaudidi Rd S:113/114 9.Honpain Cres 10.Modilon Rd 11.Kibilak Cress 12.Kuperu Rd 13.Taled St	545 0 643 0 34,752 36 92 799 680 356 1,869 444 1,354 603 555 985 230 264 1,067	Modilon Hos Modilon Hos Modilon Hos Modilon Hos2 Modilon Hos2	6666 0 566 39,365 39,365 301 213 1586 1162 764 1726 388 302 406 271 413	93 0 100 5,473 50 37 208 148 148 82 265 50 50 50 50 36 50	337 0 280 19,190 150 109 773 554 361 807 191 147 203 139 182	18.10.17 17-18.10.17 26-27.10.17 25-27.10.17 23-24.10.17 23-24.10.17 25-27.10.17 25-27.10.17 23-24.10.17 23-24.10.17 23-24.10.17 21-23.10.17	1 0 1 56 1 1 1 1 1 1 1 1 1 1 1 1 1 1 1	1 0 1 98 98 1 1 1 1 1 1 1 1 1 1 1 1 1 1	0 0 0 0 0 0 0 0 0 0 0 0 0 0 0 0 0 0 0	335 335 50	NBC NBC NBC NBC NBC NBC NBC NBC NBC NBC	Boat included under Kranget Boat Road Road Road Road Covered by Finch Simbai Covered by Jant Compund Road Road Road Road Books missing Road Road Road
		11.Rai Coast S/ment 12.Pana/Ulifun Island URBAN ANG URBAN 1.Aburon Road 2.Yabob Road 3.Jant Compound 4.Finch/Simbai SttImnt 5.Bung PI Sec:105 6.Sung PI Sec:125/126 7.Luan/Wadu Street 8.Gaudidi Rd S:113/114 9.Honpain Cress 10.Modilon Rd 11.Kibilak Cress 12.Kuperu Rd 13.Taled St 14.Bundi SttImnt	545 0 643 0 34,752 36 92 799 680 356 1,869 444 1,354 603 555 985 230 264 1,067	Modilon Hos Modilon Hos Modilon Hos2 Modilon Hos2	6666 0 566 39,365 39,365 301 213 1586 1162 764 1726 388 302 406 271 413 814	93 0 100 5,473 50 37 208 148 82 265 50 50 50 50 50 36 50 141	337 0 280 19,190 150 109 773 554 361 807 191 147 203 139 182 412	18.10.17 17-18.10.17 17-18.10.17 26-29.10.17 25-27.10.17 23-24.10.17 27.29.10.17 25-27.10.17 23-24.10.17 23-24.10.17 20-21.10.17 21-23.10.17 24-25.10.17	1 0 1 56 1 1 1 1 1 1 1 1 1 1 1 1 1 1 1 1 1	1 0 1 98 98 1 1 1 1 1 1 1 1 1 1 1 1 1 1 1 1	0 0 0 0 0 0 0 0 0 0 0 0 0 0 0 0 0 0 0	335 335 50	NBC NBC NBC NBC NBC NBC NBC NBC NBC NBC	Boat included under Kranget Boat Road Road Road Road Covered by Finch Simbai Covered by Jant Compund Road Road Road Road Books missing Road
		11.Rai Coast S/ment 12.Pana/Ulifun Island URBAN ANG URBAN 1.Aburon Road 2.Yabob Road 3.Jant Compound 4.Finct/Simbai SttImnt 5.Bung PI Sec:105 6.Sung PI Sec:125/126 7.Luan/Wadu Street 8.Gaudidi Rd S:113/114 9.Honpain Cres 10.Modilon Rd 11.Kibilak Cress 12.Kuperu Rd 13.Taled St 14.Bundi SttImnt 15.Sepik/Bogia SettI. 16.Madang/Sepik Sett.	545 0 643 0 34,752 34,752 34,752 36 92 799 680 356 1,869 1,869 444 1,354 603 555 9855 2300 264 1,067 3333	Modilon Hos Modilon Hos Modilon Hos2 Modilon Hos2	6666 0 566 39,365 39,365 301 213 1586 1162 764 1726 388 302 406 271 413 814 456	93 0 100 5,473 50 37 208 148 265 50 50 50 50 50 36 50 50 141 50	337 0 280 19,190 150 109 773 554 361 807 191 147 203 139 182 412 218	18.10.17 17-18.10.17 17-18.10.17 26-29.10.17 25-27.10.17 25-27.10.17 23-24.10.17 23-24.10.17 23-24.10.17 23-24.10.17 23-24.10.17 21-23.10.17 24-25.10.17 26.10.17	1 0 1 56 1 1 1 1 1 1 1 1 1 1 1 1 1 1 1 1 1	1 0 1 98 98 1 1 1 1 1 1 1 1 1 1 1 1 1 1 1 1	0 0 0 0 0 0 0 0 0 0 0 0 0 0 0 0 0 0 0	335 335 50	NBC NBC NBC NBC NBC NBC NBC NBC NBC NBC	Boat included under Kranget Boat Road Road Road Road Covered by Finch Simbai Covered by Jant Compund Road Road Road Road Books missing Road R
		11.Rai Coast S/ment 12.Pana/Ulifun Island URBAN ANG URBAN 1.Aburon Road 2.Yabob Road 3.Jant Compound 4.Finch/Simbai SttImnt 5.Bung PI Sec:105 6.Sung PI Sec:125/126 7.Luan/Wadu Street 8.Gaudidi Rd S:113/114 9.Honpain Cres 10.Modilon Rd 11.Kibilak Cress 12.Kuperu Rd 13.Taled St 14.Bundi SttImnt 15.Sepik/Bogia SettI. 16.Madang/Sepik Sett. 17.Biliau/Sepik Sett.	545 0 643 0 34,752 36 92 799 680 356 1,869 444 1,354 603 555 2300 264 1,067 333 0 1,066	Modilon Hos Modilon Hos Modilon Hos2 Modilon Hos2	6666 0 566 39,365 39,365 301 213 1586 1162 764 1726 388 302 406 271 413 814 456 1731	93 0 100 5,473 50 37 208 207 208 205 50 50 50 50 50 50 50 50 36 50 141 50	337 0 280 19,190 150 150 773 554 361 807 191 147 203 139 182 412 218	18.10.17 17-18.10.17 17-18.10.17 26-27.10.17 25-27.10.17 25-27.10.17 23-24.10.17 23-24.10.17 23-24.10.17 23-24.10.17 23-24.10.17 23-24.10.17 21-23.10.17 24-25.10.17 26.10.17 25-26.10.17	1 0 1 56 1 1 1 1 1 1 1 1 1 1 1 1 1 1 1 1 1	1 0 1 98 98 1 1 1 1 1 1 1 1 1 1 1 1 1 1 1 1	0 0 0 0 0 0 0 0 0 0 0 0 0 0 0 0 0 0 0	335 335 50	NBC NBC NBC NBC NBC NBC NBC NBC NBC NBC	Boat included under Kranget Boat Road Road Road Road Covered by Finch Simbai Covered by Jant Compund Road Road Road Books missing Road
		11.Rai Coast S/ment 12.Pana/Ulifun Island URBAN ANG URBAN 1.Aburon Road 2.Yabob Road 3.Jant Compound 4.Finch/Simbai StIlmnt 5.Bung PI Sec:105 6.Sung PI Sec:125/126 7.Luan/Wadu Street 8.Gaudidi Rd S:113/114 9.Honpain Cres 10.Modilon Rd 11.Kibilak Cress 12.Kuperu Rd 13.Taled St 14.Bundi StIlmnt 15.Sepik/Bogia Settl. 16.Madang/Sepik Sett. 17.Biliau/Sepik Sett. 18.Nicholai Machlay Dr	545 00 643 0 34,752 34,752 36 922 799 680 356 1,869 444 1,354 603 555 2300 264 1,067 333 00 1,066	Modilon Hos Modilon Hos Modilon Hos Modilon Hos2 Modilon Hos2	6666 0 566 39,365 301 213 1586 1162 764 1726 388 302 406 271 413 814 456 1731 455	93 0 100 5,473 50 37 208 148 148 82 265 50 50 50 50 50 50 50 366 50 141 50	337 0 280 19,190 150 150 773 554 361 807 191 147 203 139 182 412 218 867 201	18.10.17 17-18.10.17 17-18.10.17 26-27.10.17 25-27.10.17 25-27.10.17 23-24.10.17 26-29.10.17 25-27.10.17 25-27.10.17 23-24.10.17 20-21.10.17 21-23.10.17 24-25.10.17 25-26.10.17 25-26.10.17 21-22.10.17	1 0 1 56 1 1 1 1 1 1 1 1 1 1 1 1 1 1 1 1 1	1 0 1 98 98 1 1 1 1 1 1 1 1 1 1 1 1 1 1 1 1	0 0 0 0 0 0 0 0 0 0 0 0 0 0 0 0 0 0 0	335 335 50	NBC NBC NBC NBC NBC NBC NBC NBC NBC NBC	Boat included under Kranget Boat Boat Road Road Road Road Covered by Finch Simbai Covered by Jant Compund Road Road Road Books missing Road
		11.Rai Coast S/ment 12.Pana/Ulifun Island URBAN ANG URBAN 1.Aburon Road 2.Yabob Road 3.Jant Compound 4.Finch/Simbai Sttlmnt 5.Bung PI Sec:105 6.Sung PI Sec:125/126 7.Luan/Wadu Street 8.Gaudidi Rd S:113/114 9.Honpain Cres 10.Modilon Rd 11.Kibilak Cress 12.Kuperu Rd 13.Taled St 14.Bundi SttImnt 15.Sepik/Bogia Settl. 16.Madang/Sepik Sett. 17.Biliau/Sepik Sett. 18.Nicholai Machlay Dr 19.Bemlon St	545 00 643 0 34,752 34,752 36 92 799 680 356 1,869 444 1,354 603 555 230 264 1,067 333 00 1,066 333	Modilon Hos Modilon Hos Modilon Hos Modilon Hos2 Modilon Hos2	6666 0 566 39,365 301 213 1586 1162 764 1726 388 302 406 271 413 814 456 1731 455 377	93 0 100 5,473 50 37 208 148 82 265 50 50 50 50 36 50 36 50 36 50 308 50 50 50	337 0 280 19,190 150 150 773 554 361 807 191 147 203 139 182 412 218 867 201 181	18.10.17 17-18.10.17 17-18.10.17 26-27.10.17 25-27.10.17 25-27.10.17 25-27.10.17 25-27.10.17 25-27.10.17 25-27.10.17 25-27.10.17 21-23.10.17 21-23.10.17 25-26.10.17 25-26.10.17 21-22.10.17 21-23.10.17	1 0 1 56 1 1 1 1 1 1 1 1 1 1 1 1 1 1 1 1 1	1 0 1 98 98 1 1 1 1 1 1 1 1 1 1 1 1 1 1 1 1	0 0 0 0 0 0 0 0 0 0 0 0 0 0 0 0 0 0 0	335 335 50	NBC NBC NBC NBC NBC NBC NBC NBC NBC NBC	Boat included under Kranget Boat Road Road Road Road Covered by Finch Simbai Covered by Jant Compund Road Road Road Road Books missing Road
		11.Rai Coast S/ment 12.Pana/Ulifun Island URBAN ANG URBAN 1.Aburon Road 2.Yabob Road 3.Jant Compound 4.Finch/Simbai StItmnt 5.Bung PI Sec:105 6.Sung PI Sec:125/126 7.Luan/Wadu Street 8.Gaudidi Rd S:113/114 9.Honpain Cres 10.Modilon Rd 11.Kibilak Cress 12.Kuperu Rd 13.Taled St 14.Bundi StItmnt 15.Sepik/Bogia Settl. 16.Madang/Sepik Sett. 17.Biliau/Sepik Sett. 18.Nicholai Machlay Dr 19.Bemlon St 20.Madang Prov.Govt H/Q	545 0 643 0 34,752 36 92 799 680 1,869 444 1,354 603 555 985 230 264 1,067 333 0 1,066 303 300 405	Modilon Hos Modilon Hos Modilon Hos2 Modilon Hos2	6666 0 566 39,365 301 213 1586 1162 764 1726 388 302 406 271 413 814 456 1731 455 377 936	93 0 100 5,473 50 37 208 148 82 265 50 50 50 50 50 36 50 50 36 50 308 50 50 141	337 0 280 19,190 150 150 773 554 361 807 191 147 203 191 147 203 191 147 203 191 147 203 191 147 203 191 147 203 182 412 203 182 412 201 181 430	18.10.17 17-18.10.17 17-18.10.17 26-27.10.17 25-27.10.17 25-27.10.17 25-27.10.17 25-27.10.17 25-27.10.17 25-27.10.17 25-27.10.17 23-24.10.17 21-23.10.17 21-23.10.17 21-22.10.17 21-23.10.17 21-23.10.17	1 0 1 56 1 1 1 1 1 1 1 1 1 1 1 1 1 1 1 1 1	1 0 1 98 98 1 1 1 1 1 1 1 1 1 1 1 1 1 1 1 1	0 0 0 0 0 0 0 0 0 0 0 0 0 0 0 0 0 0 0	335 335 50	NBC NBC NBC NBC NBC NBC NBC NBC NBC NBC	Boat included under Kranget Boat Road Road Road Road Covered by Finch Simbai Covered by Jant Compund Road Road Road Road Books missing Road
		11.Rai Coast S/ment 12.Pana/Ulifun Island 12.Pana/Ulifun Island WBAN ANG URBAN 1.Aburon Road 2.Yabob Road 3.Jant Compound 4.Finch/Simbai StIlmnt 5.Bung PI Sec:105 6.Sung PI Sec:125/126 7.Luan/Wadu Street 8.Gaudidi Rd S:113/114 9.Honpain Cres 10.Modilon Rd 11.Kibilak Cress 12.Kuperu Rd 13.Taled St 14.Bundi StIlmnt 15.Sepik/Bogia Settl. 16.Madang/Sepik Sett. 17.Biliau/Sepik Sett. 18.Nicholai Machlay Dr 19.Bemlon St 20.Madang Prov.Govt H/Q 21.Ambusa St	545 0 643 0 34,752 36 92 799 680 356 1,869 444 1,354 603 555 985 230 264 1,067 333 0 1,006 303 300 405	Modilon Hos Modilon Hos Modilon Hos2 Modilon Hos2	6666 0 566 39,365 301 213 1586 1162 764 1726 388 302 406 271 413 814 456 1731 455 377 936 431	93 0 100 5,473 50 37 208 148 208 148 205 50 205 50 50 50 50 50 50 36 50 36 50 36 50 308 50 50 141 50 50 100	337 0 280 19,190 150 109 773 361 807 191 147 203 191 147 203 191 147 203 191 147 203 191 147 203 191 147 203 191 147 203 139 182 412 412 182 412 412 412 412 412 412 412 412 412 41	18.10.17 17-18.10.17 17-18.10.17 26-27.10.17 25-27.10.17 25-27.10.17 25-27.10.17 25-27.10.17 25-27.10.17 25-27.10.17 25-27.10.17 20-21.10.17 21-23.10.17 25-26.10.17 25-26.10.17 21-22.10.17 21-23.10.17 21-23.10.17 21-23.10.17	1 0 1 56 1 1 1 1 1 1 1 1 1 1 1 1 1 1 1 1 1	1 0 1 98 98 1 1 1 1 1 1 1 1 1 1 1 1 1 1 1 1	0 0 0 0 0 0 0 0 0 0 0 0 0 0 0 0 0 0 0	335 335 50	NBC NBC NBC NBC NBC NBC NBC NBC NBC NBC	Boat included under Kranget Boat Road Road Road Road Covered by Finch Simbai Covered by Jant Compund Road
		11.Rai Coast S/ment 12.Pana/Ulifun Island URBAN ANG URBAN 1.Aburon Road 2.Yabob Road 3.Jant Compound 4.Finch/Simbai StItmnt 5.Bung PI Sec:105 6.Sung PI Sec:125/126 7.Luan/Wadu Street 8.Gaudidi Rd S:113/114 9.Honpain Cres 10.Modilon Rd 11.Kibilak Cress 12.Kuperu Rd 13.Taled St 14.Bundi StItmnt 15.Sepik/Bogia Settl. 16.Madang/Sepik Sett. 17.Biliau/Sepik Sett. 18.Nicholai Machlay Dr 19.Bemlon St 20.Madang Prov.Govt H/Q	545 0 643 0 34,752 36 92 799 680 356 1,869 444 1,354 603 555 985 230 264 1,067 333 0 1,006 303 300 405	Modilon Hos Modilon Hos Modilon Hos2 Modilon Hos2	6666 0 566 39,365 301 213 1586 1162 764 1726 388 302 406 271 413 814 456 1731 455 377 936	93 0 100 5,473 50 37 208 148 82 265 50 50 50 50 50 36 50 50 36 50 308 50 50 141	337 0 280 19,190 150 150 773 554 361 807 191 147 203 191 147 203 191 147 203 191 147 203 191 147 203 191 147 203 182 412 203 182 412 201 181 430	18.10.17 17-18.10.17 17-18.10.17 26-27.10.17 25-27.10.17 25-27.10.17 25-27.10.17 25-27.10.17 25-27.10.17 25-27.10.17 25-27.10.17 23-24.10.17 21-23.10.17 21-23.10.17 21-22.10.17 21-23.10.17 21-23.10.17	1 0 1 56 1 1 1 1 1 1 1 1 1 1 1 1 1 1 1 1 1	1 0 1 98 98 1 1 1 1 1 1 1 1 1 1 1 1 1 1 1 1	0 0 0 0 0 0 0 0 0 0 0 0 0 0 0 0 0 0 0	335 335 50	NBC NBC NBC NBC NBC NBC NBC NBC NBC NBC	Boat included under Kranget Boat Road Road Road Road Covered by Finch Simbai Covered by Jant Compund Road Road Road Books missing Road
		11.Rai Coast S/ment 12.Pana/Ulifun Island 12.Pana/Ulifun Island WBAN ANG URBAN 1.Aburon Road 2.Yabob Road 3.Jant Compound 4.Finch/Simbai StIlmnt 5.Bung PI Sec:105 6.Sung PI Sec:125/126 7.Luan/Wadu Street 8.Gaudidi Rd S:113/114 9.Honpain Cres 10.Modilon Rd 11.Kibilak Cress 12.Kuperu Rd 13.Taled St 14.Bundi StIlmnt 15.Sepik/Bogia Settl. 16.Madang/Sepik Sett. 17.Biliau/Sepik Sett. 18.Nicholai Machlay Dr 19.Bemlon St 20.Madang Prov.Govt H/Q 21.Ambusa St	545 0 643 0 34,752 36 92 799 680 356 1,869 444 1,354 603 555 985 230 264 1,067 3333 00 1,0067 3033 300 259 259 259 00 1,006 3033 00 1,006 3033 00 1,006 3033 00 1,006 3033 300 00 1,006 3033 300 259 00	Modilon Hos Modilon Hos Modilon Hos2 Modilon Hos2	6666 0 566 39,365 301 213 1586 1162 764 1726 388 302 406 271 413 814 456 1731 455 377 936 431	93 0 100 5,473 50 37 208 148 208 148 205 50 205 50 50 50 50 50 50 36 50 36 50 36 50 308 50 50 141 50 50 100	337 0 280 19,190 150 109 773 361 807 191 147 203 191 147 203 191 147 203 191 147 203 191 147 203 191 147 203 191 147 203 139 182 412 412 182 412 412 412 412 412 412 412 412 412 41	18.10.17 17-18.10.17 17-18.10.17 26-27.10.17 25-27.10.17 25-27.10.17 25-27.10.17 25-27.10.17 25-27.10.17 25-27.10.17 25-27.10.17 20-21.10.17 21-23.10.17 25-26.10.17 21-22.10.17 21-23.10.17 21-23.10.17 21-23.10.17	1 0 1 56 1 1 1 1 1 1 1 1 1 1 1 1 1 1 1 1 1	1 0 1 98 98 1 1 1 1 1 1 1 1 1 1 1 1 1 1 1 1	0 0 0 0 0 0 0 0 0 0 0 0 0 0 0 0 0 0 0	335 335 50	NBC NBC NBC NBC NBC NBC NBC NBC NBC NBC	Boat included under Kranget Boat Road Road Road Road Covered by Finch Simbai Covered by Jant Compund Road
		11.Rai Coast S/ment 12.Pana/Ulifun Island 12.Pana/Ulifun Island WBAN ANG URBAN 1.Aburon Road 2.Yabob Road 3.Jant Compound 4.Finch/Simbai SttImnt 5.Bung PI Sec:105 6.Sung PI Sec:125/126 7.Luan/Wadu Street 8.Gaudidi Rd S:113/114 9.Honpain Cres 10.Modilon Rd 11.Kibilak Cress 12.Kuperu Rd 13.Taled St 14.Bundi SttImnt 15.Sepik/Bogia Settl. 16.Madang/Sepik Sett. 17.Biliau/Sepik Sett. 18.Nicholai Machlay Dr 19.Bernlon St 20.Madang Prov.Govt H/Q 21.Ambusa St 22.Modilon St S:12	545 0 643 0 34,752 34,752 34,752 34,752 34,752 34,752 34,752 34,752 34,752 34,752 34,752 92 799 680 3555 985 230 264 1,067 333 0 1,006 3033 300 405 259 0 1,058	Modilon Hos Modilon Hos Modilon Hos2 Modilon Hos2	6666 0 566 39,365 301 213 1586 1162 764 1726 388 302 406 271 413 814 456 1731 455 377 936 431	93 0 100 5,473 50 37 208 148 208 148 205 50 205 50 50 50 50 50 50 36 50 36 50 36 50 308 50 50 141 50 50 100	337 0 280 19,190 150 109 773 361 807 191 147 203 191 147 203 191 147 203 191 147 203 191 147 203 191 147 203 191 147 203 139 182 412 412 182 412 412 412 412 412 412 412 412 412 41	18.10.17 17-18.10.17 17-18.10.17 26-27.10.17 25-27.10.17 25-27.10.17 25-27.10.17 25-27.10.17 25-27.10.17 25-27.10.17 25-27.10.17 20-21.10.17 21-23.10.17 25-26.10.17 21-22.10.17 21-23.10.17 21-23.10.17 21-23.10.17	1 0 1 56 1 1 1 1 1 1 1 1 1 1 1 1 1 1 1 1 1	1 0 1 98 98 1 1 1 1 1 1 1 1 1 1 1 1 1 1 1 1	0 0 0 0 0 0 0 0 0 0 0 0 0 0 0 0 0 0 0	335 335 50	NBC NBC NBC NBC NBC NBC NBC NBC NBC NBC	Boat included under Kranget Boat Boat Road Road Road Road Road Covered by Finch Simbai Covered by Jant Compund Road Road Road Books missing Road R
		11.Rai Coast S/ment 12.Pana/Ulifun Island URBAN ANG URBAN 1.Aburon Road 2.Yabob Road 3.Jant Compound 4.Finct/Simbai SttImnt 5.Bung PI Sec:105 6.Sung PI Sec:125/126 7.Luan/Wadu Street 8.Gaudidi Rd S:113/114 9.Honpain Cres 10.Modilon Rd 11.Kibilak Cress 12.Kuperu Rd 13.Taled St 14.Bundi SttImnt 15.Sepik/Bogia Settl. 16.Madang/Sepik Sett. 17.Biliau/Sepik Sett. 18.Nicholai Machlay Dr 19.Bemlon St 20.Madang Prov.Govt H/Q 21.Ambusa St 22.Modilon St S:12 23.Hundi St 24.Lotu St	545 0 643 0 34,752 36 92 799 680 356 1,869 444 1,354 603 555 985 2300 264 1,067 333 0 1,006 3003 3003 445 259 0 1,006 303 300 405 259 0 1,058 0	Modilon Hos Modilon Hos Modilon Hos2 Modilon Hos2	6666 0 566 39,365 39,365 301 213 1586 1162 764 1726 388 302 406 271 413 814 456 1731 455 377 936 431 245	93 0 100 5,473 50 37 208 148 82 265 50 50 50 50 50 36 50 50 36 50 50 308 50 50 141 50 50 308 50 50 100	337 0 280 19,190 150 109 773 554 807 191 147 203 139 182 412 218 867 201 188 867 201 181 430 227 125	18.10.17 17-18.10.17 17-18.10.17 26-29.10.17 25-27.10.17 23-24.10.17 23-24.10.17 23-24.10.17 23-24.10.17 23-24.10.17 20-21.10.17 21-23.17	1 0 1 56 1 1 1 1 1 1 1 1 1 1 1 1 1 1 1 1 1	1 0 1 98 98 1 1 1 1 1 1 1 1 1 1 1 1 1 1 1 1	0 0 0 0 0 0 0 0 0 0 0 0 0 0 0 0 0 0 0	335 335 50	NBC NBC NBC NBC NBC NBC NBC NBC NBC NBC	Boat included under Kranget Boat Boat Road Road Road Road Covered by Finch Simbai Covered by Jant Compund Road Road Road Books missing Road R
		11.Rai Coast S/ment 12.Pana/Ulifun Island URBAN ANG URBAN 1.Aburon Road 2.Yabob Road 3.Jant Compound 4.Finct/Simbai SttImnt 5.Bung PI Sec:105 6.Sung PI Sec:125/126 7.Luan/Wadu Street 8.Gaudidi Rd S:113/114 9.Honpain Cres 10.Modilon Rd 11.Kibilak Cress 12.Kuperu Rd 13.Taled St 14.Bundi SttImnt 15.Sepik/Bogia Settl. 16.Madang/Sepik Sett. 17.Biliau/Sepik Sett. 18.Nicholai Machlay Dr 19.Bemlon St 20.Madang Prov.Govt H/Q 21.Ambusa St 22.Modilon St S:12 23.Hundi St 24.Lotu St 25.SDA Mission	545 0 643 0 34,752 36 92 799 6600 356 1,869 444 1,354 603 555 985 2300 264 1,067 333 0 1,006 303 300 405 259 0 1,066 303 300 405 259 0 1,058 0 1,058 0 1,058	Modilon Hos Modilon Hos Modilon Hos2 Modilon Hos2	6666 0 566 39,365 301 213 1586 1162 764 1726 388 302 406 271 413 814 456 1731 455 377 936 431 245	93 0 100 5,473 50 37 208 148 82 265 50 50 50 50 50 50 50 50 36 50 50 36 50 50 141 50 50 50 64 50 50 100 64 18	337 0 280 19,190 150 109 773 554 807 191 147 203 139 182 412 218 867 201 181 867 201 181 430 227 125	18.10.17 17-18.10.17 17-18.10.17 26-27.10.17 25-27.10.17 23-24.10.17 23-24.10.17 23-24.10.17 23-24.10.17 23-24.10.17 23-24.10.17 21-23.10.17 24-25.10.17 24-25.10.17 21-23.10.17 21-23.10.17 21-23.10.17 21-23.10.17 21-23.10.17 25-10.17	1 0 1 56 1 1 1 1 1 1 1 1 1 1 1 1 1 1 1 1 1	1 0 1 98 98 1 1 1 1 1 1 1 1 1 1 1 1 1 1 1 1	0 0 0 0 0 0 0 0 0 0 0 0 0 0 0 0 0 0 0	335 335 50	NBC NBC NBC NBC NBC NBC NBC NBC NBC NBC	Boat included under Kranget Boat Boat Road Road Road Road Road Covered by Finch Simbai Covered by Jant Compund Road
		11.Rai Coast S/ment 12.Pana/Ulifun Island URBAN ANG URBAN 1.Aburon Road 2.Yabob Road 3.Jant Compound 4.Finct/Simbai StImmt 5.Bung PI Sec:105 6.Sung PI Sec:125/126 7.Luan/Wadu Street 8.Gaudidi Rd S:113/114 9.Honpain Cres 10.Modilon Rd 11.Kibilak Cress 12.Kuperu Rd 13.Taled St 14.Bundi Sttlmnt 15.Sepik/Bogia Settl. 16.Madang/Sepik Sett. 17.Biliau/Sepik Sett. 18.Nicholai Machlay Dr 19.Bernlon St 20.Madang Prov.Govt H/Q 21.Ambusa St 22.Modilon St S:12 23.Hundi St 24.Lotu St 25.SDA Mission 26.DCA Staff Resid	545 0 643 0 34,752 36 92 799 680 356 1,869 444 1,354 603 555 985 2300 264 1,067 333 00 1,066 303 300 405 259 00 1,068 00 303 00 1,058 00 82 578	Modilon Hos Modilon Hos Modilon Hos2 Modilon Hos2	6666 0 566 39,365 301 213 1586 1162 764 1726 388 302 406 2711 413 814 456 1731 455 377 936 431 245 703 82 622	93 0 100 5,473 50 37 208 148 82 265 50 50 50 50 50 50 50 50 50 50 50 50 50	337 0 280 19,190 150 150 773 554 807 191 147 203 139 182 412 218 867 201 181 430 227 125 338 45 338	18.10.17 17-18.10.17 17-18.10.17 26-29.10.17 25-27.10.17 25-27.10.17 23-24.10.17 23-24.10.17 23-24.10.17 23-24.10.17 23-24.10.17 21-23.10.17 24-25.10.17 25-26.10.17 21-23.10.17 21-23.10.17 21-23.10.17 21-23.10.17 25-26.10.17 25-26.10.17	1 0 1 56 1 1 1 1 1 1 1 1 1 1 1 1 1 1 1 1 1	1 0 1 98 98 1 1 1 1 1 1 1 1 1 1 1 1 1 1 1 1	0 0 0 0 0 0 0 0 0 0 0 0 0 0 0 0 0 0 0	335 50 50 	NBC NBC NBC NBC NBC NBC NBC NBC NBC NBC	Boat included under Kranget Boat Road Road Road Road Road Covered by Finch Simbai Covered by Jant Compund Road Road Road Books missing Road
		11.Rai Coast S/ment 12.Pana/Ulifun Island URBAN ANG URBAN 1.Aburon Road 2.Yabob Road 3.Jant Compound 4.Finch/Simbai StIlmnt 5.Bung PI Sec:105 6.Sung PI Sec:125/126 7.Luan/Wadu Street 8.Gaudidi Rd S:113/114 9.Honpain Cres 10.Modilon Rd 11.Kibilak Cress 12.Kuperu Rd 13.Taled St 14.Bundi SttImnt 15.Sepik/Bogia Settl. 16.Madang/Sepik Sett. 17.Biliau/Sepik Sett. 18.Nicholai Machlay Dr 19.Bemlon St 20.Madang Prov.Govt H/Q 21.Ambusa St 22.Modilon St S:12 23.Hundi St 24.Lotu St 25.SDA Mission 26.DCA Staff Resid 27.DCA Nambis/Luth.Comp.	545 0 643 0 34,752 36 92 799 660 1,869 444 1,354 603 555 2300 264 1,067 333 00 1,066 303 00 1,058 00 1,058 00 578 363	Modilon Hos Modilon Hos Modilon Hos2 Modilon Hos2	6666 0 566 39,365 301 213 1586 1162 764 1726 388 302 406 2711 413 814 456 1731 455 3777 936 431 245 703 82 622 947	93 0 100 5,473 50 37 208 205 50 36 50 50 50 50 50 50 50 50 50 50 50 50 50	337 0 280 19,190 150 150 773 554 361 807 191 147 203 139 182 203 182 218 867 201 181 412 218 867 201 181 430 227 181 338 45 296	18.10.17 17-18.10.17 17-18.10.17 26-27.10.17 25-27.10.17 25-27.10.17 25-27.10.17 23-24.10.17 23-24.10.17 23-24.10.17 23-24.10.17 21-23.10.17 24-25.10.17 25-26.10.17 21-23.10.17 21-23.10.17 21-23.10.17 25-26.10	1 0 1 56 1 1 1 1 1 1 1 1 1 1 1 1 1 1 1 1 1	1 0 1 98 98 1 1 1 1 1 1 1 1 1 1 1 1 1 1 1 1	0 0 0 0 0 0 0 0 0 0 0 0 0 0 0 0 0 0 0	335 335 50 50 	NBC NBC NBC NBC NBC NBC NBC NBC NBC NBC	Boat included under Kranget Boat Road Road Road Road Road Covered by Finch Simbai Covered by Jant Compund Road
		11.Rai Coast S/ment 12.Pana/Ulifun Island URBAN ANG URBAN 1.Aburon Road 2.Yabob Road 3.Jant Compound 4.Finch/Simbai StIlmnt 5.Bung PI Sec:105 6.Sung PI Sec:125/126 7.Luan/Wadu Street 8.Gaudidi Rd S:113/114 9.Honpain Cres 10.Modilon Rd 11.Kibilak Cress 12.Kuperu Rd 13.Taled St 14.Bundi StImnt 15.Sepik/Bogia Settl. 16.Madang/Sepik Sett. 17.Biliau/Sepik Sett. 18.Nicholai Machlay Dr 19.Bemlon St 20.Madang Prov.Govt H/Q 21.Ambusa St 22.Modilon St S:12 23.Hundi St 24.Lotu St 25.SDA Mission 26.DCA Staff Resid 27.DCA Nambis/Luth.Comp. 28.Tusbab High/Madang Tech	545 0 643 0 34,752 36 92 799 660 1,869 444 1,354 603 555 2300 264 1,067 333 00 1,066 303 00 1,066 259 00 1,058 00 1,058 00 1,058 363 6363	Modilon Hos Modilon Hos Modilon Hos Modilon Hos2 Modilon Hos2	6666 0 566 39,365 301 213 1586 1162 764 1726 388 302 406 2711 413 814 456 1731 455 377 936 431 245 703 82 622	93 0 100 5,473 50 37 208 148 82 265 50 50 50 50 50 50 50 50 50 50 50 50 50	337 0 280 19,190 150 150 773 554 807 191 147 203 139 182 412 218 867 201 181 430 227 125 338 45 338	18.10.17 17-18.10.17 17-18.10.17 26-29.10.17 25-27.10.17 25-27.10.17 23-24.10.17 23-24.10.17 23-24.10.17 23-24.10.17 23-24.10.17 21-23.10.17 24-25.10.17 25-26.10.17 21-23.10.17 21-23.10.17 21-23.10.17 21-23.10.17 25-26.10.17 25-26.10.17	1 0 1 56 1 1 1 1 1 1 1 1 1 1 1 1 1 1 1 1 1	1 0 1 98 98 1 1 1 1 1 1 1 1 1 1 1 1 1 1 1 1	0 0 0 0 0 0 0 0 0 0 0 0 0 0 0 0 0 0 0	335 50 50 	NBC NBC NBC NBC NBC NBC NBC NBC NBC NBC	Boat included under Kranget Boat Boat Road Road Road Road Covered by Finch Simbai Covered by Jant Compund Road
		11.Rai Coast S/ment 12.Pana/Ulifun Island URBAN ANG URBAN 1.Aburon Road 2.Yabob Road 3.Jant Compound 4.Finch/Simbai StIlmnt 5.Bung PI Sec:105 6.Sung PI Sec:125/126 7.Luan/Wadu Street 8.Gaudidi Rd S:113/114 9.Honpain Cres 10.Modilon Rd 11.Kibilak Cress 12.Kuperu Rd 13.Taled St 14.Bundi StItImnt 15.Sepik/Bogia Settl. 16.Madang/Sepik Sett. 17.Biliau/Sepik Sett. 18.Nicholai Machlay Dr 19.Bemlon St 20.Madang Prov.Govt H/Q 21.Ambusa St 22.Modilon St S:12 23.Hundi St 24.Lotu St 25.DA Mission 26.DCA Staff Resid 27.DCA Nambis/Luth.Comp. 28.Tusbab High/Madang Tech 29.Coronation Dr S:42/37	545 0 643 0 34,752 36 92 799 680 1,869 444 1,354 603 555 2300 264 1,067 333 00 1,066 303 00 1,066 303 00 1,067 333 00 1,068 00 1,058 00 1,058 00 1,058 00 1,058 00 1,058 363 6363 6364 00	Modilon Hos Modilon Hos Modilon Hos Modilon Hos2 Modilon Hos2	6666 0 566 39,365 301 213 1586 1162 764 1726 388 302 406 2711 413 814 456 1731 455 3777 936 431 245 703 82 622 947	93 0 100 5,473 50 37 208 205 50 36 50 50 50 50 50 50 50 50 50 50 50 50 50	337 0 280 19,190 150 150 773 554 361 807 191 147 203 139 182 203 182 218 867 201 181 412 218 867 201 181 430 227 181 338 45 296	18.10.17 17-18.10.17 17-18.10.17 26-27.10.17 25-27.10.17 25-27.10.17 25-27.10.17 23-24.10.17 23-24.10.17 23-24.10.17 23-24.10.17 21-23.10.17 24-25.10.17 25-26.10.17 21-23.10.17 21-23.10.17 21-23.10.17 25-26.10	1 0 1 56 1 1 1 1 1 1 1 1 1 1 1 1 1 1 1 1 1	1 0 1 98 98 1 1 1 1 1 1 1 1 1 1 1 1 1 1 1 1	0 0 0 0 0 0 0 0 0 0 0 0 0 0 0 0 0 0 0	335 335 50 50 	NBC NBC NBC NBC NBC NBC NBC NBC NBC NBC	Boat included under Kranget Boat Road Road Road Road Covered by Finch Simbai Covered by Jant Compund Road
		11.Rai Coast S/ment 12.Pana/Ulifun Island URBAN ANG URBAN 1.Aburon Road 2.Yabob Road 3.Jant Compound 4.Finch/Simbai StIlmnt 5.Bung PI Sec:105 6.Sung PI Sec:125/126 7.Luan/Wadu Street 8.Gaudidi Rd S:113/114 9.Honpain Cres 10.Modilon Rd 11.Kibilak Cress 12.Kuperu Rd 13.Taled St 14.Bundi StImnt 15.Sepik/Bogia Settl. 16.Madang/Sepik Sett. 17.Biliau/Sepik Sett. 18.Nicholai Machlay Dr 19.Bemlon St 20.Madang Prov.Govt H/Q 21.Ambusa St 22.Modilon St S:12 23.Hundi St 24.Lotu St 25.SDA Mission 26.DCA Staff Resid 27.DCA Nambis/Luth.Comp. 28.Tusbab High/Madang Tech	545 0 643 0 34,752 36 92 799 680 1,869 444 1,354 603 555 2300 264 1,067 333 00 1,066 303 00 1,066 303 00 1,067 333 00 1,068 00 1,058 00 1,058 00 1,058 00 1,058 00 1,058 363 6363 6364 00	Modilon Hos Modilon Hos Modilon Hos Modilon Hos2 Modilon Hos2	6666 0 566 39,365 301 213 1586 1162 764 1726 388 302 406 2711 413 814 456 1731 455 3777 936 431 245 703 82 622 947	93 0 100 5,473 50 37 208 205 50 36 50 50 50 50 50 50 50 50 50 50 50 50 50	337 0 280 19,190 150 150 773 554 361 807 191 147 203 139 182 203 182 218 867 201 181 412 218 867 201 181 430 227 181 338 45 296	18.10.17 17-18.10.17 17-18.10.17 26-27.10.17 25-27.10.17 25-27.10.17 25-27.10.17 23-24.10.17 23-24.10.17 23-24.10.17 23-24.10.17 21-23.10.17 24-25.10.17 25-26.10.17 21-23.10.17 21-23.10.17 21-23.10.17 25-26.10	1 0 1 56 1 1 1 1 1 1 1 1 1 1 1 1 1 1 1 1 1	1 0 1 98 98 1 1 1 1 1 1 1 1 1 1 1 1 1 1 1 1	0 0 0 0 0 0 0 0 0 0 0 0 0 0 0 0 0 0 0	335 335 50 50 	NBC NBC NBC NBC NBC NBC NBC NBC NBC NBC	Boat included under Kranget Boat Boat Road Road Road Road Covered by Finch Simbai Covered by Jant Compund Road
		11.Rai Coast S/ment 12.Pana/Ulifun Island URBAN ANG URBAN 1.Aburon Road 2.Yabob Road 3.Jant Compound 4.Finch/Simbai StIlmnt 5.Bung PI Sec:105 6.Sung PI Sec:125/126 7.Luan/Wadu Street 8.Gaudidi Rd S:113/114 9.Honpain Cres 10.Modilon Rd 11.Kibilak Cress 12.Kuperu Rd 13.Taled St 14.Bundi StItImnt 15.Sepik/Bogia Settl. 16.Madang/Sepik Sett. 17.Biliau/Sepik Sett. 18.Nicholai Machlay Dr 19.Bemlon St 20.Madang Prov.Govt H/Q 21.Ambusa St 22.Modilon St S:12 23.Hundi St 24.Lotu St 25.DA Mission 26.DCA Staff Resid 27.DCA Nambis/Luth.Comp. 28.Tusbab High/Madang Tech 29.Coronation Dr S:42/37	545 0 643 0 34,752 36 92 799 680 356 1,869 444 1,354 603 555 985 230 264 1,067 333 00 1,006 303 00 1,006 303 00 1,006 303 00 1,006 303 00 1,006 303 00 1,008 00 82 578 363 363 636 636 00 417	Modilon Hos Modilon Hos Modilon Hos Modilon Hos2 Modilon Hos2	6666 0 5566 39,365 39,365 301 213 1586 1162 764 1726 388 302 406 2711 413 4143 814 455 3777 9366 431 2455 703 82 622 947	93 0 100 5,473 50 37 208 205 50 36 50 50 50 50 50 50 50 50 50 50 50 50 50	337 0 280 19,190 150 150 773 554 361 807 191 147 203 139 182 203 182 218 867 201 181 412 218 867 201 181 430 227 181 338 45 296	18.10.17 17-18.10.17 17-18.10.17 26-27.10.17 25-27.10.17 25-27.10.17 25-27.10.17 23-24.10.17 23-24.10.17 23-24.10.17 23-24.10.17 21-23.10.17 24-25.10.17 25-26.10.17 21-23.10.17 21-23.10.17 21-23.10.17 25-26.10	1 0 1 56 1 1 1 1 1 1 1 1 1 1 1 1 1 1 1 1 1	1 0 1 98 98 1 1 1 1 1 1 1 1 1 1 1 1 1 1 1 1	0 0 0 0 0 0 0 0 0 0 0 0 0 0 0 0 0 0 0	335 335 50 50 	NBC NBC NBC NBC NBC NBC NBC NBC NBC NBC	Boat included under Kranget Boat Boat Road Road Road Road Covered by Finch Simbai Covered by Jant Compund Road

			Estimated 2017 Data Based On 2014 Data	Health Centre	Population Surveyed	House Holds Surveyed	Nets Issued	Date Of Distribution	Digicel	Bmobile	Citifon	Houses With Radios	Radio Networks	Comment
LLG	WARD	VILLAGE 33.Ixora Av.S:33/36	24	Modilon Hos2	436	48	212	31-01.11.17	1	1	0	43	NBC	Road
-		34.Madang Golf Club	295	Modilon Hos2	400	40	212	51-01.11.17			0	43	NBC	Included under Regina Avenue
		35.Binnen Rd S:9/10	312	Modilon Hos2	372	48	176	31-01.11.17	1	1	0		NBC	Road
		36.Sir Donald Cleland Pk.	222	Modilon Hos2										Included with Bauhina Avenue
		37.Bauhinia Avenue 38.Gardenia Lane	294	Modilon Hos2 Modilon Hos2	380 0	48 0	181 0	31-01.11.17	1	1 0	0	0	NBC NBC	Road Included under Poinciana st
-		39.Poiciana St	155		350	50	169	03.10.17	1	1	0	0	NBC	Road
		40.Coastwatchers Av.	168		337	49	173	03.10.17	1	1	0		NBC	Road
		41.Madang Commercial		Modilon Hos2									NBC	Covered under admin Comp
		42.Abattoir Settl.		Modilon Hos2	551	100	286	24.10.17	1	1	0		NBC	Road
-		43.Ramu Settl. 44.Madang TTC P/Farm		Modilon Hos2 Modilon Hos2	272	50	131	24.10.17	1	1	0		NBC NBC	Road Included under Abbatoir
		45.Sisiak		Modilon Hos2									NBC	Same as Sisiak #3
		46.Modilon Hosp.Area	1,424	Modilon Hos2	494	99	272	21-23.10.17	1	1	0		NBC	This books missing
		47.Laiwaden Oval		Modilon Hos2	240		405	04 04 44 47			0		NDO	covered by Admin/ Kusbau
-		48.Coronation Dr S:34 49.Dal Cres.	323	Modilon Hos2 Modilon Hos2	249 100	28 12	125 49	31-01.11.17 31-01.11.17		1	0		NBC NBC	Road
		50.Regina Av.		Modilon Hos2	1262	125	571	03.10.17	1	1	0		NBC	Road
		51.Divine word Uni.	1,128	Modilon Hos2	377	50	196	25.10.17	1	1	0		NBC	Road
\square		52.Sisiak No.3	0	Modilon Hos2	3427	473	1622	2-3.11.17	1	1	0		NBC	Road
		53.Sisiak 54 Finch/Saidor Sottl		Modilon Hos2	1055	150	502	2-3.11.17	1	1	0		NBC	Road Included with Finch settlement
\vdash		54.Finch/Saidor Settl. 55.Sisiak No.3 Settl.	492 0	Modilon Hos2 Modilon Hos2										Sames as #52 sisiak#3
		56.Sepik Settl.(Simbai)	459											Included with Sisiak
		57.Wagol Sepik Settl.	1,163	Modilon Hos2	2276	223	1060	23.10.17	1	1	0	0	NBC	Road
]		58 Fikus Settl No 1	222	Modilon Hos2	418	50	213	25.10.17	1	1	0	0	NBC	1 bk missing / Book with volunteer
		58.Fikus Settl.No.1 59.Fikus Settl.No.2	850	Modilon Hos2 Modilon Hos2	418	50 50	213	25.10.17	1	1	0	0	NBC	Road
		60.Sepik Settl.(Kambramba)	920	Modilon Hos2	738	90	365	26-27.10.17	1	1	0	0	NBC	Road
		61.Sepik Settl.		Modilon Hos2	805	150	405	24-25.10.17	1	1	0	0	NBC	Road
		62.Kerema Settl.	1,029	Modilon Hos2	982	100	492	25-26.10.17	1	1	0	0	NBC	Road
		63.Caa-camp Sepik Sett. 64.Wotade Settl.	1,318	Modilon Hos2 Modilon Hos2										Same as #61 Same as Wasale
		65.Meiro Camp Sett.		Modilon Hos2	1083	200	559	25-26.10.17	1	1	0	0	NBC	Road
		66.Karka Comp.	1,152	Modilon Hos2	291	50	147	24-25.10.17	1	43	0	0	NBC	Road
		67.Angarom Sett.	303	Modilon Hos2										Non Exist
		68.Biliau VIIge Baidal Rd	1,407	Modilon Hos2 Modilon Hos2	463 409	77 49	237	25-26.17 2-3.11.17	1	1	0	0	NBC NBC	Road Road
		69.Sisiak Area 70.Maprik S'ment	865		263	49 50	206 131	2-3.11.17	1	1	0	0	NBC	Road
		71.Sisiak S'ment	0	Modilon Hos2	1746	298	917	22-31.10.17	1	1	0	0	NBC	Road
		72.Finchhafen Sett.	566	Modilon Hos2	1159	132	553	25-26.17	1	1	0	0	NBC	Road
		73.Lumi Sett.	-	Modilon Hos2	816	98	391	25-26.10.17	1	1	0	0	NBC	Road
		74.Sepik/Bogia Sett. 75.Maprik/Sepik Sett.		Modilon Hos2 Modilon Hos2										Same as #15 Same as #70 Maprik stment
-		76.Sepik/Ramu Sett.		Modilon Hos2	309	50	156	26-27.10.17	1	1	0	0	NBC	Road
		77.Biliau vIlge		Modilon Hos2										Same as Biliau
		78.Wotade Sett.		Modilon Hos2										Same as Wasala
		79.Kalibobo Dr.		Modilon Hos2 Modilon Hos2						-				Covered under Regina Avenue
		80.Coralita St. 81.Madang Shop.Cntr		Modilon Hos2 Modilon Hos2										Covered under Regina Avenue included with Regina Avenue
		82.Madang Timbers		Modilon Hos2	398	46	191	25-26.10.17	1	1	0		NBC	Road
		83.Madang Wharf	0	Modilon Hos2										included with Regina Avenue
		84.Petrea/Lassia Av.		Modilon Hos2										Included with ixora avenue
		85.Binnen Harbour	0	Modilon Hos2										Included With Admin Comp
TRA	NSGOG	GAL RURAL	29,827		28,777	4,810	13,620		53	0	0	575	24	
	WARD	ONE	1,555		1,240	172	601		0	0	0	0		
\square		1.Baimak	525	Utu HC2	439	60	210	10.10.17	0	0				Road
\vdash		2.Barik 3 Meginam	129 299	Utu HC2 Utu HC2	179	36	100	10.10.17	0	0				Included under Baimak Road
\vdash		3.Meginam 4.Wanif	338	Utu HC2 Utu HC2	374	41	172	08.10.17	0	0				Road
\vdash				Utu HC2	248	35	119	08.10.17	0	0				Road
1		5.Lowo	264			606	1,766		7	0	0	0		
2	WARD	TWO	3,964		3,607	626								
2		TWO 1.Gumalu	3,964 1,269	Utu HC2	924	146	449	14.10.17	1	0				Road
2		TWO 1.Gumalu 2.Mawan	3,964 1,269 1,245	Utu HC2 Utu HC2	924 633	146 86	449 299	13.10.17	1	0				Road
2		TWO 1.Gumalu	3,964 1,269	Utu HC2	924	146	449							
2		TWO 1.Gumalu 2.Mawan 3.Silaul	3,964 1,269 1,245 826	Utu HC2 Utu HC2 Utu HC2	924 633 1061	146 86 234	449 299 536	13.10.17 15.10.17	1 1	0				Road Road
2	WARD	TWO 1.Gumalu 2.Mawan 3.Silaul 4.Oupan 5.Ara Town Mawan P.sch 6.Baku Forestry Camp	3,964 1,269 1,245 826 534 91 0	Utu HC2 Utu HC2 Utu HC2 Utu HC2 Utu HC2 Utu HC2 Utu HC2	924 633 1061 440 281 144	146 86 234 75 40 24	449 299 536 209 139 78	13.10.17 15.10.17 18.10.17 13.10.17 16.10.17	1 1 1 1 1	0 0 0 0				Road Road Road Road Road Road
	WARD	TWO 1.Gumalu 2.Mawan 3.Silaul 4.Oupan 5.Ara Town Mawan P.sch 6.Baku Forestry Camp 7.Jant Camp Mawan	3,964 1,269 1,245 826 534 91 0 0	Utu HC2 Utu HC2 Utu HC2 Utu HC2 Utu HC2 Utu HC2	924 633 1061 440 281 144 124	146 86 234 75 40 24 21	449 299 536 209 139 78 56	13.10.17 15.10.17 18.10.17 13.10.17	1 1 1 1 1 1 1	0 0 0 0 0 0				Road Road Road Road Road
	WARD	TWO 1.Gumalu 2.Mawan 3.Silaul 4.Oupan 5.Ara Town Mawan P.sch 6.Baku Forestry Camp 7.Jant Camp Mawan THREE	3,964 1,269 1,245 826 534 91 0 0 0 3,854	Utu HC2 Utu HC2 Utu HC2 Utu HC2 Utu HC2 Utu HC2 Utu HC2 Utu HC2	924 633 1061 440 281 144 124 3,634	146 86 234 75 40 24 21 480	449 299 536 209 139 78 56 1,639	13.10.17 15.10.17 18.10.17 13.10.17 16.10.17 16.10.17	1 1 1 1 1 1 4	0 0 0 0 0 0 0 0	0	0		Road Road Road Road Road Road
	WARD	TWO 1.Gumalu 2.Mawan 3.Silaul 4.Oupan 5.Ara Town Mawan P.sch 6.Baku Forestry Camp 7.Jant Camp Mawan	3,964 1,269 1,245 826 534 91 0 0	Utu HC2 Utu HC2 Utu HC2 Utu HC2 Utu HC2 Utu HC2 Utu HC2	924 633 1061 440 281 144 124	146 86 234 75 40 24 21	449 299 536 209 139 78 56	13.10.17 15.10.17 18.10.17 13.10.17 16.10.17	1 1 1 1 1 1 1	0 0 0 0 0 0	0	0		Road Road Road Road Road Road
	WARD	TWO 1.Gumalu 2.Mawan 3.Silaul 4.Oupan 5.Ara Town Mawan P.sch 6.Baku Forestry Camp 7.Jant Camp Mawan THREE 1.Amaimon 2.Tebinsarik 3.Wabusarik	3,964 1,269 1,245 826 534 91 0 0 0 3,854 1,075 1,248 675	Utu HC2 Utu HC2	924 633 1061 440 281 144 124 3,634 725 1155 790	146 86 234 75 40 24 21 480 120 194 91	449 299 536 209 139 78 56 1,639 346 549 352	13.10.17 15.10.17 18.10.17 13.10.17 16.10.17 16.10.17 20.10.17 19.10.17 19.10.17	1 1 1 1 1 1 4 1	0 0 0 0 0 0 0 0 0	0	0		Road Road Road Road Road Road Road Road
	WARD	TWO 1.Gumalu 2.Mawan 3.Silaul 4.Oupan 5.Ara Town Mawan P.sch 6.Baku Forestry Camp 7.Jant Camp Mawan THREE 1.Amaimon 2.Tebinsarik 3.Wabusarik 4.Kraimasarik(Koromasarik)	3,964 1,269 1,245 826 534 91 0 0 0 3,854 1,075 1,248 675 587	Utu HC2 Utu HC2	924 633 1061 440 281 144 124 3,634 725 1155	146 86 234 75 40 24 21 480 120 194	449 299 536 209 139 78 56 1,639 346 549	13.10.17 15.10.17 18.10.17 13.10.17 16.10.17 16.10.17 20.10.17 19.10.17	1 1 1 1 1 1 4 1 1 1	0 0 0 0 0 0 0 0 0 0	0	0		Road Road Road Road Road Road Road Road
	WARD	TWO 1.Gumalu 2.Mawan 3.Silaul 4.Oupan 5.Ara Town Mawan P.sch 6.Baku Forestry Camp 7.Jant Camp Mawan THREE 1.Amaimon 2.Tebinsarik 3.Wabusarik 4.Kraimasarik(Koromasarik) 5.Sogeram Base Camp	3,964 1,269 1,245 826 534 91 0 0 0 0 3,854 1,075 1,248 675 587 269	Utu HC2 Utu HC2	924 633 1061 440 281 144 124 3,634 725 1155 790 964	146 86 234 75 40 24 21 480 120 194 91 75	449 299 536 209 139 78 56 1,639 346 549 352 392	13.10.17 15.10.17 18.10.17 13.10.17 16.10.17 16.10.17 20.10.17 19.10.17 19.10.17	1 1 1 1 1 1 4 1 1 1 1 1	0 0 0 0 0 0 0 0 0 0 0 0 0				Road Road Road Road Road Road Road Road
	WARD	TWO 1.Gumalu 2.Mawan 3.Silaul 4.Oupan 5.Ara Town Mawan P.sch 6.Baku Forestry Camp 7.Jant Camp Mawan THREE 1.Amaimon 2.Tebinsarik 3.Wabusarik 4.Kraimasarik(Koromasarik)	3,964 1,269 1,245 826 534 91 0 0 0 0 3,854 1,075 1,248 675 587 269 2,608	Utu HC2 Utu HC2	924 633 1061 440 281 144 124 3,634 725 1155 790	146 86 234 75 40 24 21 480 120 194 91	449 299 536 209 139 78 56 1,639 346 549 352	13.10.17 15.10.17 18.10.17 13.10.17 16.10.17 16.10.17 20.10.17 19.10.17 19.10.17	1 1 1 1 1 1 4 1 1 1 1	0 0 0 0 0 0 0 0 0 0	0	0		Road Road Road Road Road Road Road Road
	WARD	TWO 1.Gumalu 2.Mawan 3.Silaul 4.Oupan 5.Ara Town Mawan P.sch 6.Baku Forestry Camp 7.Jant Camp Mawan DTHREE 1.Amaimon 2.Tebinsarik 3.Wabusarik 4.Kraimasarik(Koromasarik) 5.Sogeram Base Camp DFOUR	3,964 1,269 1,245 826 534 91 0 0 0 0 3,854 1,075 1,248 675 587 269	Utu HC2 Utu HC2	924 633 1061 440 281 144 124 3,634 725 1155 790 964 2,582	146 86 234 75 40 24 21 480 120 194 91 75 445	449 299 536 209 139 78 56 1,639 346 549 352 392 1,263	13.10.17 15.10.17 18.10.17 13.10.17 16.10.17 16.10.17 19.10.17 19.10.17 19.10.17	1 1 1 1 1 1 4 1 1 1 1 1 3	0 0 0 0 0 0 0 0 0 0 0 0 0 0 0 0				Road Road Road Road Road Road Road Road
	WARD	TWO 1.Gumalu 2.Mawan 3.Silaul 4.Oupan 5.Ara Town Mawan P.sch 6.Baku Forestry Camp 7.Jant Camp Mawan DTHREE 1.Amaimon 2.Tebinsarik 3.Wabusarik 4.Kraimasarik(Koromasarik) 5.Sogeram Base Camp DFOUR 1.Baisarik	3,964 1,269 1,245 826 534 91 0 0 0 0 3,854 1,075 1,248 675 587 269 2,608 879	Utu HC2 Utu HC2	924 633 1061 440 281 144 124 3,634 725 1155 790 964 2,582 811	146 86 234 75 40 24 21 480 120 194 91 75 75 445 144	449 299 536 209 139 78 56 1,639 346 549 352 392 1,263 381	13.10.17 15.10.17 18.10.17 13.10.17 16.10.17 16.10.17 19.10.17 19.10.17 19.10.17 18.10.17 18.10.17	1 1 1 1 1 1 4 1 1 1 1 1 3 1	0 0 0 0 0 0 0 0 0 0 0 0 0 0 0				Road Road Road Road Road Road Road Road

LG WARD		Estimated 2017 Data Based On 2014 Data	Health Centre	Population Surveyed	House Holds Surveyed	Nets Issued	Date Of Distribution	Digicel	Bmobile	Citifon	Houses With Radios	Radio Networks	Comment
5 14/4 0 0	5.Bemal Comm.Sch	0	Utu HC2	2,098	204	975		4	•	•	94		Included under Bemal
5 WARD		2,051		2,090	294	315		4	0	0	94	Radio	Same name as Waguma(Same
	1.Bemari	387	Yagaum HC2									Madang	Village)
	2.Berin	476		411	67	203	12.10.17	1	0	0	35	adio Madan	Road
	3.Sihan	464	, ,	608	93	274	12.10.17	1	0	0	35	adio Madan	Road
	4.Waguma	725		277	44	122	12.10.17	1	0	0	12	adio Madan	Road
	5. Wagum	NEW	Yagaum HC2	802	90	376	12.10.17	1	0	0	12	adio Madan	Book missing
6 WARE	•	2,834	-	2,409	421	1,145		6	0	0	161		5
	1.Garinam	566		564	100	250	12.10.17	1	0	0		adio Madan	1 book missing
	2.Jal	439	U	628	105	309	12.10.17	1	0	0	56	adio Madan	Road
	3.Sakwari(Segua)	311	•	242	50	120	12.10.17	1	0	0	4	adio Madan	Road
	4.Usu	425		169	36	84	12.10.17	1	0	0	23	adio Madan	Road
	5.Wehegelo(Ohegalau)	329	Yagaum HC2	208	43	103	12.10.17	1	0	0	27	adio Madan	Road
	6.Bamsos	765	Yagaum HC2	598	87	279	12.10.17	1	0	0	51	adio Madan	Road
	7.Kokun Comm.Sch	0	Yagaum HC2										Closed
7 WARD	SEVEN	2,106		2,322	421	1,076		6	0	0	176		
	1.Atu	0	Yagaum HC2	162	32	73	11.10.17	1	0	0	32	FM	Road
	2.Barum	810		601	112	277	11.10.17	1	0	0	51	FM	Road
	3.Gomuru	307	Yagaum HC2	390	77	180	11.10.17	1	0	0	17	FM	Road
	4.Mair	572	•	592	89	275	11.10.17	1	0	0	54	FM	Road
	5.Ouba	417		484	86	227	11.10.17	1	0	0	20	FM	Road
	6.Barum Prim.Sch	0	Yagaum HC2	93	25	44	11.10.17	1	0	0	2	FM	Road
8 WARD	EIGHT	2,376	•	2,519	398	1,157		4	0	0	75		
	1.Buroa	426		467	77	223	17.10.17	1	0	0	0	FM	Road
	2.Gonua	1,341	Yagaum HC2	1,303	215	593	12.10.17	1	0	0	67	FM	Road
	3.Kuyonbon	608		679	94	311	12.10.17	1	0	0	3	FM	Road
	4.Lagogen Com.sch	0	Yagaum HC2	70	12	30	12.10.17	1	0	0	5	FM	Road
9 WARD	NINE	2,068		1,688	268	770		3	0	0	69		
	1.Buru(Bur)	607	Yagaum HC2	510	80	244	16.10.17	1	0	0	9	adio Madar	Road
	2.Derin	1,027	Yagaum HC2	875	135	387	16.10.17	1	0	0	38	FM	Road
	3.Tadup	434	Yagaum HC2	303	53	139	16.10.17	1	0	0	22	adio Madar	Road
	4.Tadup Com.Sch	0	Yagaum HC2										School Closed-Triibal Fight
10 WARD	TEN	1,192		1,304	218	593		1	0	0	0		
	1.Yagi	1,192	Utu HC2	1304	218	593	18.10.17	1	0				Road/3 Hr Trek
11 WARD	ELEVEN	932		875	161	419		5	0	0	0		
	1.Wavir	0	Utu HC2	187	37	94	10.10.17	1	0				Road/2-3Hr Trek
	2.lvap	497	Utu HC2	127	24	63	13.10.17	1	0				Road/2-3Hr Trek
	3.Kagi	169	Utu HC2	159	25	74	10.10.17	1	0				Road/2-3Hr Trek
	4.Oronga	266	Utu HC2	267	50	124	11.10.17	1	0				Road/2-3Hr Trek
	5.Samosa	0	Utu HC2										Included under Soli
	6.Soli	0	Utu HC2	135	25	64	10.10.17	1	0				Road/2-3Hr Trek
12 WARD	TWELVE	878		799	131	376		1	0	0	0		
	1.Bai	334	Utu HC2	220	45	103	12.10.17	0	0				Road/1 Day Trek
	2.Murupi	0	Utu HC2	76	11	42	12.10.17	0	0				Road/1 Day Trek
	3.Misivanga	277	Utu HC2	150	20	67	12.10.17	0	0				Road/1 Day Trek
	4.Simuku	0	Utu HC2	88	12	36	12.10.17	0	0				Road/1 Day Trek
	5.Mugunuramba	267	Utu HC2	105	15	49	13.10.17	0	0				Road/1 Day Trek
	6.Sevoi	0	Utu HC2	74	15	38	12.10.17	0	0				Road/1 Day Trek
	7.Jab	0	Utu HC2	86	13	41	12.10.17	1	0				Road/1 Day Trek
13 WARD	THIRTEEN	1,223		1,764	376	862		9	0	0	0		
	1.Dawa	289	Utu HC2	194	40	97	10.10.17	1	0				Road/1 Hr Trek
	2.Ebenan	0	Utu HC2	436	87	198	12.10.17	1	0				Road/1 Hr Trek
	3.Maritambu	252	Utu HC2	222	50	111	10.10.17	1	0				Road/1 Hr Trek
	4.Parawan	0	Utu HC2	129	25	63	10.10.17	1	0				Road/1 Hr Trek
	5.Ukuriguma	193	Utu HC2	161	36	77	10.10.17	1	0				Road/1 Hr Trek
	6.Wama	311	Utu HC2	221	48	109	10.10.17	1	0				Road/1 Hr Trek
	7.Yarawata	177	Utu HC2	121	26	63	10.10.17	1	0				Road/1 Hr Trek
	8.Kalangsi	0	Utu HC2	145	35	81	10.10.17	1	0				Road/1 Hr Trek
	9.Bigawa Comm. Sch	0	Utu HC2	135	29	63	10.10.17	1	0				Road/1 Hr Trek
14 WARD		1,094		764	141	374		0	0	0	0		
	1.Boborana	0	Utu HC2	73	17	47	12.10.17	0	0				Road/1 Day Trek
	2.Ikarinagra (Imam)	481	Utu HC2	184	33	88	12.10.17	0	0				Road/1 Day Trek
	3.llima	0		112	20	51	12.10.17	0	0				Road/1 Day Trek
	4.Magila	298		278	45	132	12.10.17	0	0				Road/1 Day Trek
	5.Tarina	314	Utu HC2	117	26	56	12.10.17	0	0				Road/1 Day Trek
	6.Imam Comm. Sch	0	Utu HC2										Included under Tarina
15 WARD	15	519		421	101	214		0	0	0	0		
	1.Idimakuma (Ilebeguma)	325											Included under Kosilanta
	2.Ilemamkutu (Yaben)	0	Utu HC2	134	35	72	12.10.17	0	0				Road/6 Hr Trek
	3.Komiarum	0	Utu HC2	163	37	78	12.10.17	0	0				Road/6 Hr Trek
	4.Kosilanta	194	Utu HC2	124	29	64	12.10.17	0	0				Road/6 Hr Trek
16 WARD	16	573		751	157	390		0	0	0	0		
	1.Abaiya	0	Utu HC2										Non Existant
	2.Barata	0	Utu HC2	164	33	79	12.10.17	0	0				Road/6 Hr Trek
	3.Gulkubran	284	Utu HC2	234	50	117	12.10.17	0	0				Road/6 Hr Trek
	4.Magilan	289	Utu HC2	191	38	97	12.10.17	0	0				Road/6 Hr Trek
	5.Yariatogo	0	Utu HC2	162	36	97	12.10.17	0	0				Road/6 Hr Trek

MADANG PROVINCE RAI COAST DISTRICT POPULATION 2017 LLIN DISTRIBUTION SUMMARY SHEET Growth Factor Used

	GIUW	th Factor Used	Estimated											
LLG	WARD	VILLAGE	2017 Data Based On 2014 Data	Health Centre	Population Surveyed	House Holds Surveyed	Nets Issued	Date Of Distribution	Digicel	Bmobile	Citifon	Houses With Radios	Radio Networks	Comment
RAI	COAS	ST	99,505		107,849	18,320	51,467		270	13	0	1,786	176	
		ABE BAY RURAL	26,810		29,373	4,739	13,984		55	0	0	1,073	56	
1	WAR	D 1	2,567		2,990	481	1,430		8	0	0	93		
		1.Bibi	442	Ganglau HC	377	77	183	01.10.17	1	0	0	15	BC MADAN	45 minutes drive across wet crossings.
		2.Kul	457	Ganglau HC	402	77	195	01.10.17	1	0	0	10	BC MADAN	50 minutes drive across wet crossings.
		3.Kumisanger	667	Ganglau HC	508	89	252	01.10.17	1	0	0		BC MADAN	9
		4.Budamu	227	Ganglau HC	271	38	119	03.10.17	1	0	0	-	BC MADAN	
		5.Kabeneu (Raikos H/Ssettle	211	Ganglau HC	0	0	0	02.10.17	1	0	0	0	BC MADAN	Included under Raikos H/School 1hr 50 minutes drive across wet
		6.Lila	282	Ganglau HC	268	49	130	01.10.17	1	0	0		BC MADAN	crossings
		7.Rai Coast High School	87	Ganglau HC	969	109	458	02.10.17	1	0	0			30 minutes drive across wet crossings 1hour 30 minutes drive from Ganglau
		8.Diman	195	Ganglau HC	195	42	93	02.10.17	1	0	0	0	BC MADAN	HC.
2	WAR		1,276		1,043	161	522		4	0	0	57		
		1.Arawom	83	lleg HC	139	19	68	04.10.17	1	0	0	4	BC MADAN	Boat/Trek
		2.Bangri	86	Ileg HC	59	14	30	04.10.17	1	0	0	2	BC MADAN	Boat/Trek
		3.Rimba	380	Ileg HC	383 462	62 66	192 232	04.10.17	1	0	0	29 22	BC MADAN BC MADAN	Boat/Trek Boat/Trek
2	WAR	4.Marakum	727 2,150	lleg HC	402 2,151	371	1,079	04.10.17	5	0	0	30		Boal/Trek
3	WAN	1.Bang	753	lleg HC	747	124	375	05.10.17	1	0	0		BC MADAN	Boat/Trek
		2.Gur	195	lleg HC	225	35	113	03.10.17	1	0	0	5		Boat/Trek
		3.Sekwanam	344	lleg HC	359	69	115	03.10.17	1	0	0	4	BC MADAN	Boat/Trek
		4.Songum	489	lleg HC	472	77	236	03.10.17	1	0	0	3	BC MADAN	Boat/Trek
		5.Yanglam	369	lleg HC	348	66	175	03.10.17	1	0	0	6	BC MADAN	Boat/Trek
4	WAR		1,290		1,296	227	647		1	0	0	12	-	
		1.Bongu	1,290	lleg HC	1,296	227	647	02.10.17	1	0	0	12	BC MADAN	Road
5	WAR		1,230	Ť	1,175	187	589		3	0	0	7		
		1.Boimbe	231	lleg HC	174	25	87	05.10.17	1	0	0	7	BC MADAN	Road
		2.Buram	505	lleg HC	578	99	290	02.10.17	1	0	0	0	BC MADAN	Road/Trek
		3.Kaliku	495	lleg HC	423	63	212	02.10.17	1	0	0	0	BC MADAN	Road
6	WAR		2,610		2,560	430	1,284		5	0	0	108		
		1.Jilim	642	lleg HC	779	124	391	02.10.17	1	0	0	42	BC MADAN	Road
-		2.Male	560	lleg HC	444	75	223	02.10.17	1	0	0		BC MADAN	Road
		3.Reraru	570	lleg HC	417	70	209	02.10.17	1	0	0	9	BC MADAN	Road
		4.Male 2	455	lleg HC	369	62	185	02.10.17	1	0	0	10	BC MADAN	Trek
		5.Rereru 2 (Bai)	384	lleg HC	551	99	276	02.10.17	1	0	0	16	BC MADAN	Road
1	WAR		1,170	11.0	1,258	231	631	00 40 47	1	0	0	61		Task
0	WAR	1.Lalok	1,170 2,444	lleg HC	1,258 2,648	231 330	631 1,252	02.10.17	1 8	0	0	61 149	BC MADAN	Trek
0	WAR	1.Asui	215	Bawak HC	229	31	1,252	06.10.17	o 1	0	0		BC MADNA	6-7 Hr Trek
		2.Kulel	312	Bawak HC	405	43	191	06.10.17	1	0	0		BC MADAN	
		3.Mabuluk	284	Bawak HC	293	39	141	06.10.17	1	0	0		BC MADNA	6-7 Hr Trek
		4.Tumbu	301	Bawak HC	367	48	173	06.10.17	1	0	-		BC MADNA	6-7 Hr Trek
		5.Wenge	480	Bawak HC	494	65	233	07.10.17	1	0	0		BC MADNA	6-7 Hr Trek
		6.Albu	566	Bawak HC	557	66	263	07.10.17	1	0	0	34	BC MADNA	
		7.Kulubu	252	Bawak HC	272	32	128	06.10.17	1	0	0	19	BC MADNA	6-7 Hr Trek
		8.Tumbu Community School	34	Bawak HC	31	6	15	06.10.17	1	0	0	6	BC MADNA	6-7 Hr Trek
9	WAR	D 9	891		872	150	414		4	0	0	30		
		1.Baipa	86		120	25	61	09.10.17	1	0	0	0	adio Madar	Two Day Trek From Assas Market
		2.Kwanje	139	-	209	33	94	09.10.17	1	0	0	3	adio Madar	Two Day Trek From Assas Market
		3.Aurop	105	-	192	25	87	09.10.17	1	0	0	4	adio Madar	Two Day Trek From Assas Market
		4.Sisari	0	Yagaum HC3	0.54	07	1.75	00.10.1-		-	-		a dia 114	included under Kwanje.
		5.Saipa	534	Yagaum HC3	351	67	172	09.10.17	1	0	0	23	adio Madar	Two Day Trek From Assas Market
10	WAR	6.Yokobi	26 2,180		1,988	364	943		2	0	0	72		Included under Saipa
10		1.Bom	2,180 1,318		1,988	364 224	943 638	06.10.17	2 1	0	0		BC MADAN	Road
		2.Bom (Bugajim)	863	Bawak HC Bawak HC	632	140	305	06.10.17	1	0	0	35	BC MADAN	Road
11	WAR		3,034	Dawan I IO	3,430	569	1,604	00.10.17	6	0	0	171		i todu
		1.Bawak	693	Bawak HC	570	96	270	06.10.17	1	0	0		BC MADAN	Road
		2.Waliga	436	Bawak HC	405	69	192	06.10.17	1	0	0		BC MADAN	Road
		3.Jamjam	542	Bawak HC	627	100	295	06.10.17	1	0	0		BC MADAN	Road
		4.Tire	241	Bawak HC	606	96	271	06.10.17	1	0	0		BC MADAN	Road
		5.Buai	524	Bawak HC	454	86	214	06.10.17	1	0	0	11	BC MADAN	Road
		6.Usino Settlement	598	Bawak HC	768	122	362	06.10.17	1	0	0	57	BC MADAN	Road
12	WAR	D 12	1,216		1,184	193	557		3	0	0	8		
		1.Ayau	562	Bawak HC	577	91	272	06.10.17	1	0	0		BC MADAN	4 Hr Trek
		2.Kwato	426	Bawak HC	361	62	169	06.10.17	1	0	0		BC MADAN	4 Hr Trek
		3.Ayula	228	Bawak HC	246	40	116	06.10.17	1	0	0		BC MADAN	4 Hr Trek
13	WAR		2,302		3,819	602	1,716		1	0	0	124		
		1.Erima	1,433	Yagaum HC3	2,781	436	1,288	16.10.17	1	0	0	84	FM	Road
	14/4 -	2.Uya	868		1,038	166	428	16.10.17	0	0	0	40	FM	Road
14	WAR		2,145		2,701	398	1,187	40.40.17	3	0	0	132	514	De-1
		1.Ato	1,553	-	1,992	292	867	16.10.17	1	0	0	116	FM	Road
	I	2.Duduela	333	Yagaum HC3	376	49	175	16.10.17	1	0	0	10	FM	Road

	1							1						
			Estimated 2017											
			Data		Population	House	Nets	Date Of	D		0	Houses	Radio	
LLG	WARD	VILLAGE	Based On	Health Centre	Surveyed	Holds Surveyed	Issued		Digicel	Bmobile	Citifon	With Radios	Networks	Comment
			2014			Surveyed						Radios		
			Data											
		3.Bauri	258	Yagaum HC3	333	57	145	16.10.17	1	0	0	6	FM	Road
15	WAR		305		258	45	129		1	0	0	19		
		1.Atrlabo Bay Lgc Station	305	lleg HC	258	45	129	03.10.17	1	0	0	19	BC MADAN	Road
			0											
	-	AWA RURAL	17,086		22,009	3,593	10,497		35	13	0	174	21	
1	WAR		511		593	99	290		0	0	0	0		
		1.Beringe	177	Tauta HC	285	49	139	07.10.17	0	0	0	0		Trek
		2.Gurumbo	334	Tauta HC	308	50	151	07.10.17	0	0	0	0		Trek
2	WAR	D 2	861		788	89	390		2	0	0	0		
		1.Mungou	557	Tauta HC	507	49	252	06.10.17	1	0	0	0		Trek
		2.Sagasaga	304	Tauta HC	281	40	138	06.10.17	1	0	0	0		Trek
3	WAR	CD3	1,190	i	1,054	169	512		3	2	0	0		
		1.Guria	376	Tauta HC	317	50	152	06.10.17	1	0	0	0	adio Madar	Near Highway
		2.Agrimba	506	Tauta HC	434	59	209	04.10.17	1	1	0	0	adio Madar	Near Highway
		3.Ranara Mission	308	Tauta HC	303	60	151	04.10.17	1	1	0	0	adio Madar	Store Nets Here
4	WAR	CD 4	755		684	104	358		2	0	0	0		
		1.Boro	172	Tauta HC	222	22	136	07.10.17	0	0	0	0		Trek
		2.Sisimba	299	Tauta HC	236	34	112	07.10.17	1	0	0	0	adio Madar	Trek
		3.Moguta	284	Tauta HC	226	48	110	07.10.17	1	0	0	0		Road
5	WAR	D 5	860		779	125	379		3	0	0	0		
		1.Simbo	317	Tauta HC	315	48	148	06.10.17	1	0	0	0	adio Madar	Road/Trek
		2.Tauta	479	Tauta HC	417	67	205	06.10.17	1	0	0	0	adio Madar	Road/Trek
L		3.Tauta Station	64	Tauta HC	47	10	26	06.10.17	1	0	0	0	adio Madar	Road/Trek
6	WAR		1,051		1,144	110	544		1	0	0	0		
		1.Barim	1,051	Tauta HC	1,144	110	544	08.10.17	1	0	0	0	adio Madar	Trek
7	WAR		910		1,027	166	506		2	0	0	0		
		1.Goiro	910	Tauta HC	733	119	361	06.10.17	1	0	0	0		Trek
		2.Boroki	0	Tauta HC	294	47	145	04.10.17	1	0	0	0		Road
8	WAR	D 8	774		1,908	292	888		2	0	0	88		
		1.Niningo	556	Gusap HC	1,607	237	749	10.10.17	1	0	0	88	R. Madang	Trek
		2.Sapokare	218	Gusap HC	301	55	139	06.10.17	1	0	0	0		Trek
9	WAR		580		1,203	124	549		1	0	0	0		
-		1.Numbaiya	580	Gusap HC	1,203	124	549	10.10.17	1	0	0	0	adio Madar	Trek
10	WAR		1,392		1,520	308	717		1	0	0	0		-
		2.Gomumu	1,392	Gusap HC	1,520	308	717	07.10.17	1	0	0	0		Trek
11	WAR		745		1,668	248	760		2	0	0	0		
		1.Saranga	745	Gusap HC	1,259	198	582	10.10.17	1	0	0	0		Trek
		2.Yonombe	0		409	50	178	10.10.17	1	0	0	0		Trek
12	WAR		843		1,143	190	537	10.10.17	1	0	0	0		Tiok
12	WV/AIN	1.Serengo	843	Gusap HC	1,143	190	537	07.10.17	1	0	0	0	R. Madang	Trek
13	WAR	J J	1,875		3,229	600	1,499	07.10.17	6	5	0	0	rt. maaang	Tiok
10	WV/AIN	1.Damainde	251		703	100	324	06.10.17	1	0	0	0		Trek
		2.Kikipei	426	Gusap HC	475	100		07.10.17	1	1	0	0		Trek
		3.Sunukai	412		782	150	363	06.10.17	1	1	0	0		Trek
		4.Mundakum	312	Gusap HC	480	100	228	07.10.17	1	1	0	0		Trek
		5.Hahari	474		525	100	244	05.10.17	1	1	0	0		Trek
		6.Hikiwa	-+/+		264	50	121	08.10.17	1	1	0	0		Trek
1/	WAR		812		1,046	199	483	00.10.17	1	0	0	14		Tiok
	WAR	1.Wamunde	812	Gusap HC	1,046	199	483	06.10.17	1	0	0	14	R. Madang	Trek
15	WAR		547		394	69	181	00.10.17	1	0	0	0	IN. Mauany	TIEK
- 3	**/*\\	1.Wari	547		394	69	181	06.10.17	1	0	0	0		Trek
16	WAR		919		1,270	207	602	30.10.17	3	0	0	0		Her
10	VV AR	1.Butemu	544		609	99		06.10.17	3 1	0	0	0	arai Nation	Trek
		2.Wanuru/Nasko	375	-	370	99 61		08.10.17	1	0	0	0		Trek
	1	Naiko	NEW	Gusap HC Gusap HC	291	47	140	08.10.17	1	0	0	0		Her
17	WAR		689		936	47 164	443	00.10.17	2	0	0	0		
- 17	VV AR	1.Durukopo	422	Gusap HC	619	118	295	07.10.17	1	0	0	0	R. Madang	Trek
-		2.Munambe	267		317	46	148	08.10.17	1	0	0	0	R. Madang	Trek
19	WAR		207		317	73	140	30.10.17	2	3	0	47		Her
10	VV AR	1.Gongeia	64		67	16	36	22.10.17	1	1	0	16	NBC	Trek
		2.Mororo	163		70	15	36	22.10.17	1	1	0	15	NBC	Trek
		3.Senei	40		201	42	106	22.10.17	0	1	0	16	NBC	Trek
10	WAR		959		845	169	447		0	2	0	18		
1.3		1.Moro	472		434	86	226	24.10.17	0	1	0	4	NBC	Air/Trek
	1	2.Gumbrami	487		411	83	220	22.10.17	0	1	0	14	NBC	Nuhu Airfield Here
20	WAR		545		440	88	234		0	1	0	7		
20	1771	1.Sewe	545		440	88	234	23.10.17	0	1	0	7	NBC	Air/Trek
		1.06₩6	040		440	00	234	20.10.17	0		0	/	NDC	
RA1	COA	ST RURAL	55,609		56,467	9,988	26,986		180	0	0	539	99	
	WAR		1,614		1,758	343	883		4	0	0	30	33	
1	1771	1.Bonga	379		397	80	205	30.09.17	1	0	0	8	IBC-Madan	Boat/Coastal
	1	2.Gali	479		401	80	205	30.09.17	1	0	0	0 1	IBC-Madan	Boat/Coastal
			479		401	88	201	30.09.17	1	0	0		IBC-Madan	Boat/Coastal
			4/		524	93	217	30.09.17	1	0	0	0	IBC-Madan	Boat/Coastal
		3.Malalamai		Saidor UC	024	30	200	JU.US.17		0			-iviauan	DUal/GUASIAI
		4.Yagomi	335	Saidor HC		200	000		E	•	^	22		
2	WAR	4.Yagomi D 2	335 1,939		1,666	269	829	03 10 17	5	0	0	22 5	IBC Moder	Pood/Trok from Malama
2	WAR	4.Yagomi D 2 1.Bwana	335 1,939 603	Tapen HC	1,666 753	130	367	03.10.17	1	0	0	5	IBC-Madan	Road/Trek from Malamai
2	WAR	4.Yagomi D 2 1.Bwana 2.Tapen	335 1,939 603 313	Tapen HC Tapen HC	1,666 753 215	130 31	367 109	02.10.17	1 1	0	0	5 11	IBC-Madan	Road/Trek from Malamai
2	WAR	4.Yagomi D 2 1.Bwana 2.Tapen 3.Aunon	335 1,939 603 313 382	Tapen HC Tapen HC Tapen HC	1,666 753 215 189	130 31 31	367 109 94	02.10.17 02.10.17	1 1 1	0 0 0	0 0 0	5 11 0	IBC-Madan IBC-Madan	Road/Trek from Malamai Road/Trek from Malamai
2	WAR	4.Yagomi D 2 1.Bwana 2.Tapen	335 1,939 603 313	Tapen HC Tapen HC Tapen HC Tapen HC	1,666 753 215	130 31	367 109	02.10.17	1 1	0	0	5 11 0 2	IBC-Madan	Road/Trek from Malamai

LLG	WARD	VILLAGE	Estimated 2017 Data Based On 2014 Data	Health Centre	Population Surveyed	House Holds Surveyed	Nets Issued	Date Of Distribution	Digicel	Bmobile	Citifon	Houses With Radios	Radio Networks	Comment
3	WAR	-	1,073		1,269	220	609		3	0	0	9		
		1.Gabutamon	536	Saidor HC	438 489	68	214	01.10.17	1	0	0		IBC-Madan	Road/Trek from Malalamai (3 hrs)
		2.Maom 3.Yaut	251 286	Saidor HC Saidor HC	489 342	83 69	233 162	01.10.17 01.10.17	1	0	0		IBC-Madan IBC-Madan	Road/Trek from Malalamai (3 hrs) Road/Trek from Malalamai (3 hrs)
4	WAR		987	Guidor Tio	1,000	174	484	01.10.17	6	0	0	7	DO Madan	
		1.Kupungkapang	191	Saidor HC	152	27	77	27,09,17	1	0	0	0	IBC-Madan	Road/3 Hrs Trek from Talmiro
		2.Kepoiak	105	Saidor HC	89	15	42	27,09,17	1	0	0		IBC-Madan	Road/3 Hrs Trek from Talmiro
		3.Pisangana	291	Saidor HC	238	44	114	27,09,17	1	0	0		IBC-Madan	Road/3 Hrs Trek from Talmiro
		4.Talmiro 5.Watang	185 183	Saidor HC Saidor HC	181 205	33 36	86 99	27,09,17 27,09,17	1	0	0	-	IBC-Madan IBC-Madan	Road Road/3 Hrs Trek from Talmiro
		6.Gagnep	33	Saidor HC	135	19	66	27,09,17	1	0	0		IBC-Madan	Road/3 Hrs Trek from Talmiro
5	WAR		1,733		1,759	350	887		4	0	0	93		
		1.Baru	352	Saidor HC	366	95	190	28,09.17	1	0	0		IBC-Madan	Road
		2.Sel	811 529	Saidor HC Saidor HC	683 626	139 100	345 307	28,09.17	1	0	0	-	IBC-Madan IBC-Madan	Road
		3.Seure 4.Paruwi Community School	<u>529</u> 40	Saidor HC Saidor HC	84	100	45	28,09.17 28,09.17	1	0	0		IBC-Madan	Road
6	WAR		1,293	Galaci Ho	1,483	259	697	20,00111	5	0	0	9	De madam	
		1.Bagen	354	Saidor HC	437	79	212	30.09.17	1	0	0	0	IBC-Madan	Road/2 Hr Trek
		2.Delbangat	158	Saidor HC	207	33	97	30.09.17	1	0	0		IBC-Madan	Road/2 Hr Trek
		3.Faigurup	227	Saidor HC	218	38	111	29.09.17	1	0	0	-	IBC-Madan	Road/2 Hr Trek
		4.Mamgak 5.Subura	320 234	Saidor HC Saidor HC	353 268	60 49	147 130	29.09.17 30.09.17	1	0	0	-	IBC-Madan IBC-Madan	Road/2 Hr Trek Road/2 Hr Trek
7	WAR		1,993	20.001110	2,049	49	1,062	20.00.17	6	0	0	0	_ 5 Madan	read in the
		1.Kasu	302	Saidor HC	305	56	154	29.09.17	1	0	0	0	IBC-Madan	Road/2 Hr Trek
		2.Mur	868	Saidor HC	794	200	426	29.09.17	1	0	0	-	IBC-Madan	Road
	<u> </u>	3.Somek	<u>353</u> 258	Saidor HC Saidor HC	407 271	86 50	212 142	03.10.17 29.09.17	1	0	0		IBC-Madan IBC-Madan	Road/2 Hr Trek Road/2 Hr Trek
		4.Gila 5.Yasel	258	Saidor HC Saidor HC	271 157	50 38	142 68	29.09.17	1	0	0		IBC-Madan IBC-Madan	Road/2 Hr Trek Road/2 Hr Trek
		6.Nom Plantation	77	Saidor HC	115	27	60	29.09.17	1	0	0		IBC-Madan	Road
8	WAR		1,219		1,396	276	688		9	0	0	0		
		1.Bandit	181	Saidor HC	204	38	102	29.09.17	1	0	0		IBC-Madan	Road/2 Hr Trek from Umboldi
		2.Bulgebi	46	Saidor HC	62	17	31	30.09.17	1	0	0		IBC-Madan	Road/2 Hr Trek from Umboldi
		3.Daban 4.Kupdui	<u>167</u> 71	Saidor HC Saidor HC	151 78	29 20	71 39	30.09.17 29.09.17	1	0	0		IBC-Madan IBC-Madan	Road/2 Hr Trek from Umboldi Road
		5.Monara	63	Saidor HC	157	31	75	30.09.17	1	0	0	-	IBC-Madan	Road/2 Hr Trek from Umboldi
		6.Mulumiang	501	Saidor HC	332	60	169	29.09.17	1	0	0		IBC-Madan	Road/2 Hr Trek from Umboldi
		7.Umboldi	125	Saidor HC	234	45	111	29.09.17	1	0	0	-	IBC-Madan	Road
		8.Aset	66	Saidor HC	59	12	32	30.09.17	1	0	0		IBC-Madan	Road/2 Hr Trek from Umboldi
a	WAR	9. Guyarak	NEW 1.085	Saidor HC	119 1,352	24 262	58 650	30.09.17	1 6	0	0	0 8	IBC-Madan	Road/2 Hr Trek from Umboldi
0		1.Franger	196	Saidor HC	242	55	116	03.10.17	1	0	0	-	IBC-Madan	Road
		2.Kakimar	306	Saidor HC	442	73	203	03.10.17	1	0	0	0	IBC-Madan	Road
		3.Napma	53	Saidor HC	93	18	44	03.10.17	1	0	0		IBC-Madan	Road
		4.Wilwilan 5.Suang	230 136	Saidor HC Saidor HC	262 116	56 29	132 57	03.10.17 03.10.17	1	0	0		IBC-Madan IBC-Madan	Road Road
		6.Kalaleng	130	Saidor HC Saidor HC	197	31	98	03.10.17	1	0	0		IBC-Madan	Road
10	WAR		1,746		1,419	263	700		3	0	0	6		
		1.Sawoi	535	Saidor HC	403	83	198	01.10.17	1	0	0		IBC-Madan	Road
		2.Saidor Plntn	726	Saidor HC	713	126	354	01.10.17	1	0	0		IBC-Madan	Road
11	WAR	3.Lagap Plntn	486 1,713	Saidor HC	303 1,612	54 329	148 808	01.10.17	1 7	0	0	3 12	IBC-Madan	Road
		1.Wab	236	Saidor HC	241	45	118	02.10.17	1	0	0		IBC-Madan	Road
		2.Yaimas	424	Saidor HC	356	77	187	02.10.17	1	0	0		IBC-Madan	Road
		3.Gik (Lafun)	316	Saidor HC	137	26	70	02.10.17	1	0	0		IBC-Madan	Road
	<u> </u>	4.Yawap 1	167	Saidor HC Saidor HC	146 226	31 50	72 109	02.10.17	1	0	0		IBC-Madan IBC-Madan	Road/2hrs Trek Road/2hrs Trek
		5.Yaunyai 6.Tawap 2	216 148	Saidor HC Saidor HC	226	50	129	02.10.17	1	0	0		IBC-Madan	Road/2nrs Trek
		7.Bumbi Plntn	205	Saidor HC	252	50	123	02.10.17	1	0	0		IBC-Madan	Road
12	WAR	D 12	1,144		997	192	484		7	0	0	0		
		1.Amun	231	Biliau HC	233	45	112	11.10.17	1	0	0	0		2 Hr Trek From Wab
		2.Busarka	125	Saidor HC Saidor HC	93 144	25 24	50 69	03.10.17 03.10.17	1	0	0		IBC-Madan IBC-Madan	2 Hr Trek From Gik/Lafun 2 Hr Trek From Gik/Lafun
		3.Sisagel 4.Sor	<u>170</u> 142	Biliau HC	144	24	58	03.10.17	1	0	0	0	IBC-Madan	2 Hr Trek From Gik/Latun 2 Hr Trek From Wab
	<u> </u>	5.Waibol	239	Biliau HC	121	42	95	11.10.17	1	0	0	0		2 Hr Trek From Wab
		6.Bada	120	Biliau HC	97	16	47	11.10.17	1	0	0	0		2 Hr Trek From Wab
		7.Paramusing	117	Biliau HC	111	18	53	09.10.17	1	0	0	0		2 Hr Trek From Wab
			2674		2,862 436	538 95	1,347 210	00 10 17	9 1	0	0	0		Poot
13	WAR		2,671	Billion LIC		90		09.10.17	1		0	0		Boat Boat
13	WAR	1.Biliau	294	Biliau HC Biliau HC		89	276	061017						
13	WAR			Biliau HC Biliau HC Biliau HC	576 536	89 97	276 258	06.10.17 06.10.17	1	0	0	0		Boat
13	WAR	1.Biliau 2.Galek 3.suit 4.Yamai	294 553 486 349	Biliau HC	576 536 307	97 74	258 146							
13	WAR	1.Biliau 2.Galek 3.suit 4.Yamai 5.Tetarai	294 553 486 349 296	Biliau HC Biliau HC Biliau HC Biliau HC	576 536 307 342	97 74 73	258 146 154	06.10.17 06.10.17 06.10.17	1 1 1	0 0 0	0 0 0	0 0 0		Boat Boat Boat
13	WAR	1.Biliau 2.Galek 3.suit 4.Yamai 5.Tetarai 6.Malangai	294 553 486 349 296 389	Biliau HC Biliau HC Biliau HC Biliau HC Biliau HC	576 536 307 342 400	97 74 73 64	258 146 154 190	06.10.17 06.10.17 06.10.17 04.10.17	1 1 1 1	0 0 0 0	0 0 0	0 0 0 0		Boat Boat Boat Boat
13	WAR	1.Biliau 2.Galek 3.suit 4.Yamai 5.Tetarai 6.Malangai 7.Biliau Prim.Sch	294 553 486 349 296 389 304	Biliau HC Biliau HC Biliau HC Biliau HC Biliau HC Biliau HC	576 536 307 342 400 75	97 74 73 64 13	258 146 154 190 31	06.10.17 06.10.17 06.10.17 04.10.17 11.10.17	1 1 1 1 1	0 0 0 0 0	0 0 0 0	0 0 0 0 0		Boat Boat Boat Boat Boat
13	WAR	1.Biliau 2.Galek 3.suit 4.Yamai 5.Tetarai 6.Malangai	294 553 486 349 296 389	Biliau HC Biliau HC Biliau HC Biliau HC Biliau HC	576 536 307 342 400	97 74 73 64	258 146 154 190	06.10.17 06.10.17 06.10.17 04.10.17	1 1 1 1	0 0 0 0	0 0 0	0 0 0 0		Boat Boat Boat Boat
	WAR	1.Biliau 2.Galek 3.suit 4.Yamai 5.Tetarai 6.Malangai 7.Biliau Prim.Sch 8. Goriong 9. New camp D 14	294 553 486 349 296 389 304 NEW NEW 1,143	Biliau HC Biliau HC Biliau HC Biliau HC Biliau HC Biliau HC Biliau HC	576 536 307 342 400 75 61 129 1,016	97 74 73 64 13 12 21 197	258 146 154 190 31 27 55 497	06.10.17 06.10.17 06.10.17 04.10.17 11.10.17 10.10.17 06.10.17	1 1 1 1 1 1	0 0 0 0 0 0	0 0 0 0 0	0 0 0 0 0 0		Boat Boat Boat Boat Boat Boat Boat
		1.Biliau 2.Galek 3.suit 4.Yamai 5.Tetarai 6.Malangai 7.Biliau Prim.Sch 8. Goriong 9. New camp	294 553 486 349 296 389 304 NEW NEW	Biliau HC Biliau HC Biliau HC Biliau HC Biliau HC Biliau HC Biliau HC	576 536 307 342 400 75 61 129	97 74 73 64 13 12 21	258 146 154 190 31 27 55	06.10.17 06.10.17 06.10.17 04.10.17 11.10.17 10.10.17	1 1 1 1 1 1 1 1	0 0 0 0 0 0 0	0 0 0 0 0 0	0 0 0 0 0 0 0		Boat Boat Boat Boat Boat Boat Boat

LLG	WARD	VILLAGE	Estimated 2017 Data Based On 2014 Data	Health Centre	Population Surveyed	House Holds Surveyed	Nets Issued	Date Of Distribution	Digicel	Bmobile	Citifon	Houses With Radios	Radio Networks	Comment
		4.Langani	177	Biliau HC	135	31	65	14.10.17	1	0	0	0		Boat/2 Hr Trek
		5.Sabilonge	126	Biliau HC	75	14	36	14.10.17	1	0	0	0		Boat/2 Hr Trek
		6.Yugayuga	125	Biliau HC	112	25	50	13.10.17	1	0	0	0		Boat/2 Hr Trek
15	WAR	7.Dimeng	248	Biliau HC	135 1.292	25	77 620	06.10.17	1 6	0	0	0		Boat/2 Hr Trek
	WAR	1.Aiyawang	1,412 480	Biliau HC	458	206 74	220	05.10.17	6 1	0	0	0		Boat/2 Hr Trek
		2.Gabumi	243	Biliau HC Biliau HC	237	41	114	05.10.17	1	0	0	0		Boat/2 Hr Trek
		3.Suri	129	Biliau HC	113	19	54	05.10.17	1	0	0	0		Boat/2 Hr Trek
		4.Yori	156	Biliau HC	286	44	137	04.10.17	1	0	0	0		Boat/2 Hr Trek
		5.Titirapok	247	Biliau HC	137	17	66	04.10.17	1	0	0	0		Boat/2 Hr Trek
_		6.Sereng	157	Biliau HC	61	11	29	04.10.17	1	0	0	0		Boat/2 Hr Trek
16	WAR	D 16	748		729	124	350		3	0	0	0		
		1.Bagalawa	297	Biliau HC	306	50	147	10.10.17	1	0	0	0		4 Hr Trek
47		2.Birong	338	Biliau HC	331	55	159	10.10.17	1	0	0	0		4 Hr Trek
		3.Rongup	113	Biliau HC	92	19	44	11.10.17	1	0	0	0		4 Hr Trek
17	WAR		1,524		1,568	331	714		4	0	0	0		
		1.Lamtub	385	Biliau HC	394	80	186	07.10.17	1	0	0	0		Boat
		2.Singor 3.Warai	<u>341</u> 531	Biliau HC Biliau HC	371 533	84 117	169 237	07.10.17	1	0	0	0		Boat Boat
		4.Lamtub Com. Sch	268	Biliau HC Biliau HC	270	50	122	08.10.17	1	0	0	0		Boat
12	WAR		1,407		1,531	254	660	00.10.17	5	0	0	0		Duai
10		1.Asang	237	Biliau HC	235	41	103	06.10.17	1	0	0	0		Boat/4 Hr Trek
	1	2.Damoing	284	Biliau HC	193	36	87	06.10.17	1	0	0	0		Boat/4 Hr Trek
		3.Maibang	407	Biliau HC	409	66	171	05.10.17	1	0	0	0		Boat/4 Hr Trek
		4.Reite	380	Biliau HC	515	81	225	06.10.17	1	0	0	0		Boat/4 Hr Trek
		5.Seriang	99	Biliau HC	179	30	74	06.10.17	1	0	0	0		Boat/4 Hr Trek
19	WAR		1,085		1,107	212	532		4	0	0	0		
		1.Mauwerere	514	Biliau HC	411	79	198	11.10.17	1	0	0	0		4 Hr Trek
		2.Muniano	288	Biliau HC	340	64	163	06.10.17	1	0	0	0		4 Hr Trek
		3.Yokea 1	126	Biliau HC	110	24	53	11.10.17	1	0	0	0		4 Hr Trek
20	WAR	4.Yokea 2	157 1,375	Biliau HC	246 990	45 161	118 477	09.10.17	1 3	0	0	0		4 Hr Trek
	WAN	1.Kumburungu	616	Biliau HC	458	68	220	08.10.17	1	0	0	0		4 Hr Trek
		2.Sari	204	Biliau HC	111	20	53	09.10.17	1	0	0	0		4 Hr Trek
		3.Yorki	555	Biliau HC	421	73	204	09.10.17	1	0	0	0		4 Hr Trek
	WAR		845		810	147	351		4	0	0	0		
		1.Koiako	267	Biliau HC	154	26	65	07.10.17	1	0	0	0		4 Hr Trek
		2.Koking	147	Biliau HC	207	39	95	07.10.17	1	0	0	0		4 Hr Trek
		3.Masi	199	Biliau HC	199	37	85	07.10.17	1	0	0	0		4 Hr Trek
		4.Sorang	232	Biliau HC	250	45	106	07.10.17	1	0	0	0		4 Hr Trek
22	WAR		797		749	129	359		4	0	0	0		
		1.Kiambowe	183	Biliau HC	138	17	66	10.10.17	1	0	0	0		4 Hr Trek
		2.Ramba	147	Biliau HC	165	28	79	09.10.17	1	0	0	0		4 Hr Trek
		3.Rusuang 4.Seremore	<u>329</u> 139	Biliau HC Biliau HC	325 121	67 17	156 58	06.10.17 09.10.17	1	0	0	0		4 Hr Trek 4 Hr Trek
23	WAR		695	Dillau I IC	862	145	413	09.10.17	2	0	0	0		4111 116K
20	WAN	1.Guhungo	298	Biliau HC	302	50	145	08.10.17	1	0	0	0		4 Hr Trek
		2.Matoko	397	Biliau HC	560	95	268	08.10.17	1	0	0	0		4 Hr Trek
24	WAR		1,261		1,243	203	553		4	0	0	0		
		1.Basor	652	Biliau HC	624	96	280	05.10.17	1	0	0	0		Boat/4 Hr Trek
		2.Baubo	149	Biliau HC	128	17	54	14.10.17	1	0	0	0		Boat/4 Hr Trek
		3.Bidua	122	Biliau HC	104	25	50	11.10.17	1	0	0	0		Boat/4 Hr Trek
		4.Gogu	338	Biliau HC	387	65	169	11.10.17	1	0	0	0		Boat/4 Hr Trek
25	WAR		649		950	144	392		4	0	0	0		
27		1.Guti	83	Biliau HC	165	25	68	14.10.17	1	0	0	0		4 Hr Trek
	<u> </u>	2.Kurei 3.Kurubau	<u>127</u> 179	Biliau HC Biliau HC	230 193	34 35	100 78	10.10.17 09.10.17	1	0	0	0		4 Hr Trek 4 Hr Trek
	<u> </u>	4.Sorakiri	260	Biliau HC Biliau HC	362	35 50	78 146	14.10.17	1	0	0	0		4 Hr Trek 4 Hr Trek
	WAR		1,104	Dillau HO	984	165	472	14.10.17	2	0	0	0		THE HOR
		1.Funiyende	552	Biliau HC	538	100	258	09.10.17	1	0	0	0		4 Hr Trek
		2.kongo	552	Biliau HC	446	65	214	10.10.17	1	0	0	0		4 Hr Trek
	WAR		2,472		2,477	419	1,070		5	0	0	0		
		1.Dein	238	Biliau HC	353	61	162	05.10.17	1	0	0	0		Boat
		2.Sinange	379	Biliau HC	425	59	177	05.10.17	1	0	0	0		3 Hr Trek
		3.Wado	356	Biliau HC	362	67	155	08.10.17	1	0	0	0		3 Hr Trek
		4.Baded	1,068	Biliau HC	944	158	405	08.10.17	1	0	0	0		Boat
		5.Deging	432	Biliau HC	393	74	171	05.10.17	1	0	0	0		Boat
	WAR	1.Simindidi	181 160	Ganglau HC2	333 333	37 37	147 147	03.10.17	2 1	0	0	0		2days trek from Basamuk
		2.Yongedam	20	Ganglau HC2 Ganglau HC2	333 0	37	147 0	03.10.17	1	0	0	0		2days trek from Basamuk 2days trek from Basamuk
29	WAR		762	Sangiaa 1102	797	95	321	33.10.17	2	0	0	0		Ladyo for non Dabaniur
20		1.Bagonda	151	Ganglau HC2	141	18	52	03.10.17	0	0	0	0		2days trek from Basamuk
	1	2.Kubigam	232	Ganglau HC2	227	27	92	03.10.17	0	0	0	0		2days trek from Basamuk
	L	3.Sakorora	99	Ganglau HC2	172	19	70	03.10.17	0	0	0	0		2days trek from Basamuk
		4.Wangeto	208	Ganglau HC2	173	23	70	03.10.17	0	0	0	0		2days trek from Dein.
	[5.Murondogo	25	Ganglau HC2	20	2	9	03.10.17	1	0	0	0		2days Trek from Basamuk: Covered
		Ŭ		÷										under Gusa
00	WAR	6.Gusa	47	Ganglau HC2	64	6	28 1,049	03.10.17	1 8	0	0	0		Trek from Basamuk
30	WAR		2,017		2,281	360						24		RAM Base set here. Formerly a Sub-
		1.Ganglau	698	Ganglau HC2	874	124	388	03.10.17	1	0	0	4	BC MADAN	RAM Base set here. Formerly a Su Health Center

			Estimated 2017											
			Data		Population	House	Nets	Date Of				Houses	Radio	_
LLG	WARD	VILLAGE	Based On	Health Centre	Surveyed	Holds	Issued	Distribution	Digicel	Bmobile	Citifon	With	Networks	Comment
			2014			Surveyed						Radios		
			Data											
		2.Kubup	136	Ganglau HC2	182	29	87	02.10.17	1	0	0		BC MADAN	15minutes drive from Ganglau HC
		3.Kulilau	196	Ganglau HC2	175	31	85	02.10.17	1	0	0		BC MADAN	20minutes drive from Ganglau HC
		4.Mindere	490	Ganglau HC2	500	92	238	02.10.17	1	0	0	0	BC MADAN	10minutes drive from Ganglau HC
		5.Segi	178	Ganglau HC2	151	25	72	02.10.17	1	0	0	10	BC MADAN	10minutes drive from Ganglau HC
		6.Dumon	27	Ganglau HC2	88	13	42	02.10.17	1	0	0	0	BC MADAN	20minutes drive from Ganglau HC
		7.Gawar Prim.Sch.	142	Ganglau HC2	57	11	28	02.10.17	1	0	0	0	BC MADAN	25minutes drive from Gangau HC
		8.Basamuk Hplaza Camp	149	Ganglau HC2	254	35	109	04.10.17	1	0	0		BC MADAN	10minutes drive from Ganglau HC
31	WARI		1,225		1,455	234	652		3	0	0	0		
		1.Orinma	468	Ganglau HC2	439	79	207	28.09.17	1	0	0	0	BC MADAN	2days trek from Orbics Const
		2.lbe	352	Ganglau HC2	278	55	124	28.09.17	1	0	0	0	BC MADAN	2days trek from Orbics Const
		3.Obics Cost Stnt	405	Ganglau HC2	738	100	321	03.10.17	1	0	0	0	BC MADAN	15minutes drive from Ganglau HC
32	WARI		1,160		1,718	263	794		3	0	0	89		
		1.Mebu	303	Ganglau HC2	306	50	154	27.09.17	1	0	0		BC MADAN	2days trek from Buff
		2.Sitaba	350	Ganglau HC2	393	59	178	27.09.17	1	0	0	22	BC MADAN	2days trek from Buff
		3.Tugiyag	507	Ganglau HC2	1,019	154	462	03.10.17	1	0	0	48	BC MADAN	7minutes drive from Ganglau HC
33	WARI		1,643		869	99	394		5	0	0	19		
<u> </u>		1.Batoto	196	Ganglau HC2	0	0	0	03.10.17	1	0	0	0		2 days trek from Raikos High School
		2.Guhu	315	Ganglau HC2	210	30	89	05.10.17	1	0	0	13	BC MADAN	2 days trek from Raikos High School
		3.Karakara	307	Ganglau HC2	0	0	0	05.10.17	1	0	0	-	BC MADAN	2 days trek from Raikos High School
		4.Ongo	190	Ganglau HC2	157	20	62	03.10.17	1	0	0		BC MADAN	2 days trek from Raikos High School
~ ·		5.Mingming	635	Ganglau HC2	502	49	243	02.10.17	1	0	0	0	BC MADAN	45 minutes drive from Ganglau HC
34	WARI		1,303		1,354	248	670		0	0	0	0		
		1.Bara	680	Long Island HC		118	325	23.09.17	0	0	0	0		Boat
05		2.Matafuna	624	Long Island HC		130	345	24.09.17	0	0	0	0		Boat
35	WARI		1,052		1,252	249	604		0	0	0	0		
		1.Bok	316	•		100	232	22.09.17	0	0	0	0		Boat
		2.Kaut	736	Long Island HC		149	372	21.09.17	0	0	0	0		Boat
36	WARI		1,150		1,112	219	534	o. oo . 	0	0	0	0		
		1.Malala	515	Long Island HC		89	240	21.09.17	0	0	0	0		Boat
07	WARI	2.Point Kiau	635	Long Island HC		130	294	22.09.17	0	0	0	0		Boat
31		-	900	Tantas 110	857	156	409	07 40 47		0	0	0		Test
		1.Kwembun	483	Teptep HC	342	52	163	27.10.17	1	0	0	0		Trek
		2.Wandabong	304	Teptep HC	135	33	65	27.10.17	-	0	0	0		Trek
		3.Windiluk	112 NEW	Teptep HC	210	43	101	27.10.17	0	0	0	0		Trek
20		4.Dakanon		Teptep HC	170	28 244	80 653	27.10.17	4	0	0	0		Irek
38	WARI		1,031	Tantas 110	1,357			00 40 47		0	-	-		Task
		1.Wasikokop 2.Taing	455 575	Teptep HC	380 515	65 114	182 249	28.10.17	1	0	0	0		Trek
			NEW	Teptep HC Teptep HC	374	50	180	28.10.17 28.10.17	1	0	0	0		Trek
		3.Nian 4.Duwi	NEW		88	15	42	28.10.17	1	0	0	0		Trek
20	WARI	-	1,580	Teptep HC	1,468	239	42 761	28.10.17	5	0	0	86		TTEK
39		1.Bambu	633	Gwarawon AP	545	89	282	25-28.10.17	1	0	0	58	FM, AM	2 days trekking
				Gwarawon AP			172			0	0			
		2.Yauangoba 3.Taip	242		344 301	59 45	166	22-24.10.17 25-28.10.17	1	0	0	5 0	FM, AM FM, AM	2 days trekking 2 days trekking
		4.lyengowo	110		110	45	55	25-28.10.17	1	0	0	8	FM, AM	2 days trekking 2 days trekking
		5.Meweng	204	Gwarawon AP	168	32	86	25-28.10.17	1	0	0	15	FM, AM	2 days trekking
40	WARI		1,159	Gwalawoll AF	1,145	184	567	25-20.10.17	4	0	0	53	1 101, 74101	2 days trenking
40		1.Gumbaiong		Gwarawon AP	571	88	279	25-28.10.17	1	0	0	23	FM, AM	1 Day Trek
		2.Tepmawon	222	Gwarawon AP		41	130	25-26.10.17	1	0	0	0	FM, AM	1hour 30 mins trek
		3.Mambak		Gwarawon AP		22	67	23-26.10.17	1	0	0	8	FM, AM	1day 6hours trek
		4.Sawan	250	Gwarawon AP		33	91	23-26.10.17		0	0	22	FM, AM	1 hour trek
41	WARI		2,447	2 maramon Al	2,266	404	1,219	_0 _0.10.17	8	0	0	51	, /	
		1.Gwarawon	1,145	Gwarawon AP		183	609	20-25.10.17	1	0	0	18	FM, AM	30 mins trek
		2.Kandambo	1,143	Gwarawon AP	83	105	43	23-24.10.17	1	0	0	0	FM, AM	30 mins trek
				Gwarawon AP	136	31	69	28-29.10.17	1	0	0	1	FM, AM	40 mins trek
		3.Kasam	157					23-25.10.17	1	0	0	1	FM, AM	1 day 6 hours trek
		3.Kasam 4.Qombubu	157 248		111	18	5/				-			
		4.Qombubu	248	Gwarawon AP	111 132	18 26	57 79		1		0	0		
		4.Qombubu 5.Miok	248 197	Gwarawon AP Gwarawon AP	132	26	79	23-25.10.17	1	0	0	0	FM, AM	30 mins trek
		4.Qombubu 5.Miok 6.Pivin	248 197 259	Gwarawon AP Gwarawon AP Gwarawon AP	132 300	26 50	79 152	23-25.10.17 23-24.10.17	1	0	0	4	FM, AM FM, AM	30 mins trek 1 day 6 hours trek
		4.Qombubu 5.Miok 6.Pivin 7.Yopbo	248 197	Gwarawon AP Gwarawon AP Gwarawon AP Gwarawon AP	132 300 263	26 50 50	79 152 132	23-25.10.17 23-24.10.17 24-27.10.17	1 1	0 0 0	0	4 27	FM, AM FM, AM FM, AM	30 mins trek 1 day 6 hours trek 6 hours trek
42		4.Qombubu 5.Miok 6.Pivin 7.Yopbo 8. Daik	248 197 259 250	Gwarawon AP Gwarawon AP Gwarawon AP	132 300 263 145	26 50 50 29	79 152 132 78	23-25.10.17 23-24.10.17	1 1 1	0 0 0 0	0 0 0	4 27 0	FM, AM FM, AM	30 mins trek 1 day 6 hours trek
42	WARI	4.Qombubu 5.Miok 6.Pivin 7.Yopbo 8. Daik D 42	248 197 259 250 1,273	Gwarawon AP Gwarawon AP Gwarawon AP Gwarawon AP Gwarawon AP	132 300 263 145 1,273	26 50 50 29 188	79 152 132 78 624	23-25.10.17 23-24.10.17 24-27.10.17 24-25.10.17	1 1 1 4	0 0 0 0 0	0 0 0 0	4 27 0 21	FM, AM FM, AM FM, AM FM, AM	30 mins trek 1 day 6 hours trek 6 hours trek 1 day trek
42	WARI	4.Qombubu 5.Miok 6.Pivin 7.Yopbo 8. Daik D 42 1.Mambit	248 197 259 250 1,273 303	Gwarawon AP Gwarawon AP Gwarawon AP Gwarawon AP Gwarawon AP Gwarawon AP	132 300 263 145 1,273 290	26 50 50 29 188 42	79 152 132 78 624 138	23-25.10.17 23-24.10.17 24-27.10.17 24-25.10.17 24-27.10.17	1 1 1 4 1	0 0 0 0 0 0	0 0 0 0	4 27 0 21 5	FM, AM FM, AM FM, AM FM, AM FM, AM	30 mins trek 1 day 6 hours trek 6 hours trek 1 day trek 2 days trekking
42	WARI	4.Qombubu 5.Miok 6.Pivin 7.Yopbo 8. Daik D 42	248 197 259 250 1,273	Gwarawon AP Gwarawon AP Gwarawon AP Gwarawon AP Gwarawon AP Gwarawon AP	132 300 263 145 1,273 290 515	26 50 50 29 188	79 152 132 78 624	23-25.10.17 23-24.10.17 24-27.10.17 24-25.10.17	1 1 1 4 1 1	0 0 0 0 0	0 0 0 0	4 27 0 21	FM, AM FM, AM FM, AM FM, AM	30 mins trek 1 day 6 hours trek 6 hours trek 1 day trek