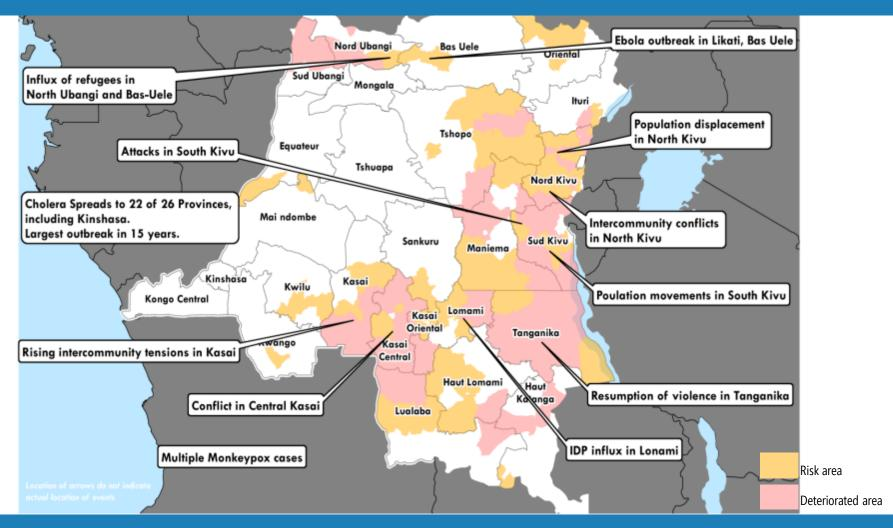






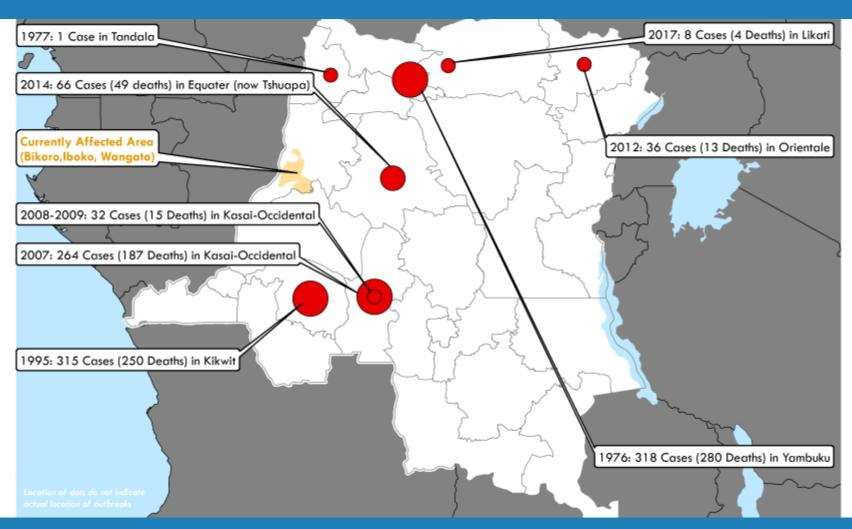
Humanitarian Context







Past Ebola Virus Outbreaks Since 1976





to not imply the expression of any state of any country, territory, city or ted and dashed lines on maps source: World Health Organization.

Epidemiology Update

As of 21 May 2018

58 cases including 27 deaths

- 28 confirmed
- 9 suspected
- 21 probable

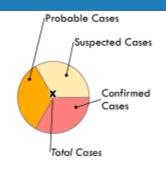
628 contacts listed







Ebola Cases by Health Zone in Equateur Province



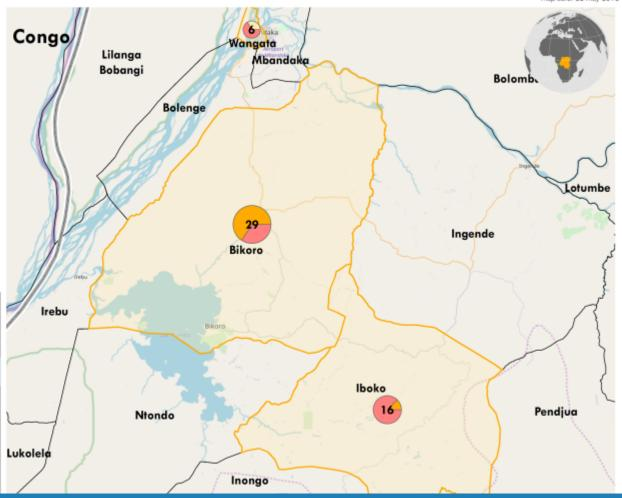
---- National boundary

Affected Health Zones

Health Zones

Boundaries and Locations Subject to Confirmation







DISCLAIMER: The boundaries and names shown and the designations used on this map do not imply the expression of any opinion whatsoever on the part of the World Health Organization concerning the legal status of any country, territory, city or area or of its authorities, or concerning the delimitation of its frontiers or boundaries. Dotted and dashed lines on maps represent approximate border lines for which there may not yet be full agreement. Data source: World Health Organization. Map production: WHO Health Emergencies Programme



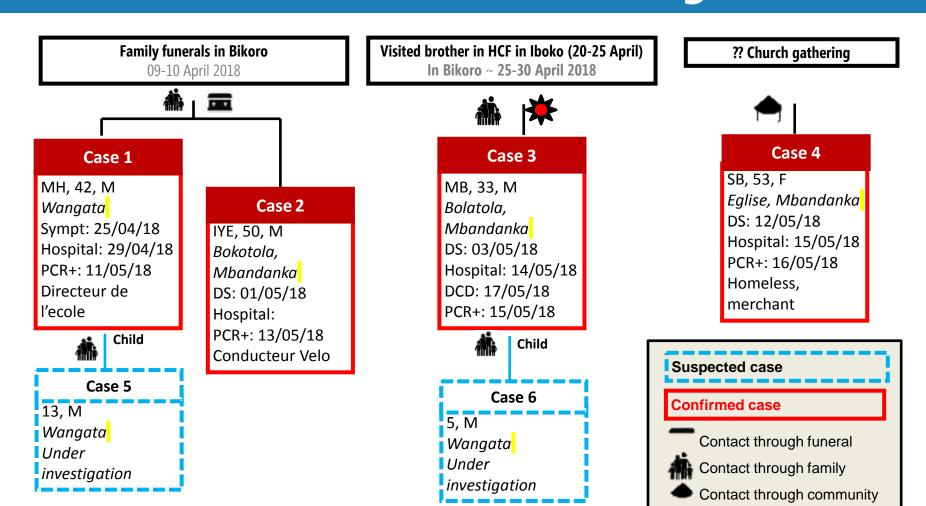
Pillars of Ebola Response







Chain of Transmission in Wangata







Vaccination Transport and Storage

ArktekTM
storage to
transport the
vaccine at
-60 to -80 C















Ring Vaccination

Who is offered Ebola vaccine in a ring vaccination? Contacts and contacts of contacts








High risk contact: close contact with patient body or body fluids, linen, or clothes

Lab confirmed



HCWs & FLWs in areas at risk of expansion of the outbreak

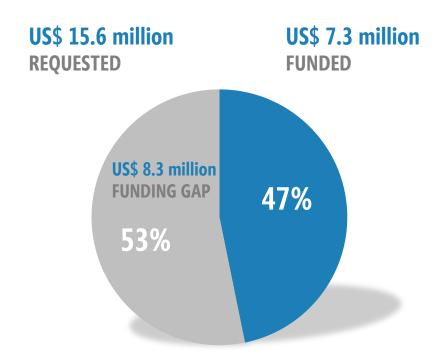


Visited the symptomatic patient





WHO Requirements and Funding



STRATEGIC RESPONSE PLAN: \$25.9 million

OF WHICH WHO NEEDS ARE: \$15.6 million.

Thanks to: CERF, DFID, Gavi, Italy, USAID, and the Wellcome Trust

Further firm pledges: AfDB, Canada, ECHO, Germany, USAID, and the WB

DONOR ALERT ISSUED ON 10 MAY 2018





Response Timeline

